### TRANSPORTATION RALLY POINTS



## HOW TO GET TO AN EVACUATION CENTER

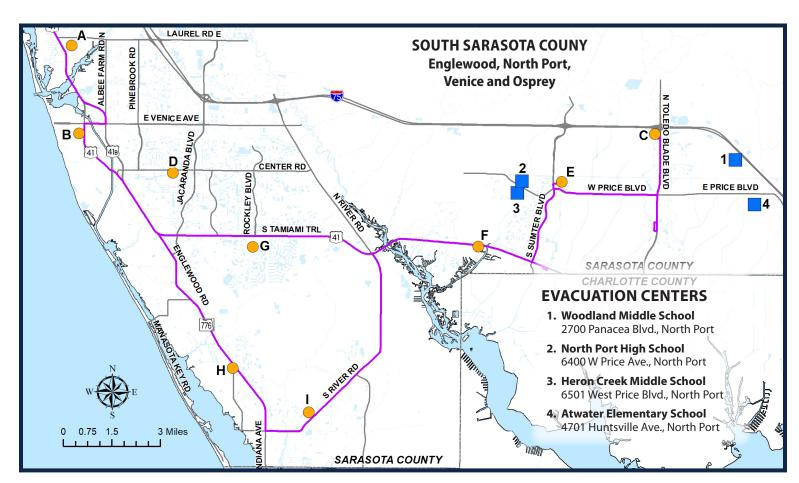


## There are FOUR WAYS to get to an evacuation center:

- 1. Take personal transportation.
- 2. Use Sarasota County Area Transit (SCAT) service: visit scgov.net for schedules.
- 3. Drive to a transportation rally point.
- 4. As a last-resort for those who cannot drive or be transported by family, friends or neighbors, Sarasota County will provide free bus transportation to designated rally points.

## HOW TO REGISTER FOR TRANSPORT TO A RALLY POINT.

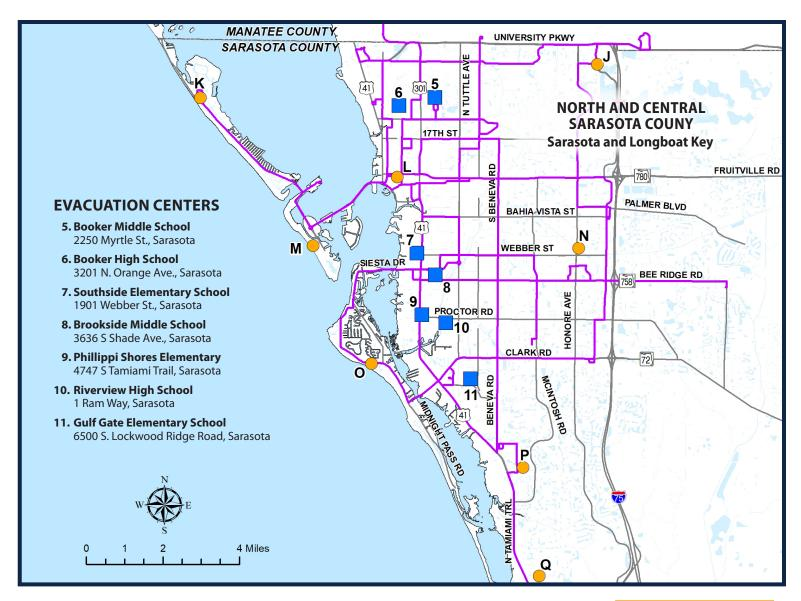
- Visit scgov.net (keywords evacuation centers) NOW to complete the online registration form. **All county libraries are available to help with online registration** for those without a computer.
- Residents who register will receive an automated telephone message with information about the location of rally points and when they will be picked up.
- Registration will stop 60 hours before landfall.



#### **RALLY POINTS**

- **A. Laurel Park** 509 Collins Road, Nokomis
- **B. Venice Community Center** 326 Nokomis Ave. S., Venice
- C. Suncoast Technical College N. Cranberry Blvd., North Port
- **D. Garden Elementary School** 700 Center Road, Venice
- **E. George Mullen Activity Center** 1602 Kramer Way, North Port
- F. North Port Library 13800 Tamiami Trail, North Port
- **G. Taylor Ranch Elementary** 2500 Taylor Ranch Trail, Venice
- **H. Buchan Airport Community Park** 1390 Old Englewood Road, Englewood
- I. Englewood Sports Complex 1300 S. River Road, Englewood

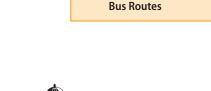
# KEY Transportation Rally Points Evacuation Centers Disaster Transportation Bus Routes



#### **RALLY POINTS**

- J. SCAT UTC Transfer Station Mall at University Town Center 500 North Cattlemen Road, Sarasota
- K. Publix Super Market atShoppes of Bay Isles525 Bay Isles Parkway, Longboat Key
- L. SCAT Downtown Transfer Station 150 N. Lemon Ave., Sarasota
- **M. Lido Public Beach** 400 Benjamin Franklin Drive, Sarasota

- N. Colonial Oaks Park 5300 Colonial Oaks Blvd., Sarasota
- **O. Siesta Public Beach** 948 Beach Road, Sarasota
- P. Potter Park8587 Potter Park Drive, Sarasota
- **Q. Pine View School** 1 Python Path, Osprey



**KEY** 

**Transportation** 

**Evacuation Centers** 

**Disaster Transportation** 

**Rally Points** 

#### **RALLY POINT GUIDELINES**

- Baggage is limited to two carry-on sized bags per person that can be stored under a seat or held in lap.
- Pets must be in a crate or carrier. Bring all pet supplies.
- Passengers cannot specify what shelter they will be transported to.
- ➤ All transportation will cease when landfall is expected within eight hours.

**IMPORTANT:** Rally points may change depending on the severity of a storm.



1660 Ringling Blvd. Sarasota, FL 34236

941-861-5000 www.scgov.net



@scgovEOC and @SRQCountyGov



@SarasotaCountyGovernment and SarasotaCountyEmergencyServices