

City of Venice Comprehensive Plan 2037

The City of Venice has a history of charting its future through collaboration and hard work. Continued success will be achieved not through the leadership of a specific group or individual but through partnerships, both public and private. While recognizing the success of existing partnerships, we acknowledge new partnerships will play an important role in achieving the Visions of our community. **Working together**, we can plan for quality growth, enhance what is uniquely Venice, and promote connections between our neighborhoods.

The plan provides an approach to the City's Vision based on a more realistic analysis of the City's carrying and development capacities and an examination of the neighborhoods.

City of Venice

Mayor and City Council

Nick Pachota, Mayor Jim Boldt, Vice Mayor Kevin Engelke Joan Farrell Rachel Frank Rick Howard Ron Smith

Planning Commission

Barry Snyder, Chair
Bill Willson, Vice-Chair
C. Richard Hale
Jerry Jasper
Kit McKeon
Pam Schierberg
Robert Young

City Manager's Office

Ed Lavelle, City Manager James Clinch, Assistant City Manager

Planning & Zoning Staff

Roger Clark, AICP, Planning & Zoning Director
Amy Nelson, AICP
Nicole Tremblay Benge, AICP
Brittany Smith
Kelsey Shope
Rebecca Paul
Lisa Olson
Jim Yelverton, BCMA #FL5655B
Ilona Krigsman

Table of Contents

Section I – Introduction	
Plan Framework	I-1
Legal Status	I-1
Vested Rights	I-1
Graphics and Images	I-1
Use of Terms: "Shall", "Should", "Will" and "May"	I-2
Plan Interpretation	I-2
Plan Amendments	I-3
Vision, Intent, and Strategies	I-3
Organization of the Plan	I-4
The Elements	I-5
Evaluation and Appraisal Process	I-5
Summary of Changes Made	I-6
Section II – Background	
The City of Venice, Our Community	B-1
Geography	B-3
Demographics	B-4
Employment Summary	B-9
Housing Summary	B-10
Land Use	B-10
Section III – Land Use	
Land Use Element	LU-1
Neighborhoods	LU-1
Future Land Use	LU-4
Planning and Design Principles	LU-13
Historical Resources	LU-14
Airport Land Use Compatibility and Industrial Development	LU-17
Coastal Management	LU-17
Joint Planning Areas	LU-22
Transportation and Mobility Element	TR-1

Multimodal System	TR-1
Service Standards	TR-4
Complete Streets	TR-9
Multimodal System Operations	TR-13
Mobility Development Coordination	TR-14
Airport Operations and Facilities	TR-16
Open Space Functional and Conservation Element	0S-1
Functional Open Space	OS-1
Conservation Open Space	OS-2
Wetlands	OS-3
Native Habitats, Conservation Lands, and Natural Resources	OS-4
Unique Habitats	OS-5
Open Space Corridors	OS-6
Mining Considerations	OS-7
Coastal Management, Conservation, and Protection	OS-7
Coastal High Hazard Area Development	OS-8
Conservation Design and Development Considerations	OS-14
Intergovernmental Coordination	OS-14
Housing Element	HG-1
Alternative Construction	HG-2
Special Needs Housing	HG-2
Attainable Housing	HG-3
Intergovernmental Coordination	HG-5
Infrastructure Element	IN-1
Community Services	IN-1
Utility Services	IN-2
Level of Service	IN-3
Natural Resources Impact	IN-5
Capital Improvements	IN-7
Capital Improvement Coordination	IN-10
JPA/ILSBA - Planning Areas	IN-10
Public School Facilities	PS-1
Coordination and Consistency	PS-1
School Siting Criteria and Infrastructure	PS-2

Funding	PS-3
Sustainability	PS-3
Adequate School Capacity	PS-4
Public School Concurrency	PS-5
Monitoring and Evaluation	PS-9
Private Property Rights Element	PR-1
Section IV – Neighborhoods	
Island	IS-1
Gateway	GW-1
East Venice Avenue	EV-1
Pinebrook	PB-1
Laurel Road	LR-1
Northeast	NE-1
Knights Trail	KT-1
Section V – Appendices	
Acronyms & Definitions	A-1
Intergovernmental Coordination Matrix	A-17
Joint Planning and Interlocal Service Boundary Agreement	A-20
Capital Improvement Schedule	A-85
Sarasota County Schools Five-Year Capital Improvement Plan Excerpt	A-98
List of Tables	
Table I-1: Organization of the Plan	I-4
Table I-2: Comprehensive Plan Review Summary	I-6
Table B-1: Venice Age Group Population and Change 2010-2022	B-5
Table LU-1: Residential Land Use Density and Implementing Zoning Districts	LU-4
Table LU-2: Non-Residential Land Use Intensity and Implementing Zoning Districts	LU-6
Table LU-3: Open Space Land Use Density and Implementing Zoning Districts	LU-7
Table LU-4: Mixed Use Land Use Implementing Zoning Districts	LU-9
Table TR-1: Pedestrian Level of Service Thresholds	TR-5
Table TR-2: Bicycle Level of Service Thresholds	TR-5
Table TR-3: Transit Level of Service Standards	TR-9

Table TR-4: Possible Complete Street Segments by Neighborhood	TR-11
Table HG- 1: Attainable Housing – Maximum Density with Density Bonus	HG-5
Table LU-IS-1: Island Neighborhood Future Land Uses	IS-2
Table LU-IS-2: Citywide Future Land Uses	IS-3
Table LU-IS-3: MUD Residential Density	IS-4
Table LU-IS-4: MUD Non-Residential Intensity	IS-4
Table LU-IS-5: MUC Residential Density	IS-5
Table LU-IS-6: MUC Non-Residential Intensity	IS-5
Table LU-IS-7: MUA Non-Residential Intensity	IS-5
Table LU-IS-8: Development Standards for Areas of Unique Consideration, Village on the Isle	IS-6
Table LU-IS-9: Development Standards for Areas of Unique Consideration, Hospital Campus	IS-7
Table TR-IS-1: Island Neighborhood Complete Street Elements and Roadway Segments	IS-12
Table LU-GW-1: Gateway Neighborhood Future Land Uses	GW-2
Table LU-GW-2: Citywide Future Land Uses	GW-3
Table LU-GW-3: MUS Residential Density	GW-4
Table LU-GW-4: MUS Non-Residential Intensity	GW-4
Table LU-GW-5: MUC Residential Density	GW-5
Table LU-GW-6: MUC Non-Residential Intensity	GW-5
Table TR-GW-1: Gateway Neighborhood Complete Street Elements and Roadway Segments	GW-6
Table LU-EV-1: East Venice Avenue Neighborhood Future Land Uses	EV-2
Table LU-EV-2: Citywide Future Land Uses	EV-3
Table LU-EV-3: MUR Residential Density	EV-4
Table LU-EV-4: MUR Non-Residential Intensity	EV-4
Table TR-EV-1: East Venice Avenue Neighborhood	
Complete Street Elements and Roadway Segments	EV-5
Table LU-PB-1: Pinebrook Neighborhood Future Land Uses	PB-2
Table LU-PB-2: Citywide Future Land Uses	PB-3
Table LU-PB-3: MUR Residential Density	PB-4
Table LU-PB-4: MUR Non-Residential Intensity	PB-4
Table TR-PB-1: Pinebrook Neighborhood Complete Street Elements and Roadway Segments	PB-5
Table LU-LR-1: Laurel Road Neighborhood Future Land Uses	LR-2
Table LU-LR-2: Citywide Future Land Uses	LR-3
Table LU-LR-3: MUC Residential Density	LR-4
Table LU-LR-4: MUC Non-Residential Intensity	LR-4

Table TR-LR-1: Laurel Road Neighborhood Complete Street Elements and Roadway SegmentsLR-5	5
Table LU-NE-1: Northeast Neighborhood Future Land Uses	
Table LU-NE-2: Citywide Future Land Uses	
Table LU-NE-3: MUR Residential Density	4
Table LU-NE-4: MUR Non-Residential Intensity	
Table TR-NE-1: Northeast Neighborhood Complete Street Elements and Roadway Segments NE-4	4
Table LU-KT-1: Knights Trail Neighborhood Future Land UsesKT-2	2
Table LU-KT-2: Citywide Future Land UsesKT-3	3
Table LU-KT-3: MUC Residential DensityKT-4	4
Table LU-KT-4: MUC Non-Residential IntensityKT-4	4
Table LU-KT-5: MUR Residential DensityKT-5	5
Table LU-KT-6: MUR Non-Residential IntensityKT-5	5
Table LU-KT-7: MUT Residential DensityKT-5	5
Table LU-KT-8: MUT Non-Residential IntensityKT-5	5
Table TR-KT-1: Knights Trail Neighborhood Complete Street Elements and Roadway SegmentsKT-6	6
Table A-1: Intergovernmental Coordination Summary	7
List of Figures	
List of Figures Figure B-1: John Nolen Plan of Venice	1
•	
Figure B-1: John Nolen Plan of Venice	3
Figure B-1: John Nolen Plan of Venice	3
Figure B-1: John Nolen Plan of Venice	3 4 5
Figure B-1: John Nolen Plan of Venice	3 4 5 6
Figure B-1: John Nolen Plan of Venice	3 4 5 6 7
Figure B-1: John Nolen Plan of Venice	3 4 5 6 7 8
Figure B-1: John Nolen Plan of Venice	3 4 5 6 7 8
Figure B-1: John Nolen Plan of Venice	3 4 5 6 7 8 9
Figure B-1: John Nolen Plan of Venice	3 4 5 6 7 8 9 0 2
Figure B-1: John Nolen Plan of Venice	3 4 5 6 7 8 9 0 2
Figure B-1: John Nolen Plan of Venice	3 4 5 6 7 8 9 0 2 3 5
Figure B-1: John Nolen Plan of Venice	3 4 5 6 7 8 9 0 2 3 5 5
Figure B-1: John Nolen Plan of Venice	3 4 5 6 7 8 9 0 2 3 5 5 5 5
Figure B-1: John Nolen Plan of Venice	3 4 5 6 7 8 9 0 2 3 5 5 6

Figure LU-8: Future Land Use Compatibility Review Matrix	LU-8
Figure LU-9: Future Land Use Compatibility Review Matrix for MUR	LU-12
Figure LU-10: Historic District	LU-16
Figure LU-11: Coastal High Hazard Area	LU-20
Figure LU-12: Coastal High Hazard Area Identified with Future Land Use	LU-21
Figure TR-1: Functional Classification	TR-3
Figure TR-2: Existing Roadway Level of Service	TR-6
Figure TR-3: Existing Pedestrian Level of Service	TR-7
Figure TR-4: Existing Bicycle Level of Service	TR-8
Figure TR-5: Examples of Complete Street Components	TR-10
Figure TR-6: Possible Complete Streets	TR-12
Figure OS-1: Coastal High Hazard Area	OS-12
Figure OS-2: Coastal High Hazard Area Identified with Future Land Use	OS-13
Figure LU-IS-1: Village on the Isle (VOTI) Campus	IS-8
Figure LU-IS-2: Hospital Campus – Core	IS-9
Figure LU-IS-3: Hospital Campus – Ancillary Facilities	IS-10
Figure LU-IS-4: Hospital Campus – Overall	IS-11
Figure LU-IS-5: Aerial	IS-14
Figure LU-IS-6: Future Land Use Map	IS-15
Figure LU-IS-7: Coastal High Hazard Area	IS-16
Figure LU-IS-8: Coastal High Hazard Area Identified with Future Land Use	IS-17
Figure LU-GW-1: Aerial	GW-8
Figure LU-GW-2: Future Land Use Map	GW-9
Figure LU-GW-3: Coastal High Hazard Area	GW-10
Figure LU-GW-4: Coastal High Hazard Area Identified with Future Land Use	GW-11
Figure LU-EV-1: Aerial	EV-6
Figure LU-EV-2: Future Land Use Map	EV-7
Figure LU-EV-3: Coastal High Hazard Area	EV-8
Figure LU-EV-4: Coastal High Hazard Area Identified with Future Land Use	EV-9
Figure LU-PB-1: Aerial	PB-6
Figure LU-PB-2: Future Land Use Map	PB-7
Figure LU-PB-3: Coastal High Hazard	PB-8
Figure LU-PB-4: Coastal High Hazard Area Identified with Future Land Use	PB-9
Figure TR-LR-1: Complete Streets	LR-5

Figure TR-LR-2: Gateway Signage	LR-6
Figure LU-LR-1: Aerial	LR-7
Figure LU-LR-2: Future Land Use Map	LR-8
Figure LU-LR-3: Coastal High Hazard Area	LR-9
Figure LU-LR-4: Coastal High Hazard Area Identified with Future Land Use	LR-10
Figure LU-NE-1: Aerial	NE-6
Figure LU-NE-2: Future Land Use Map	NE-7
Figure LU-NE-3: Coastal High Hazard Area	NE-8
Figure LU-NE-4: Coastal High Hazard Area Identified with Future Land Use	NE-9
Figure LU-KT-1: Aerial	KT-7
Figure LU-KT-2: Future Land Use Map	KT-8
Figure LU-KT-3: Coastal High Hazard Area	KT-9
Figure LU-KT-4: Coastal High Hazard Area Identified with Future Land Use	KT-10
Figure A-1: JPA/ILSBA Areas Overall	A-21
Figure A-2: JPA/ILSBA Area 1	A-22
Figure A-3: JPA/ILSBA Areas 2a and 2b	A-23
Figure A-4: JPA/ILSBA Area 3	A-24
Figure A-5: JPA/ILSBA Area 4	A-25
Figure A-6: JPA/ILSBA Area 5	A-26
Figure A-7: JPA/ILSBA Area 6	A-27
Figure A-8: JPA/ILSBA Area 7	A-28
Figure A-9: JPA/ILSBA Area 8	A-29

Section I - INTRODUCTION

Plan Framework

At least every seven years, Florida counties and municipalities are required by state law to update their Comprehensive Plan through an evaluation and appraisal process. While performing this evaluation, it was determined that the existing document still served the community well enough to need only updates.

Changes included the addition of floating solar, coastal resilience, removal of references to the 2010 Comprehensive Plan, the detailed processes involved with creating the 2017-2027 Comprehensive Plan, updating data tables and analysis to the new Comprehensive Plan date, simplifying language for the reader where possible, addressing typographical and grammatical errors, and adding an explanation of the required seven-year evaluation and appraisal process. The majority of the information in the Plan remains from the original document.

In addition, symbology, tables, and related items throughout the Plan were adjusted to conform with ADA requirements. This allows the Plan to be available to the public on the City's website again.

The Comprehensive Plan is the City's blueprint for the future. The Plan and its Strategies are crucial when preparing for opportunities such as land use, transportation, housing, and open spaces. People need a safe and secure place to live, a healthy economy that provides jobs and services, ways to get around the City (bike, pedestrian, car, transit), and quality recreational features. It is the responsibility of the City leadership to provide the necessary public services and facilities, develop strategies, and adopt regulations and standards that implement this blueprint. The Comprehensive Plan is an umbrella document that guides other City plans, capital projects, and programs which affect the community. This Plan promotes the City's neighborhoods, vibrancy of its downtown and the capacity of its transportation network.

Comprehensive plans may be perceived as being relatively general in nature; however, they form the legal basis for community development. Comprehensive Plans are complex policy documents that account for the relationships among the various community issues. The City's Comprehensive Plan has been developed in a manner to provide information and analysis on both the Citywide and the Neighborhood levels. Neighborhoods serve as the key components of the City and seven (7) have been identified based on their geography, make-up, and overall common characteristics. Within each Neighborhood, *Vision, Intents and Strategies* are provided which are specific to that Neighborhood. The broad-based Citywide components are provided in Section III.

Legal Status

The legal status of the Comprehensive Plan requires that all Strategies (Policies) will be considered in making legal determinations of consistency with the Comprehensive Plan, pursuant to State Laws and Statutes.

Vested Rights

In accordance with Chapter 163, Section 163.3167, nothing in this Comprehensive Plan shall limit or modify the rights of any person to complete any development that has been authorized by the City. See the Land Development Code for the City's vested rights determination process.

Graphics and Images

The use of graphics, images, photographs, or similar throughout the Venice Comprehensive Plan are for illustrative purposes only and not intended to convey or require a specific element(s).

Use of Terms: "Shall", "Should", "Will" and "May"

The terms "shall", "should", "will", and "may" are included within this Comprehensive Plan and are understood to be used in the following manner:

- Shall: provisions or items that are mandatory
- Will: declares a purpose to accomplish an item in the future
- Should/May: items that are more flexible in nature and are non-mandatory but encouraged

Plan Interpretation

- A. The Planning and Zoning Director (hereinafter referred to as the Director) or his or her designee shall interpret the Comprehensive Plan and its application to public and private land, and to activities permitted thereon. Plan interpretations are to be based on the applicable text, maps, figures, and tables within the adopted Comprehensive Plan along with the Data Inventory and Analysis (DIA) developed to support the Comprehensive Plan.
- B. Use and Status of Support Documentation The DIA is not adopted as part of the Plan but may be used in any review, interpretation, and update of the adopted Comprehensive Plan.
- C. Interpretation of Conflicts Conflicts shall be judged under the following guidelines:
 - 1. In the event of any difference of meaning or implication between the text of the Plan and any caption, illustration, graphic, summary table, or illustrative table, the text shall control
 - 2. In the event of an apparent conflict between the Future Land Use Map and any other map or figure in the adopted Comprehensive Plan, the Future Land Use Map shall control
- D. Interpretation of Undefined Terms Terms not otherwise defined in the Comprehensive Plan, Appendix 1, shall be interpreted first by reference to the relevant provisions of the Community Planning Act Part II, Chapter 163 F.S., or other relevant and appropriate State Statutes if specifically defined therein; second, by reference to terminology adopted by City Ordinance; third, by reference to terminology generally accepted by Federal or State agencies; fourth, by reference to terminology generally accepted by the planning profession; and otherwise according to the latest edition of Webster's New Collegiate Dictionary.
- E. Administrative Interpretations It is the responsibility of the Director to make Comprehensive Plan administrative interpretations. Applications for an administrative interpretation together with the appropriate fee as may be required by resolution of the City Council shall be filed with the Director. Administrative interpretations may be required as a result of one of the following actions:
 - 1. Failure to obtain a Comprehensive Plan consistency finding based on submission of a development order application: In the event a development order application is found inconsistent with the Plan; the application may be forwarded to the Director for an administrative interpretation. The building permit, subdivision, site plan application, or conditional use application shall serve as the application for an administrative interpretation.
 - Request for interpretation of land use designation boundaries: Written requests are required for
 administrative interpretations related to land use designation boundaries. The request shall include a
 legal description of the parcel(s) and depending on the circumstance a current survey may be required.
 The applicant may submit additional materials that he feels support his application and the Director may
 ask for additional information to explain said request.
 - 3. Any other action that would require a Comprehensive Plan interpretation: Any affected party may make application for an administrative interpretation of the Comprehensive Plan. Specifically, the application shall include a written statement which clearly identifies the section or sections of the Plan for which an interpretation is required along with references to text, maps, figures and support document(s) which the applicant feels supports the application.

- F. Administrative Interpretation of Consistency with the Concurrency Provisions of the Infrastructure Element An administrative interpretation resulting in a determination of consistency does not constitute a determination.
- G. Appeal of an Administrative Interpretation Any administrative interpretation made by the Director under the provisions of this Section may be appealed in accordance with Chapter 87, Section 1.16 of the Land Development Code.

Plan Amendments

All amendments to the Comprehensive Plan shall be reviewed and adopted in accordance with the Community Planning Act.

Vision, Intent and Strategies

Vision, Intent and Strategies take the place of the traditional form of Goals, Objectives, and Policies; however, serve a similar purpose – to identify the broad-based goals of the City (*Vision*), what the City hopes to achieve (*Intent*), and how the City envisions achieving the Vision (*Strategies*). As used throughout the Comprehensive Plan, the following terms are referred to by Chapter 163, F.S. as:

- Vision = "Goal"; identified in the body of the Plan by "Vision" followed by the Element identifier
- Intent = "Objective"; identified in the body of the Plan by "Intent" followed by the Element identifier
- Strategy = "Policy"; identified in the body of the Plan by "Strategy" followed by the Element identifier

The Comprehensive Plan's respective *Vision, Intents and Strategies* are coded by the Element identified below and then by a series of numbers. The first number represents the *Vision* number, the second represents the *Intent* number and the third number represents the *Strategy* number. For Example, **Strategy LU – 1.1.1** means that the information presented is the first Strategy under the first Intent within the first Vision.

Excerpt from the Land Use Element:

Vision LU 1 – The City of Venice envisions a development pattern that balances the economic, social, historical and environmental needs of the community and that preserves the high quality-of-life for all residents.

Neighborhoods

Intent LU 1.1 - Neighborhoods

The intent of the neighborhood planning approach is to link a variety of efforts to improve the City's neighborhoods in a broad-based way respecting and incorporating the different aspects of community life (residential, commercial, public, recreational) and to provide a method for addressing development issues within the City.

Strategy LU 1.1.1 – Neighborhoods Established

The Comprehensive Plan has seven (7) separate and distinct "Neighborhoods" which facilitate area specific development and redevelopment strategies. Neighborhoods are identified for reference purposes on Map LU-1. The Neighborhoods include unique Strategies that shall apply in addition to Strategies located elsewhere in this Comprehensive Plan. The Neighborhoods are:

- 1. Island
- 2. Gateway
- 3. East Venice Avenue
- 4. Pinebrook

- 5. Laurel Road
- 6. Northeast Venice
- 7. Knights Trail

Organization of the Plan

The Comprehensive Plan has the following Sections or "Headings": Introduction, Background, Elements-Citywide, Elements-Neighborhood, and the Appendix.

Table I-1: Organization of the Plan

Subject	Explanation
Section I – Introduction	Provides an overview of the City as well as how to use this Plan. This Section provides a generalized overview of the Plan and its components, as well as what the Comprehensive Plan is, and the state's seven (7) year update process.
Section II – Background	Provides a brief history of the City, along with population and housing data.
Section III – Elements, Citywide	Provides the broad-based vision for the City. This Section includes all the Comprehensive Plan's Elements as well as the Future Land Use Map ("FLUM") and any Element specific maps (Transportation, Parks, etc.). ELEMENTS — Citywide provides the <i>Vision, Intent and Strategies</i> that apply on a "Citywide" basis and may not necessarily be repeated within the respective Neighborhoods.
Section IV – Elements, Neighborhood	Provides the <i>Vision, Intent and Strategies</i> that apply to each respective Neighborhood. It is incumbent upon the user to identify the specific Neighborhood and its respective language as strategies may vary between Neighborhoods. For example, the East Venice Avenue Neighborhood includes additional components of Land Use (Redevelopment) whereas the Pinebrook Neighborhood includes additional components of Parks and Transportation.
Section V – Appendix	Includes Acronyms and Definitions, Areas of Unique Consideration, and the City of Venice CIS. The Appendix also includes the required Data, Inventory, and Analysis, commonly referred to as the "DIA". Please note that the DIA is not adopted as part of the Comprehensive Plan.

The Elements

Each Element has a 2-letter identifier for easier reference. The same identification system is used in Section IV - Neighborhoods.

LU = LAND USE (Land Use Definitions, Future Land Use, Historic Preservation)

TR = TRANSPORTATION and MOBILITY

OS = OPEN SPACE FUNCTIONAL (Parks, Public Spaces) and CONSERVATION (Coastal Management, Environment)

HG = HOUSING (Housing, Attainable Housing)

IN = INFRASTRUCTURE (Water, Wastewater, Capital Improvements Plan, Community Services (Police, Fire, Hospital, Library))

PS = PUBLIC SCHOOL FACILITIES

PR = PRIVATE PROPERTY RIGHTS

Evaluation and Appraisal Process

At a minimum of every seven (7) years, Florida counties and municipalities are required by state law to update their Comprehensive Plan through an evaluation and appraisal process. The Plan must be consistent with Florida Statutes and data must be updated. While performing this evaluation, it was determined that the existing document still served the community well enough to need only updates and correction of typographical errors. These updates include those required by the passage of new legislation since the 2017-2027 Comprehensive Plan was written.

Summary of Changes Made

Table I-2: Comprehensive Plan Review Summary

Sections or Elements	Changes in Florida Statutes	Updated (dates, data, information)
Global Changes (type, not instances of use)	0	33
Introduction (includes TOC)	0	5
Background	0	5
Land Use	0	29
Transportation and Mobility	0	15
Open Space	0	12
Housing	0	5
Infrastructure	1	9
Public Schools: This element is updated by School Board staff only	0	3
Private Property Rights	0	0
Island Neighborhood	0	3
Gateway Neighborhood	0	9
East Venice Avenue Neighborhood	0	2
Pinebrook Neighborhood	0	2
Laurel Road Neighborhood	0	7
Northeast Neighborhood	0	4
Knights Trail Neighborhood	0	5
Appendices	0	14
TOTAL	1	162

Section II - BACKGROUND

The City of Venice – Our Community

The City of Venice's location, rich history dating back to the 1926 John Nolen Plan, enviable transportation infrastructure, and cultural resources have made it a desirable community for both residents and business to locate. These same elements have positioned the city for continued, but managed growth during the foreseeable planning horizon. With a refocus of community goals and expectations, it demands a purposeful plan for the future—a plan that emerges from a visioning process but yields an actionable strategy grounded in foreseeable economic realities.

The Nolen Plan has served as the basis for this and similar planning exercises throughout the City's history. The Nolen Plan centered on a mix of land uses, connected street network, and parks. The Plan included much of what is identified today as the historic "core" or downtown of Venice, centered on the Island. Today, much of Nolen's 1926 Plan remains intact with some obvious alterations since that time due to the development of the Intracoastal Waterway, conversion of the railroad into the Legacy Trail, and removal of the golf course on the east side of downtown.

Historically, development in Venice began on the Island following the creation of a community master plan by John Nolen in 1926. The Island represents a true mixture of uses, including the Venice Municipal Airport, historic downtown, a post office, the former Venice Regional Hospital, Venice High School, and government offices.



Figure B-1: John Nolen Plan of Venice

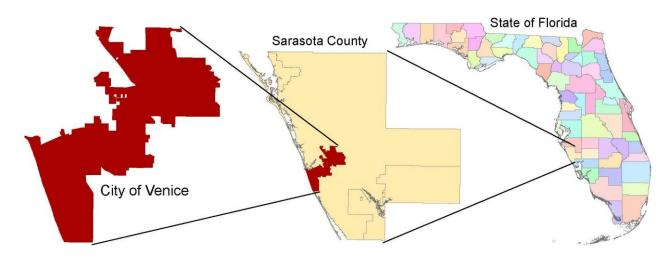
Since the Nolen Plan was developed, there have been significant events in Venice's history which have led to its current development form and pattern including:

- Venice Municipal Airport The airport was built on the Island in the early 1940s by the United States
 government to serve as a flight training facility during World War II. At the end of the war, the airport was
 given to the City of Venice with the stipulation that if it were not used as an airport it would revert to the
 U.S. government. Today, the general aviation airport serves a variety of personal and business uses
 within the region.
- Intracoastal Waterway The ICW was constructed between 1964 and 1967 as a means to "give commercial shipping a safer alternative than the sometimes rough Gulf of Mexico". The ICW created the area commonly referred to as "The Island", and was not well received by the residents of Venice at that time due to concerns of safety (school age children falling in), precluding business and industries within the Seaboard area from building spurs for their expansion and concerns of a "long ditch of stagnant water." (Sarasota Herald-Tribune, April 7, 2014)
- Interstate 75 Interstate 75 was extended from its terminus in Tampa south through Sarasota County in the 1960's creating a much needed and desired alternative for north-south travel along U.S. 41 aka Tamiami Trail, connecting Tampa to Naples, Miami and South Florida.
- The 1970s City decision to allow high rise development on the beach.
- Relocation of the City's Wastewater Treatment Plant west of US 41 Bypass to its current location east of Interstate 75, south of Laurel Road. The relocation was coupled with an expansion of services providing much needed City infrastructure to this portion of the City and South Sarasota County.
- The City's annexations east of I-75.
- Implementation of state water management districts (i.e., SWFWMD) and its resulting regulatory impacts on land development.

Geography

The City currently includes approximately 11,428 acres (including right-of-way) or roughly 17.86 square miles extending from the Gulf of Mexico east to the Myakka River. Venice's location in the region and in Sarasota County is viewed as an asset. It's a community that has excellent access to highways (Interstate 75, U.S. 41), is served by a municipally owned airport (VNC), and provides its residents and visitors a wide range of environments and amenities. These include almost 4 miles of beaches, access to the Myakka River, Roberts Bay, and the Intracoastal Waterway as well as several environmental corridors including Curry Creek and Hatchett Creek. There are also a number of both local and regional parks and trail systems connecting the City's neighborhoods to the rest of Sarasota County.

Figure B-2: City of Venice Location within Sarasota County and the State of Florida



Demographics

A growing population creates more opportunities to enhance the quality of life but places increased demands on services and infrastructure. Data was obtained from Sarasota County, the Bureau of Economic and Business Research (BEBR), and the U.S. Census Bureau for a look into the City's population and demographics. Census data provides the City with current and historic population and the basis for calculating projections for a permanent (full-time) resident population, as well as an increased population based on the City's seasonal population (generally November through April).

The permanent resident population of Venice has fluctuated, growing by approximately 3,504 persons from 2020 to 2024 (2024 BEBR estimate). Population projections add another estimated 12,065 persons between 2024 and 2040 for a total estimated population of 41,032. The City's total permanent population accounts for approximately 6 percent (rounded) of the total population of Sarasota County (based on Sarasota County data). The largest segment of the population during this time is in the 65 and over age group, as current residents "age in place" and new retirees move to the city. Currently, residents 65 and over account for nearly half of the City's total population. The median age in Venice has increased from approximately 67 years old in 2010 to an estimated 68.8 years old in 2022 (American Community Survey, US Census Bureau).

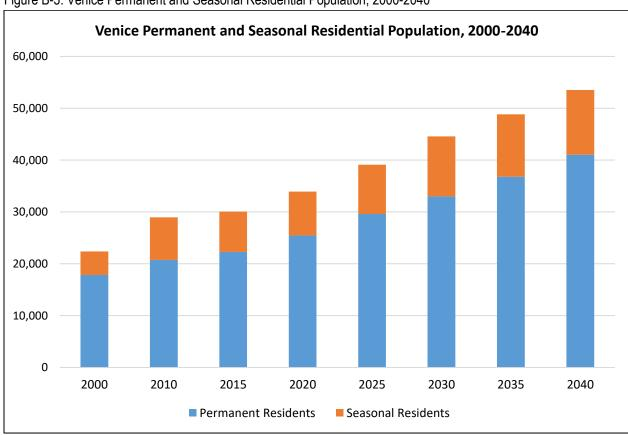


Figure B-3: Venice Permanent and Seasonal Residential Population, 2000-2040

Sources: U.S. Census Bureau, 2000-2020 Census of Population and Housing, projections, including seasonal residents, are from the City of Venice Planning and Zoning Department.

Age Groups

Figure B-4 and Table B-1 show the population change between 2010 and 2022 by age group for the City of Venice. Residents representing the baby boomer generation (born between 1946 and 1964) demonstrated the fastest growth. Residents over the age of 65 made up more than one-half of the total population increase. The highest rate of growth over the twelve-year period came from the age ranges of 65-74, 75-84, and 15-24. Four age groups experienced declines, most notably 0-14, which, when coupled with smaller losses in the 25-34, 35-44, and 45-54 age groups, could represent a loss in population groups typically representing families.

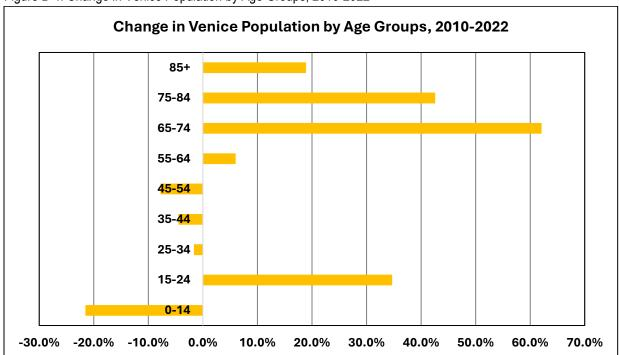


Figure B-4: Change in Venice Population by Age Groups, 2010-2022

Sources: U.S. Census Bureau: 2010-2020 Decennial Census of Population and Housing, 2022 American Community Survey.

Table B-1: Venice Age Group Population and Change, 2010-2022

Venice Age Group Population and Change 2010-2022					
		2010-2022 Ch		2 Change	
Age	2010	2020	2022	Numbers	Percent
0-14	1,352	1,096	1,061	-291	-21.5%
15-24	862	1,256	1,161	299	34.7%
25-34	1,088	755	1,070	-18	-1.7%
35-44	1,093	860	1,044	-49	-4.5%
45-54	1,907	1,743	1,759	-148	-7.8%
55-64	3,663	3,270	3,883	220	6.0%
65-74	4,639	7,122	7,519	2,880	62.1%
75-84	4,137	5,288	5,899	1,762	42.6%
85+	1,946	2,182	2,314	368	18.9%

Sources: U.S. Census Bureau 2010-2020 Decennial Census of Population and

Housing, 2022 American Community Survey.

Venice-MSA Population

Figure B-5 compares the Venice population from each age group to the North Port-Bradenton-Sarasota Metropolitan Statistical Area (MSA). The MSA has larger shares of all population groups 54 years and under. Conversely, Venice holds a much larger share of residents 65+. Overall, nearly half of the total population in Venice is 65 and over. As a result, the median age in 2022 in the City of Venice was estimated at 68.8, compared to 53.9 for the North Port-Bradenton-Sarasota MSA.

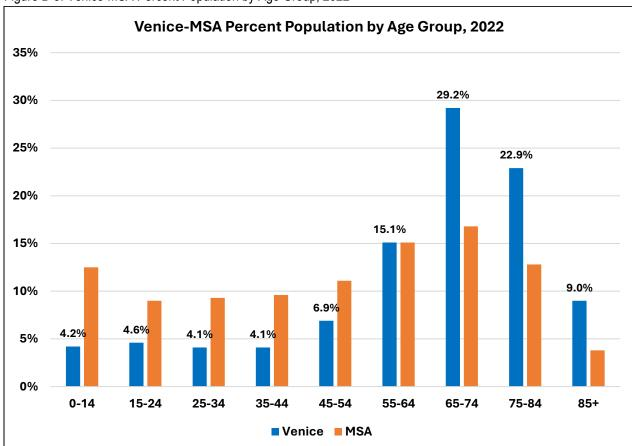


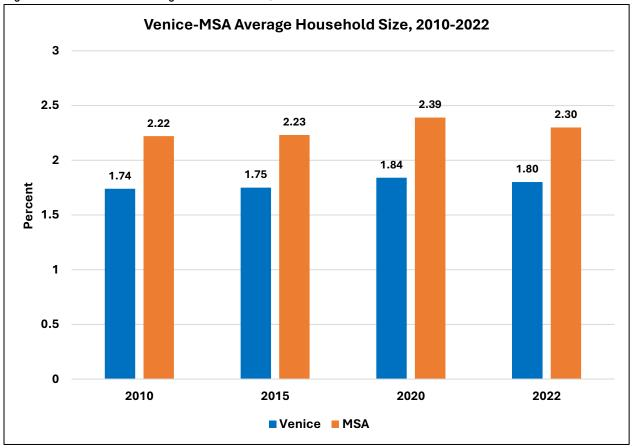
Figure B-5: Venice-MSA Percent Population by Age Group, 2022

Source: U.S. Census Bureau: 2022 American Community Survey.

Household Size

The average household size in the City of Venice fluctuated between 2010 and 2022, resulting in a slight increase in household size during the comparison timeframe. It was estimated at 1.80 people per household in 2022, while the North Port-Bradenton-Sarasota MSA had 2.30 people (Figure B-6).

Figure B-6: Venice-MSA Average Household Size, 2010-2022



Source: U.S. Census Bureau: 2010 Decennial Census, 2022 American Community Survey.

Median Income

\$10,000

\$0

2010

Figure B-7 shows the median household incomes of the North Port-Bradenton-Sarasota MSA and the City of Venice between 2010 and 2022. The median household income in both geographies increased since 2010. The City of Venice median income in 2022 was estimated at \$68,843, lower than the MSA's estimate of \$75,631. The City of Venice has historically reported a slightly lower median income than the larger MSA, but the gap widened in 2022.

Venice-MSA Median Household Income, 2010-2022 \$80,000 \$75,631 \$68,843 \$70,000 \$62,438 \$61,953 \$60,000 \$53,698 \$49,926 \$50,000 \$45,283 \$44,975 \$40,000 \$30,000 \$20,000

Figure B-7: Venice-MSA Median Household Income, 2010-2022

Source: U.S. Census Bureau: 2010 Decennial Census, 2022 American Community Survey.

2015

■ Venice ■ MSA

2020

2022

Employment Summary

The City of Venice is home to a number of major employers, most notably PGT and Tervis Tumbler (with a reduced facility size). Although Venice Regional Hospital closed, Sarasota Memorial Hospital (SMH) - Venice is a new hospital and major employer that is attracting substantial growth in related medical facilities. With a large seasonal population, tourism is also a large portion of the City's employment sector.

As shown in Figure B-8, approximately 13,063 people are employed in Venice but live outside of the city boundaries, commuting into the city for work. Only 4,757 employed residents commute to jobs outside the city. Another 1,174 people are estimated to live and work in the city limits. Considering the rising costs of real estate, the large employee inflow could be partially attributable to the comparatively higher cost of housing in the city.



Figure B-8: Venice Commuting Patterns (Inflow/Outflow Job Counts), 2022

Source: U.S. Census Bureau, 2022 Commuting (Journey to Work), displayed through OnTheMap demographic data viewer.

Housing Summary

Within the City of Venice, there were nearly 20,000 housing units constructed as of 2020, most of which are either multi-family housing (as defined by the U.S. Census, five or more units together in a building) or single family detached (Figure B-9). Based on 2015 Census data, approximately 39 percent of the City's housing stock was classified as "multi-family" (Note: it is understood multi-family, as defined by the Census, includes the City's numerous condominium developments). Based on 2022 Census data, the relative share of multi-family units dropped to approximately 33 percent. The majority of newer construction has occurred in close proximity to I-75, with most of the single-family construction taking place within planned communities. However, as Venice's population continues to age, continuing care communities are expected to be in greater demand.

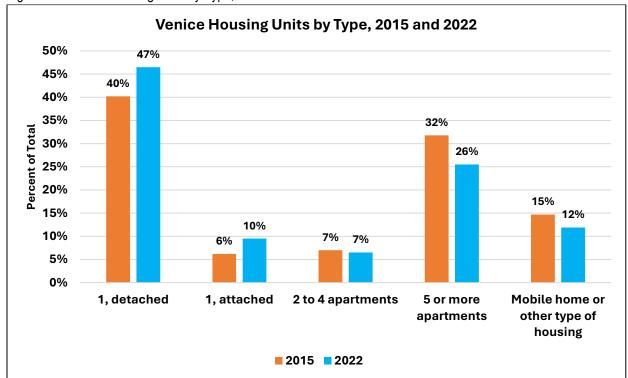


Figure B-9: Venice Housing Units by Type, 2015 and 2022

Source: U.S. Census Bureau, 2015 and 2022 American Community Survey. Note: Vacant units not included.

Land Use

Existing Land Use is a term generally used to describe "what's constructed on the land" at a given point in time. This information is useful in that it offers the City a base from which it provides public services – water, wastewater (sewer), police, fire, parks and cultural activities, to name a few. A review of Land Use is the first element in the Comprehensive Plan, located in Section III.

Section III - ELEMENTS: LAND USE

Land use defines a community's physical form and function and provides a framework for all infrastructure related decisions, including transportation, economic development, public utilities, community facilities, parks, and environmental protection. Land Use is the generalized term used to include information including Vision, Intent and Strategies addressing the types of development, identification of the Neighborhoods (on the larger scale), residential densities, and non-residential intensities envisioned to be developed within the City. Land Use also includes the City's strategies regarding Historic Preservation, development design and strategies that link development with the built environment components.

Neighborhoods are an integral part of the City and as such, the City has created Neighborhood Planning Strategies. Neighborhoods form the backbone of the community. Quality neighborhood planning and development identifies and capitalizes on the assets of the neighborhood and the City of Venice as a whole.

Vision LU 1 – The City of Venice envisions a development pattern that balances the economic, social, historical and environmental needs of the community and that preserves the high quality-of-life for all residents.

Neighborhoods

Intent LU 1.1 – Neighborhoods

The intent of the neighborhood planning approach is to link a variety of efforts to improve the City's neighborhoods in a broad-based way respecting and incorporating the different aspects of community life (residential, commercial, public, recreational) and to provide a method for addressing development issues within the City.

Strategy LU 1.1.1 – Neighborhoods Established

The Comprehensive Plan has seven (7) separate and distinct "Neighborhoods" which facilitate areaspecific development and redevelopment strategies. Neighborhoods are identified for reference purposes on Figure LU-1. The Neighborhood Elements include unique Strategies that shall apply in addition to Strategies located elsewhere in this Comprehensive Plan. The Neighborhoods are:

- 1. Island
- 2. Gateway
- 3. East Venice Avenue
- 4. Pinebrook
- 5. Laurel Road
- 6. Northeast
- 7. Knights Trail

Figure LU-1: Neighborhoods

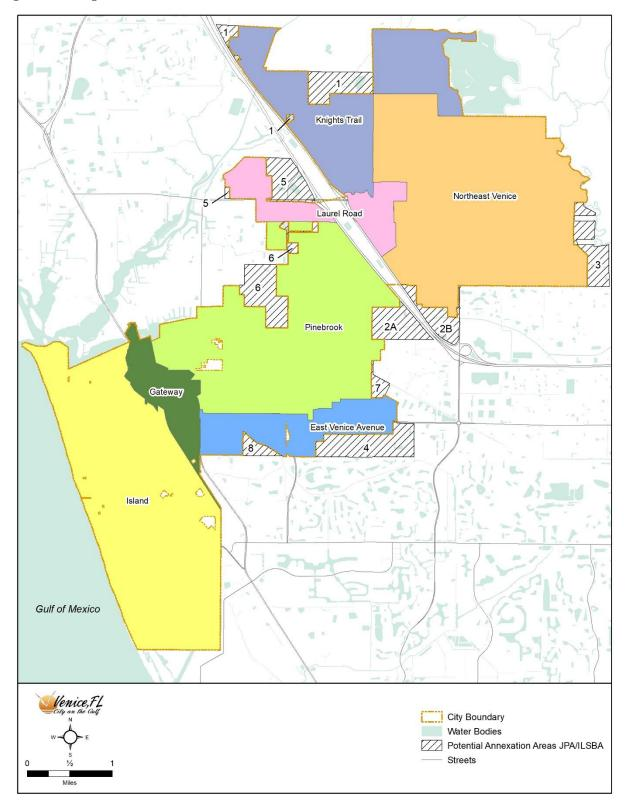
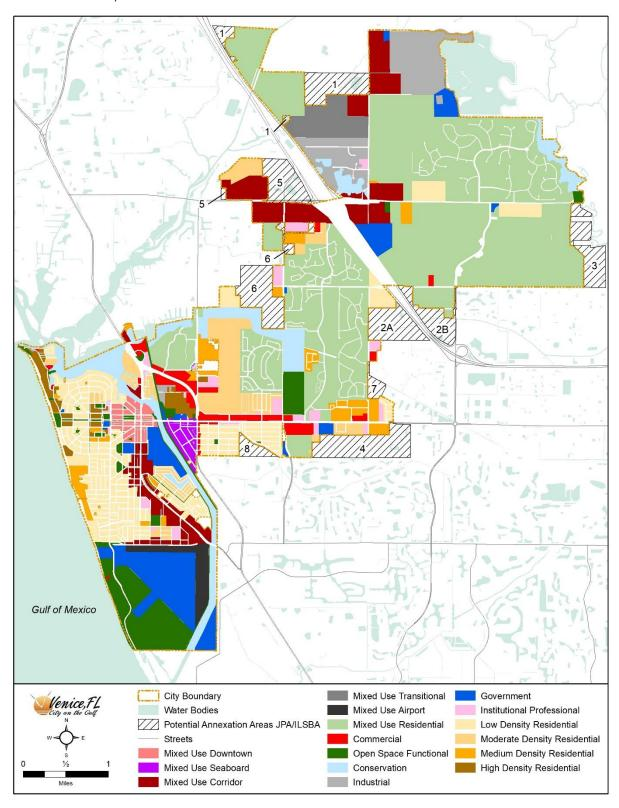


Figure LU-2: Future Land Use Map (see full size map online or in the Planning and Zoning Department for additional detail and information)



Future Land Use

Intent LU 1.2 – Land Use Designations

The City maintains land use categories that include a variety of densities and intensities appropriate to the different neighborhoods, and link these land uses to implementing zoning districts.

Strategy LU 1.2.1 – Future Land Use Map

The Future Land Use Map, Figure LU-2, shall identify the future land use designations for all property within the City of Venice. The Future Land Use Map/Map Series shall also identify the Neighborhood Boundaries and CHHA at a minimum. The Future Land Use Map Series reflects the Planning Horizon through 2037.

Strategy LU 1.2.2 - Land Use Designations

The City's Land Use Designations, general description and implementing Zoning Districts are provided in the Strategies below. The Designations are grouped by the overarching Planning Categories of conventional designation of *Residential, Non-Residential, Open Space* and *Mixed Use*.

Strategy LU 1.2.3 – Residential

Density Defined. Dwelling Units Per Acre (du/ac): residential development ("density") is measured in dwelling units per (gross) acre.

Density lower than the range provided in Table LU-1 is permitted for individual lots or parcels of less than one acre in size. For all other properties, density lower than the range provided in the Table below may be requested as part of a land use petition, rezoning, or by separate request to be processed as a conditional use as defined within the Land Development Code using the below review criteria. The reviewing body shall consider the following:

- Compatibility of the proposed density and intensity with all properties within 250 feet of the subject property's boundary shall be evaluated using Strategy LU 1.2.7 -Compatibility Between Land Uses.
- 2. Whether the size and/or shape of the subject property is appropriate for a lesser density.
- 3. Compliance with all other Strategies of this Comprehensive Plan.

If a lower density is permitted or granted, the appropriate residential zoning district shall be deemed an implementing zoning district even if not listed as such below. But the property must still be rezoned to that district.

Table LU-1: Residential Land Use Density and Implementing Zoning Districts

Residential Land Use	Density per Gross Acre	Implementing Zoning Districts
Low Density	1.0 to 5.0	RSF1, RSF2, RSF3, GOV
Moderate Density	5.1 to 9.0	RSF4, RMF1, RMF2, RMH*, RMHS, RMHP, GOV
Medium Density	9.1 to 13.0	RMF3, GOV
High Density	13.1 to 18	RMF4, GOV

^{*}Inactive District. See Section 2.2.5 of the Land Development Code.

Strategy LU 1.2.3.a – Low Density Residential

- 1. Supports single family detached residential and limited attached residential.
- 2. Establishes and maintains single family areas within the neighborhoods.

Figure LU-3: Low Density Residential Example





Strategy LU 1.2.3.b – Moderate Density Residential

- 1. Supports single family detached and attached residential, with a focus on attached residential; multifamily uses may also be supported.
- 2. Recognizes existing mobile home parks.

Figure LU-4: Moderate Density Residential Example







Strategy LU 1.2.3.c - Medium Density Residential

1. Supports a variety of residential types – single family attached and multifamily; supports mixed use residential development.

Figure LU-5: Medium Density Residential Example





Strategy LU 1.2.3.d – High Density Residential

1. Supports higher density residential uses including multi-family residential.

Figure LU-6: High Density Residential Example





Strategy LU 1.2.4 – Non-Residential

The city's non-residential land use categories cover a wide variety of uses and implementing zoning districts. Non-residential uses are not permitted in residential districts with the exception of Mixed Use and Planned Development or where indicated in the Land Development Code.

Table LU-2: Non-Residential Land Use Intensity and Implementing Zoning Districts

Non-Residential Land Use	Intensity (Floor Area Ratio)	Implementing Zoning Districts
Commercial	1.0	CN*, CHI*, CM, CSC*, PCD, GOV
Institutional-Professional	0.5	OPI, GOV
Industrial	2.0	ILW, PID, GOV
Government	No Maximum	GOV

^{*}Note: Inactive District. See Section 2.2.5 of the Land Development Code.

Strategy LU 1.2.4.a – Commercial

- 1. Reflects more conventional commercial uses and development patterns.
- 2. Typical uses may include retail, service, financial, automotive convenience centers, and similar.
- 3. Transient lodging (i.e., hotels) may be provided consistent with the underlying zoning district.

Strategy LU 1.2.4.b – Institutional-Professional

 Provides areas within the City for professional offices, educational, healthcare, religious or similar uses.

Strategy LU 1.2.4.c – Industrial

- 1. Supports industrial uses located within the City either on individual lots or part of an industrial park.
- Typical uses may include manufacturing, storage and warehouse/distribution uses including
 those with outdoor storage; agricultural and agricultural related uses are also permitted. This
 Strategy does not preclude providing supporting retail, office, open space and other nonindustrial uses which are determined to be accessory and necessary to support the industrial
 use (i.e., child care).

Strategy LU 1.2.4.d – Government

1. Property owned by the City of Venice, Sarasota County, Sarasota County School Board, State

- of Florida, or United States Government.
- 2. Typical government uses include educational facilities, cultural, civic, social services, transportation facilities including aviation functions, which support the City and its residents.
- 3. Depending on the nature of certain intensive governmental uses such as water and wastewater treatment plants, solid waste facilities including transfer facilities, significant mitigation techniques shall be provided.

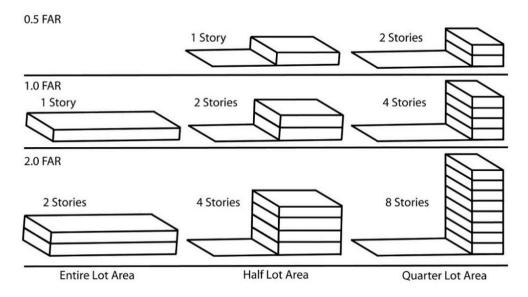
Strategy LU 1.2.5 – Non-Residential Intensity

Non-Residential Development ("Intensity") is a measure of land use activity based on density, use, mass, size, and impact. May be used synonymously with or measured by FAR.

EXAMPLE:

A 5,000 square foot building on a 10,000 square foot lot equals an FAR of 0.5.

Figure LU-7: FAR Examples



Strategy LU 1.2.6 – Open Space

Open space is divided into two categories: functional and conservation. These uses serve different purposes for the city, and any buildings in these designations are regulated based on intensity, expressed as FAR.

Table LU-3: Open Space Land Use Intensity and Implementing Zoning Districts

Open Space Land Use	Intensity (Floor Area Ratio)	Implementing Zoning Districts
Functional	0.05	PUD, PID, PCD, GOV
Conservation	Incidental to Conservation uses	PUD, PID, PCD, CON, REC, GOV



Strategy LU 1.2.6.a – Functional

- Identifies public parks, trails, natural systems (not including those provided or required as part
 of a conservation easement), and publicly accessible lands for either active or passive
 recreation.
- 2. May include community amenities, focal points comprised of publicly accessible outdoor gathering spaces (great lawn, shade structures/trellis, or similar as determined by the Planning

and Zoning Director, golf courses, sports fields, playgrounds, and public beaches), and stormwater facilities as identified below. In addition, portions of existing and or proposed parks may be utilized for City public safety uses.

Strategy LU 1.2.6.b – Conservation

 Identifies those areas including but not limited to protected open spaces (wetland, wetland buffers, coastal and riverine habitats), preserves, native habitats including those of endangered or threatened species or species of special concern, wildlife corridors; natural lands owned and managed by the City, Sarasota County, State (i.e., FDEP, SWFWMD) or Federal Agency that do not qualify as Open Space (Functional) defined above; watercourses, other surface waters, aquifer recharge areas, or other areas as identified within the Open Space Element of this Plan.

Strategy LU 1.2.7 - Compatibility Between Land Uses

Figure LU-8 establishes the Compatibility Review Matrix between existing and proposed Future Land Use categories. Compatibility does not mean "the same as" rather, it refers to the sensitivity of development proposals in maintaining the character of existing development.

An application to amend the Future Land Use designation (map) of a particular property shall demonstrate to the City Council's approval, upon recommendation by the Planning Commission, how potential incompatibilities are addressed. Options to address potential incompatibilities include but are not to be limited to a reduction in density and/or intensity, reduction or stepping down of building heights, increased setbacks, increased buffering and opacity standards.

Figure LU-8: Future Land Use Compatibility Review Matrix

Potentially Incompatible

		Adjacent (Existing) FLU									
		LDR	MODR	MEDR	HDR	ΙP	COMM	GOVT	IND	OS-F	OS-C
FLU Proposed	LDR										
	MODR										
	MEDR										
	HDR										
	ΙP										
	COMM										
	GOVT										
	IND										
	OS-F										
	OS-C										
			Presume	ed Compa	itible						

City of Venice Comprehensive Plan 2037

Strategy LU 1.2.8 – Mixed Use Category. The City has developed Mixed Use future land use categories and provided the minimum and maximum targeted land uses, densities, and intensities identified below.

Table LU-4: Mixed Use Land Use Implementing Zoning Districts

Mixed Use Land Use	Implementing Zoning Districts
Downtown	VA, DE, ST1, GOV
Seaboard	SBI, VA, GOV
Corridor	KT, NTG, ST2, LE, LW, AA, GOV
Airport	GOV
Transitional	KTT, GOV
Residential	PUD, GOV

Notes: Intensity (Floor Area Ratio) / Residential Density: See Strategies below for the respective Intensity and Density Standards including Maximum Levels of Development. Residential densities below are per parcel and not an average across the Mixed Use Designation. Any redevelopment of property having a Mixed Use Future Land Use designation that has a traditional zoning district designation as defined in the Land Development Code Section 2.2, with the exception of PUD and GOV, will require rezoning of the property to an implementing zoning district.



Strategy LU 1.2.8.a – Downtown (MUD)

- 1. Limited to the Island Neighborhood, generally centered on Venice Avenue and Tamiami Trail (Business 41)
- 2. Supports mixed use (horizontal and vertical)
- 3. Medium and High Residential uses are permitted
- 4. Commercial/Office are envisioned on the ground floor
- 5. Low Density and Moderate Density Residential and Industrial uses are not permitted
- 6. Typically walkable in nature
- 7. Designation Total Development (Min/Max Percentages) as follows:
 - a) Non-Residential: 50% / 80%
 - b) Residential: 20% / 50%
- 8. Intensity/Density:
 - a) Non-Residential Intensity (FAR): 0.65 (average) Designation-Wide; 3.0 maximum per individual property
 - b) Residential Density (du/ac): 9.1 18.0
 - 1. Where vertical mixed use is proposed, the minimum residential density may be reduced to 5.1 du/ac (gross)



Strategy LU 1.2.8.b – Seaboard (MUS)

- 1. Limited to the Gateway Neighborhood, Avenue, generally bounded by Venice Avenue, Tamiami Trail (Bypass 41), and the Intracoastal Waterway
- 2. Supports mixed use (horizontal and vertical)
- 3. All Non-Residential Uses are envisioned; however, new Heavy Industrial Uses are prohibited
- 4. Medium and High Residential uses are permitted; Low and Moderate Density Residential uses are prohibited except where legally non-conforming
- 5. Supports redevelopment and adaptive reuse of existing buildings
- 6. Designation Total Development (Min/Max Percentages) as follows:
 - a) Non-Residential: 65% / 90%
 - b) Residential: 10% / 35%

- 7. Intensity/Density:
 - a) Non-Residential Intensity (FAR): 0.75 (average) Designation-Wide; 2.0 maximum per individual property
 - b) Residential Density: 9.1 18.0
 - 1. Where vertical mixed use is proposed, the minimum residential density may be reduced to 5.1 du/ac (gross)

Strategy LU 1.2.8.c – Corridor (MUC)

- 1. Envisioned to be located in and support the Island Neighborhood, Laurel Road, Gateway, and Knights Trail Neighborhood
- 2. Supports mixed use (horizontal and vertical)
- 3. Moderate to Medium Density Residential uses are permitted; low density/single family uses are not permitted
- 4. Non-Residential uses are limited by the uses identified in the Land Development Code
- 5. Designation Total Development (Min/Max Percentages) as follows:
 - a) Non-Residential: See Specific Neighborhood for Min/Max Percentages
 - b) Residential: See Specific Neighborhood for Min/Max Percentages
- 7. Intensity/Density:
 - a) Non-Residential Intensity (FAR): 0.5 (average) Designation-Wide; 1.0 maximum per individual property
 - b) Residential Density: 5.1 13.0
- 8. Typically developed utilizing form based code concepts and standards for building placement, design, and parking; "campus-style" design may be used.
- 9. Except for MUC located within the Laurel Road, Large-scale, single use commercial buildings, and uses including those requiring outdoor display of goods are not permitted within this Designation.

Strategy LU 1.2.8.d – Airport (MUA)

- Encompasses the non-aeronautical areas of the Venice Municipal Airport (i.e., not runways and taxiways).
- 2. Uses shall be consistent with the adopted Airport Master Plan
- 3. Intensity/Density:
 - Non-Residential Intensity (FAR): 0.35 (average) Designation-Wide; 1.0 maximum per individual property
 - b) Residential: not permitted

Strategy LU 1.2.8.e – Transitional (MUT)

- 1. Limited to the Knights Trail Neighborhood west of Knights Trail Road and south of Rustic Road
- 2. Supports mixed use (horizontal and vertical).
- 3. All Non-Residential Uses are permitted. Industrial uses shall be limited to the area south of Salt Creek and its southern branch and, notwithstanding Strategy LU 1.2.10, compatibility of industrial uses with other uses within the MUT category shall require consideration and application of the compatibility review procedures in the City's Land Development Code.
- 4. Low and Moderate Density Residential Uses are permitted. Single-family residential uses shall be limited to the area north of Salt Creek and its southern branch.
- 5. A 30 foot buffer on each side of Salt Creek shall be provided.
- 6. Designation Total Development (Min/Max Percentages) as follows:

a) Non-Residential: 30% / 90%

1. Industrial: Up to 40% of the MUT area

b) Residential: 10% / 70%

- 6. Intensity/Density
 - a) Non-Residential Intensity (FAR): 0.5 (average) Designation-Wide; 1.0 maximum per individual property
 - b) Residential Density: 5.1 9.0

Strategies LU 1.2.9 through 1.2.13 apply to all Mixed Use categories except MUR

Strategy LU 1.2.9 - Mixed Use Category - Minimum thresholds

Development and or redevelopment projects within the Mixed Use designations shall not be denied solely because the individual project does not meet the overall minimum dwelling units or minimum square feet required by the category.

Strategy LU 1.2.10 - Mixed Use Development Principles

Mixed use developments should generally provide non-residential (such as retail, eating establishments, food stores, and banks), and other uses such as office and residential within walking distance of each other. Mixed uses should be arranged in a compact and pedestrian-friendly form. All uses permitted internal/within a mixed use category shall be deemed to be compatible.

Strategy LU 1.2.11 – Mixed Use Development Transitions

Mixed Use land use designations are deemed to be compatible with adjacent mixed use land use designations. Through the update to the City's Land Development Code, Form Based Codes were developed for the Mixed Use designations that provide for perimeter compatibility standards. For the purpose of this Strategy, perimeter is deemed to include the Future Land Use designation boundary only.

Strategy LU 1.2.12 – Mixed Use Development Connectivity

A Mixed Use area's road network should connect directly into the neighborhood road network of the surrounding community, providing multiple paths for movement to and through the mixed use area.

Strategy LU 1.2.13 – Mixed Use Designations – Government Uses

Government uses shall be permitted within the Mixed Use Designations.

Strategy LU 1.2.14 – Mixed Use Residential (MUR)

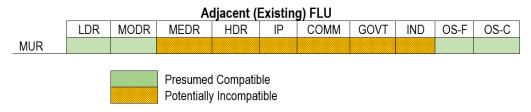
- 1. Limited to existing and proposed properties zoned or proposed to be zoned PUD.
- 2. Consistent with the PUD Zoning, conservation and functional open spaces are required. See also Strategy OS 1.11.1 Mixed Use Residential District Requirements.
- 3. Development standards including bulk development standards and housing types are designated at the PUD Zoning level.
- 4. A variety of residential density ranges are envisioned providing the overall density does not exceed 5.0 dwelling units per gross acre for the subject project/property.
- 5. Previously approved PUD developments inconsistent with the standards of this Strategy shall be permitted to retain their currently approved density and intensity, open space percentage provisions, and other previously approved development standards.
- 6. Min/Max Percentages as follows:

- a) Residential: 95% / 100%
- b) Non-Residential: 0% / 5%
- c) Open Space (including both Functional and Conservation): 50% (min). Open Space shall be comprised of a mix of Functional and Conservation Open Space to achieve 50%, with Functional being no less than 10% and Conservation being no less than 20%. For the purposes of this Strategy, Functional Open Space may include public and/or private open space.

7. Intensity/Density:

- a) Residential Density: 1.0 5.0
- b) Non-Residential Intensity (FAR): 0.4 (average) Designation-Wide; 0.5 maximum per individual property. Non-Residential Intensity is based on the gross acreage of the non-residential portion of the MUR. The intent of the non-residential portion of the MUR is to provide for neighborhood scale and serving uses; not for regional purposes.
- 8. Figure LU-9 (below) establishes the Compatibility Review Matrix between the MUR and existing Future Land Use categories. See Strategy LU 1.2.7.

Figure LU-9: Future Land Use Compatibility Review Matrix for MUR



Strategy LU 1.2.15 – Mixed Use Residential Open Space Connectivity

Within the MUR land use designations, new development shall provide open space connectivity by means of either functional and or conservation uses. Open space connectivity shall be a minimum of 25 feet wide.

Strategy LU 1.2.16 – Mixed Use Categories, Monitoring and Reporting (applies to all Mixed Use Categories)

The City Planning and Zoning staff shall produce at a minimum an annual report on development activity within the Mixed Use Categories or when 75 percent of the applicable development threshold (max) has been achieved. Staff shall develop a tracking mechanism and include the percent development in conjunction with the thresholds of development established within the Mixed Use land use designations.

Strategy LU 1.2.17 – Thresholds Applied

The minimum and maximum thresholds in each of the Mixed Use categories are not intended to be an allocation of land but are used as a mechanism to determine the maximum density and intensity within each Mixed Use area and Neighborhood from which existing and future development will be deducted. The intent of this strategy is to eliminate the need to calculate/allocate a vertical mixed use development as a percentage of acreage. This strategy also recognizes that applications which propose to amend a property's designation to Mixed Use or the reverse shall also identify the revised and updated carrying capacity (maximum density and intensity standards) for the respective designation and Neighborhood standards.

Strategy LU 1.2.18 – Essential Services

Essential Services as defined by the City's Land Development Code shall be permitted in all Land Use Designations.

Strategy LU 1.2.19 – Previously approved Planned Developments

Previously approved Planned Developments including PUD and CMU developments inconsistent with the standards of this Strategy shall be permitted to retain their currently approved land use(s), density and intensity, open space percentage provisions, and other previously approved development standards.

Planning and Design Principles

Intent LU 1.3 – Planning and Design Principles

The City intends to guide future development and redevelopment through planning and design principles that foster successful urban communities. The City's Future Land Use designations are intended to establish the following planning and design principles to guide the growth, development and redevelopment efforts within the City. The following Strategies are designed to help guide the City's Land Development Code and review processes.

Strategy LU 1.3.1 - Mix of Uses

The City shall promote a mix of uses including a mixture of residential and non-residential uses (where desired by the Community) of varying densities, non-residential intensities, and uses designed to encourage multiple modes of travel such as pedestrian activities, bicycles, transit, low-emission vehicles/golf carts and automobiles.

Strategy LU 1.3.2 – Functional Neighborhoods

The City shall promote functional neighborhoods defined at the Planning Level which include neighborhood centers, a variety of housing types, public/civic space designed for the context of the Neighborhood and a variety of open space amenities.

Strategy LU 1.3.3 – Walkable Streets

The City shall promote walkable streets integrated within and between neighborhoods that designs a community based on reasonable walking distances, enhanced landscape design, the location of parking, and the design of streetlights, signs and sidewalks.

Strategy LU 1.3.4 – Interconnected Circulation

The City shall promote interconnected circulation Network that prioritizes pedestrians and bicycles, linking individual neighborhoods to retail (shopping) areas, parks and other recreational features and civic spaces.

Strategy LU 1.3.5 – Natural Features

The City shall respect natural features through designs that recognize the natural and environmental features of the area and incorporates the protection, preservation and enhancement of these features as a resource to the Neighborhood as a whole.

Strategy LU 1.3.6 – Coordination with Public Infrastructure

The City shall ensure that future development practices are sustainable and pay for the impact they cause; provide for the needs of current and future populations; coordinate with the City infrastructure systems and public services; and protect natural habitats and species.

Strategy LU 1.3.7 – Infill Development - Compatibility

Development and redevelopment shall relate to the context of the neighborhood and community with regard to building placement, height and design.

Strategy LU 1.3.8 - Co-Location of Facilities

The City shall promote the co-location of parks, schools, and other community facilities to support community interaction, enhance neighborhood identity, and leverage limited resources.

Historical Resources

Intent LU 1.4 – Residential and Non-Residential Development and Planning

The City shall recognize and preserve its historic and architectural character with emphasis on areas identified in the Nolen Plan and in the Architectural Control Districts.

Strategy LU 1.4.1 – Historic Preservation

The City shall utilize the Land Development Code to require that redevelopment projects are consistent with the historical character of the City, specifically regarding:

- 1. Historic grid street patterns established by the Nolen Plan,
- 2. Integrated open spaces including parks and pocket parks,
- 3. Architectural detailing and materials that reflect the existing character of the City and are compatible with adjacent existing developments.

The City recognizes the Nolen Plan, identified in Figure LU-10 Historic Districts, has been modified since its inception and there may be situations in the future that warrant additional deviations from this physical plan. This Strategy shall not be construed to limit development and redevelopment activities.

Strategy LU 1.4.2 – Historic Structures, City Review and Assistance

The City through the Land Development Review Process shall:

- 1. Include historic resource staff as a reviewing member of the Technical staff charged with reviewing all development and redevelopment activities in the City.
- 2. Ensure historic resource staff review demolition permits for all structures.
- 3. Provide information and education to property owners to facilitate economic viability for the retention of historic structures.

Strategy LU 1.4.3 – Preserve Existing Private and Public Structures

The City recognizes the importance of historic structures within the City and encourages their preservation by the use of various means, such as the following:

- 1. Support efforts of private non-profit organizations to raise funds for adaptive reuse of historic structures.
- Advising property owners and potential developers of historic structures of the advantages
 of local, state and federal tax credits for rehabilitation of income-producing historic
 structures, land trusts, alternative site development standards.
- 3. Grandfathering legal non-conforming densities, provided that the building is listed as a historic resource on the National Register of Historic Places or is greater than 50-years in age, that the building is included in the historic district, or that the reconstruction is an authentic replica of the original building except for compliance with new building codes.

- 4. Historic Resource Demolition Alternatives such as project redesign to protect historic resources, alternative site and design standards, documentation of the historical resource through pictures and written report, and adaptive reuse.
- 5. Maintain the City's Certified Local Government (CLG) status.

Strategy LU 1.4.4 – Historically Significant Structures

The City recognizes that for structures in, or eligible to be included in the Historical Register, Local and/or National, the existing bulk development standards of the structure may be considered conforming with the underlying land use plan category even if it exceeds the maximum permitted.

Strategy LU 1.4.5 – Historic Resources Inventory

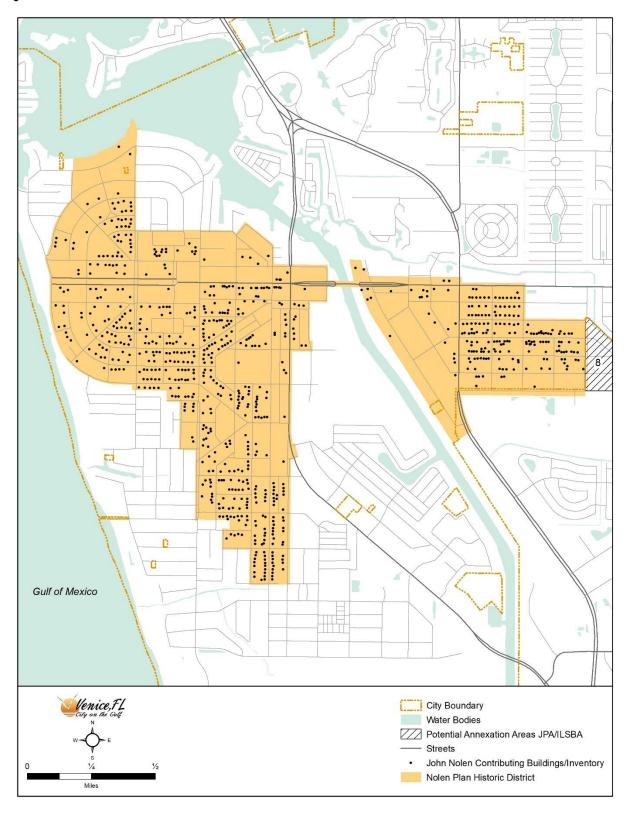
The City shall develop and maintain an inventory of historic resources to ensure all applicable resources are considered for federal, state and local historic preservation designation. See also Figure LU-10 for the locations of the Historic District and historic structures.

Figure LU-10 was originally developed for the submittal of the John Nolen Plan of Venice Historic District to the National Register (April 2010). This map provides a base inventory of historic resources within the City and the identification of structures contributing to Venice's historic heritage. The Historic District and inventory of historic resources shall be maintained and updated by the City. The City shall consider additions of new areas for preservation depending on the outcome of historic resources inventories.

Strategy LU 1.4.6 – Archeological and Historical Resources

The City shall preserve and protect significant archaeological and historical sites from incompatible development and require that all land development applications requiring site plan or subdivision plat review address the occurrence or potential occurrence of historical and archaeological resources within their property boundaries.

Figure LU-10: Historic District



Airport Land Use Compatibility and Industrial Development

Vision LU 2 – Airport Land Use Compatibility and Industrial Development

Intent LU 2.1 – Airport Land Use Compatibility

The City shall promote and protect the value of the Venice Municipal Airport and through land use planning and the adoption of airport compatibility and zoning standards shall support uses compatible with aircraft operations as identified through the Airport Master Plan.

Strategy LU 2.1.1 – Airport Compatibility

The City shall adopt and support land use policies that protect the airport from new development and redevelopment that is deemed to be incompatible with the Master Plan. Airport zoning and land use standards shall provide standards that prevent obstructions of aircraft operations by intersecting the airport's runway protection zones, approach surfaces, transitional surfaces, horizontal surface, and conical surface.

Strategy LU 2.1.2 – Airport Compatibility - Reviews

The City shall include the Venice Municipal Airport Director or their designee in all development and redevelopment related petitions within the airport's review area as defined by Chapter 333, F.S. and Part 77, FAR, as may be required.

Intent LU 2.2 - Industrial Development

The City's industrial development areas including existing industrial parks are intended to provide economic benefits and a diversification of the City's land use and tax base.

Strategy LU 2.2.1 – Industrial Development

The City shall promote and maintain industrial areas, such as the Knights Trail area, that provide for the manufacturing of goods, flex space, and research and development that are attractive, compatible with adjoining non-industrial uses, and well-maintained. This shall include the airport for potential light industrial. The City shall also consider other areas for possible industrial development.

Coastal Management

Vision LU 3 – Coastal Management

Coastal Management is an integral component of the City of Venice and the City's coastal areas are viewed as an asset within the community. Planning for the coastal areas provides the opportunity to coordinate development and redevelopment activities which may otherwise diminish these areas. The City desires to recognize the potential impacts of climate change and sea level rise and to improve resilience to their impacts by developing and implementing adaptation strategies and measures to protect human life, natural systems, property, and infrastructure while maintaining economic viability.

Intent LU 3.1 - Coastal Management Directives

The City shall identify and provide Strategies for the protection of Coastal Planning Areas (CPA) and Coastal High Hazard Areas (CHHA) and to maintain and enhance the environmental quality for its residents.

Strategy LU 3.1.1 - Coastal High Hazard Area - Density

The City shall direct future population concentrations away from the CHHA so as to achieve no net increase in overall residential density within the CHHA.

Strategy LU 3.1.2 – Coastal High Hazard Area Identified

The boundary of the CHHA is shown on Figures LU-11 and LU-12 and shall serve as the basis for the boundary determinations.

Strategy LU 3.1.3 – Coastal High Hazard Area Defined

The CHHA is hereby defined as the area below the elevation of the category 1 storm surge line as established by a Sea, Lake, and Overland Surges from Hurricanes (SLOSH) computerized storm surge model.

Strategy LU 3.1.4 – Public Infrastructure

Consistent with the Open Space Element, the City shall limit public funds for infrastructure expenditures in the CHHA except as necessary to protect the public health, welfare, and safety, and provide adequate evacuation in the event of an emergency.

Strategy LU 3.1.5 – Coastal High Hazard Area – Additional Strategies

Additional Strategies specific to the CHHA shall be provided in Open Space Element, specifically those within Intent OS 1.9.

Intent LU 3.2- Coastal Resilience Directives

The City may develop and implement adaptation strategies for areas identified as vulnerable to coastal flooding, tidal events, storm surge, flash floods, stormwater runoff, saltwater intrusion, and other impacts related to climate change or exacerbated by sea level rise, with the intent to increase the city's resilience.

Strategy LU 3.2.1 – Coastal Resilience – Risk Identification

The City should, through additional studies and periodically updated analyses, identify specific areas of the city vulnerable to coastal flooding, tidal events, storm surge, flash floods, stormwater runoff, saltwater intrusion, and other impacts from sea level rise. Identification of high-risk areas shall be depicted on a map or map series to be included in the Open Space Element of the Comprehensive Plan.

Strategy LU 3.2.2 – Coastal Resilience – Adaptation Action Areas

Adaptation strategy options may include the designation of Adaptation Action Areas (AAAs), as provided by Section 163.3164(1), Florida Statutes. The City will develop specific adaptation strategies for properties located in AAAs. Considerations for AAA designation may include, but not be limited to:

- 1. Areas that experience tidal flooding, or flooding due to extensive rainfall,
- 2. Areas that have a hydrological connection to coastal waters,
- 3. Locations that are within areas designated as evacuation zones for storm surge, and
- 4. Other areas impacted by stormwater/flood control issues.

Strategy LU 3.2.3 – Coastal Resilience – Adaptation Strategies

Adaptation strategies to increase resilience to coastal flooding may include, but not be limited to:

- 1. Accommodation alteration of existing structures to allow floodwaters to flow in or around vulnerable assets (e.g., elevated buildings and utilities, wet flood proofing, flood vents);
- 2. Protection engineered structures (e.g., dunes, flood barriers, check valves) designed to keep flood waters away from critical infrastructure and vulnerable community assets;

- 3. Managed relocation moving or rebuilding a critical facility or community assets away from flood prone areas (e.g., relocation of a historic building or infrastructure, land acquisition);
- Avoidance guiding new development away from flood prone areas with policies and incentives (e.g., future land use, zoning, rolling easements, transfer of development rights); and
- 5. Other strategies as allowed by law.

Strategy LU 3.2.4 – Coastal Resilience – Infrastructure

The City shall identify public investments and infrastructure at risk to sea level rise and other climate related impacts, using the best available data and resources. Investment of public infrastructure within these areas shall include an assessment of the risk of climate change and coastal sea level rise and shall include mitigation strategies to minimize these risks.

Strategy LU 3.2.5 – Coastal Resilience – Stormwater

The City shall assess the elevation of the City's stormwater outfalls as part of a stormwater master plan review, with these elevations compared to future sea level rise scenarios, and appropriate adaptations implemented to prevent backflow "nuisance flooding."

Strategy LU 3.2.6 – Coastal Resilience – Collaboration

The City shall collaborate and coordinate with appropriate local, regional, and state governmental agencies, to the extent possible, toward the implementation of AAA adaptation strategies.

Strategy LU 3.2.7 - Coastal Resilience - Future Strategies

The City shall pursue the best available data on climate change and sea level rise to maximize resilience as coastal hazards evolve. The City shall utilize any identified new and best available data to allow for adjustment to new risks and vulnerabilities before they arise, taking advantage of new technologies and adaptation strategies.

Figure LU-11: Coastal High Hazard Area

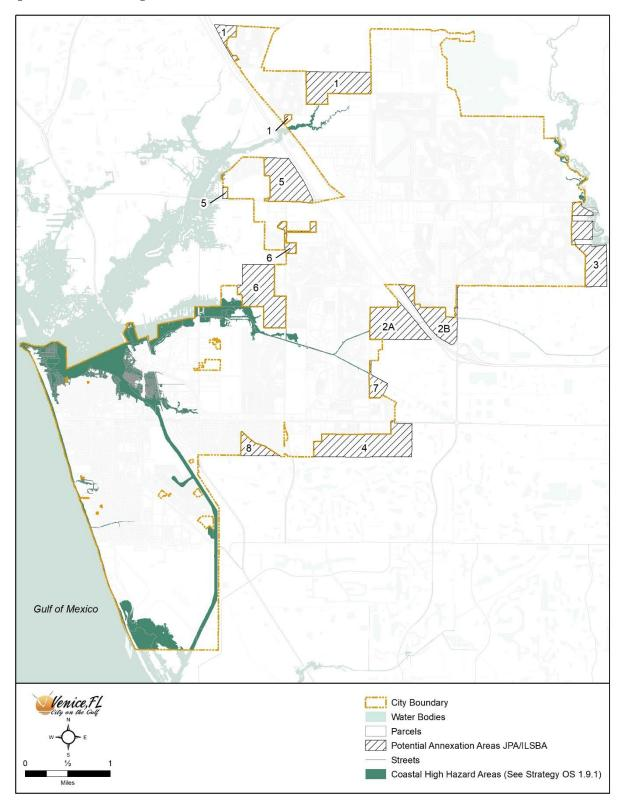
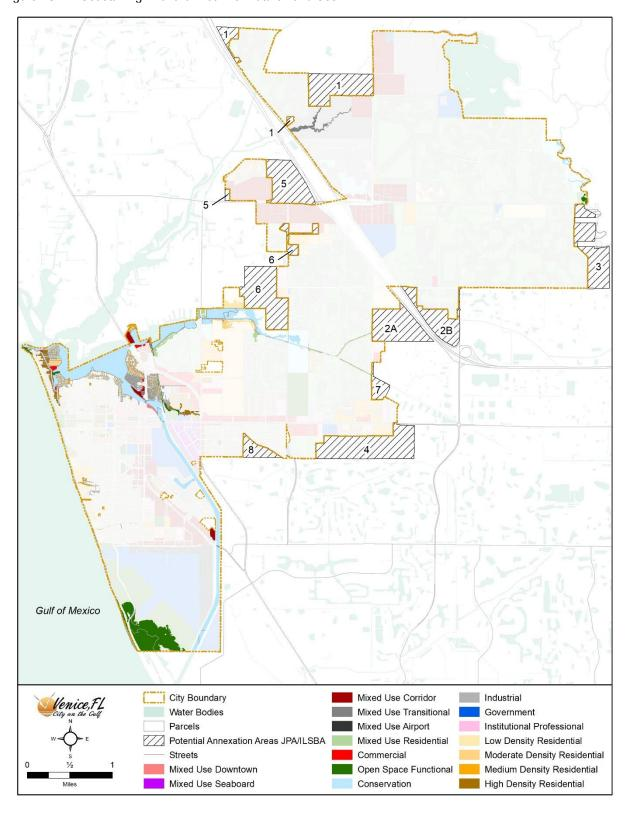


Figure LU-12: Coastal High Hazard Area with Future Land Use



Joint Planning Areas

Vision LU 5 – Joint Planning Areas

Intent LU 5.1 - Joint Planning Areas

The City and County have entered into a Joint Planning Agreement and Interlocal Service Boundary Agreement (JPA/ILSBA) which guides land use and development within certain areas adjacent to the City of Venice. The City shall continue to coordinate planning, development practices, land use, infrastructure, public services, and facility planning in the JPA/ILSBA Planning Areas and Extra Jurisdictional Planning Areas with Sarasota County and private property owners in accordance with the JPA/ILSBA. Consistent with the adopted JPA/ILSBA, the following Strategies shall apply.

Strategy LU 5.1.1 – Consideration

The City may consider discussing possible limited expansion of the potential annexation areas as provided by the JPA/ILSBA.

Strategy LU 5.1.2 – JPA/ILSBA

The City shall utilize the JPA/ILSBA to guide the growth and development of the City's future annexations by establishing planning concepts that address the area's specific needs and conditions. The City's JPA/ILSBA planning areas include:

- 1. Rustic Road (JPA/ILSBA Area No. 1)
- 2a. Auburn Road to I-75 (JPA/ILSBA Area No. 2a)
- 2b. I-75 / Jacaranda Boulevard (JPA/ILSBA Area No. 2b)
- 3. Border Road to Myakka River (JPA/ILSBA Area No. 3)
- 4. South Venice Avenue (JPA/ILSBA Area No. 4)
- 5. Laurel Road Mixed Use (JPA/ILSBA Area No. 5)
- 6. Pinebrook Road (JPA/ILSBA Area No. 6)
- 7. Auburn Road (JPA/ILSBA Area No. 7)
- 8. Gulf Coast Boulevard (JPA/ILSBA Area No. 8)

The adopted JPA/ILSBA Standards are included in the Appendix.

Section III - ELEMENTS: TRANSPORTATION AND MOBILITY

The transportation and mobility element addresses traffic circulation, levels of service, funding, and design considerations. It involves a combination of roadway, pedestrian, bicycle, and transit modes to enhance access to and connectivity within the city. It also addresses the City's airport operations and facilities.

Vision TR 1 – To provide a safe, convenient, efficient, financially sound, environmentally sensitive and integrated multimodal transportation system which meets current and future demands.

Multimodal System

Intent TR 1.1. – Multimodal System Definition

The City defines its multimodal system to include roadways, bicycle, pedestrian, and transit facilities as follows:

Strategy TR 1.1.1 – Roadway Classifications

The City shall use the Federal Functional Classification System used by the Florida Department of Transportation (FDOT) and established by the Federal Highway Administration (FHWA). Roadway classifications are generally defined as follows:

Principal Arterials – Interstates are limited access, divided highways that offer high levels of mobility to link major urban areas across the nation.

Principal Arterials – Freeways and Expressways look similar to interstates and are controlled access facilities with a limited number of at-grade separated intersections providing for interregional and/or interstate travel at high operating speeds. Typically, expressways accommodate high volumes of traffic and abutting land uses are not directly served by them.

Principal Arterials – Other facilitate relatively long trip lengths at moderate to high operating speeds with somewhat limited access to adjacent properties. Principal arterials generally serve major centers of activity in urban areas and have the highest traffic volume corridors.

Minor Arterials provide shorter trip lengths than principal arterials and generally interconnect with and augment principal arterial routes at moderate operating speeds, allowing somewhat greater access to adjacent properties than principal arterials.

Major Collectors collect and distribute significant amounts of traffic between arterials, minor collectors and local roads at moderate to low operating speeds. Major collectors provide more accessibility to adjacent properties than arterials.

Minor Collectors gather and distribute moderate amounts of traffic between arterials, major collectors, and local roads at relatively low operating speeds with greater accessibility than major collectors.

Local Roads generally provide access to abutting properties. Local roads possess relatively low traffic volumes, operating speeds and trip lengths, and minimal through traffic movements. When high traffic volumes compromise a local road's ability to accommodate pedestrian and bicycle traffic, the road should be considered for designation as a significant local road.

Significant Local Roads (City Designation) are local roads that provide a limited mobility function. They serve the accessibility role of local roads but have traffic characteristics and a

collection/distribution function of low volume collector roads. Typically, the roadways are residential subdivision streets that are characterized by higher volumes than local roads. Traffic volumes are high enough that traffic calming, traffic abatement, or additional or enhanced pedestrian and bicycle amenities may be needed to ensure the road can serve its local road function. (Note: The City shall ensure that necessary roadway data for these designations are collected.)

The City has identified the following roads as significant local roads:

- Ridgewood Avenue
- Lucaya Avenue
- Seaboard Avenue
- Nokomis Avenue
- Harbor Drive, South
- Park Boulevard
- The Esplanade
- Tarpon Center Drive
- Airport Avenue
- Beach Road (Segment between Harbor Drive and Airport Avenue)

Figure TR-1 illustrates the functional classification for roadways in the City (as shown in FDOT's RCI Handbook, chapter 7).

Strategy TR 1.1.2 – Pedestrian Facility Classifications

Pedestrian facilities include sidewalks and trails. The assessment of pedestrian facilities is related to the roadway functional classification, as further described in Strategy TR 1.2.3.

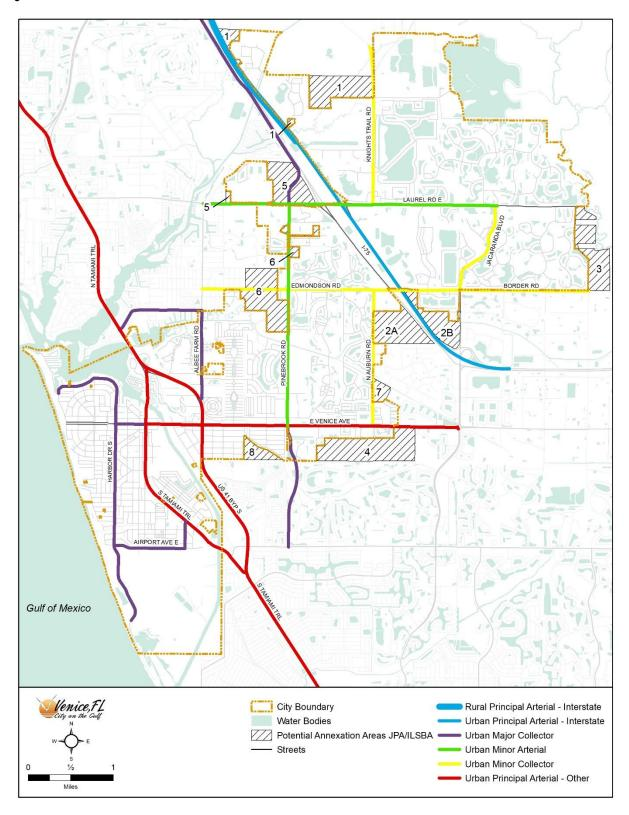
Strategy TR 1.1.3 – Bicycle Facility Classifications

Bicycle facilities include bicycle lanes, paved shoulders, sharrows (roads striped to indicate a shared lane environment for bicycles and automobiles), and trails. The assessment of bicycle facilities is related to the roadway functional classification, as further described in Strategy TR 1.2.4.

Strategy TR 1.1.4 – Transit Facility Classifications

Transit facilities currently include fixed-route and on-demand services that are operated by Sarasota County. A reevaluation of transit service in the city may be necessary in the future.

Figure TR-1: Functional Classification



Service Standards

Intent TR 1.2 - Service Standards

The City desires to provide a safe, effective, environmentally sensitive, financially sound, and integrated multimodal transportation system using applicable service standards.

Strategy TR 1.2.1 – Roadway Level of Service Standards – Defined

Level of service (LOS) is defined as a qualitative measure describing operational conditions within a stream of traffic and the perception of those conditions by motorists and passengers. A LOS category generally describes these conditions in terms of speed and travel time, freedom to maneuver, traffic interruptions, comfort and convenience, and safety. Six levels of service have been defined, with LOS A representing the best operating conditions and LOS F representing the worst. Operating conditions defined under these levels of service are as follows (Highway Capacity Manual 2010, Transportation Research Board):

- **LOS A:** Motorists are unaffected by the presence of others in the stream of traffic. Freedom to select desired speeds and to maneuver within the stream of traffic is extremely high. The general level of comfort and convenience is excellent.
- **LOS B:** Freedom to select desired speeds is relatively unaffected, but there is a reduction in the freedom to maneuver within the stream of traffic. The level of comfort and convenience is less, because the presence of others in the stream of traffic begins to affect individual motorist behavior.
- **LOS C:** Motorists become significantly affected by the interactions with others within the stream of traffic. The selection of speed is affected, and maneuvering within the stream of traffic requires substantial effort on the part of the motorist. Comfort and convenience decline noticeably at this level.
- **LOS D:** Speed and freedom to maneuver are severely restricted, and a poor level of comfort and convenience is experienced by the motorist. Small increases in traffic will generally cause operational problems at this level.
- **LOS E:** Operating conditions are at or near capacity. All speeds are significantly reduced. Freedom to maneuver is difficult. Comfort and convenience is extremely poor, and motorist frustration is generally high.
- **LOS F:** Operating conditions at this level are forced or have broken down. This condition exists wherever the amount of traffic approaching a point exceeds the amount that can traverse the point. Queues typically form at such locations. Operations are characterized by stop and go waves; vehicles may proceed at reasonable speeds for short distances, and then be required to stop in a cyclical fashion. Comfort and convenience are extremely poor, and frustration is high.

Strategy TR 1.2.2 - Roadway Level of Service Standards

The City shall adopt and seek to maintain a LOS standard of "D" for peak hour conditions for all roadways within the City, which is the accepted LOS for urban areas. The City, through the Land Development Code and review process, will establish analysis and review criteria. Roadways unable to obtain the adopted LOS due to environmental constraints, or those not financially feasible, will be identified as constrained or backlogged roadways.

For informational purposes, the existing roadway LOS is identified in Figure TR-2, compiled from Sarasota County data. The most recent data table is available annually through the Sarasota County Transportation Planning Division.

Strategy TR 1.2.2.a – Comprehensive Plan Amendments

All proposed comprehensive plan amendments shall meet the current statutory requirements, including but not limited to F.S. 163.3177. Proposed amendments to the Future Land Use Element and/or Map shall include a transportation analysis of three planning periods: 1) existing conditions, 2) the first 5-year period occurring after the amendment's adoption, and 3) year 2040. The analysis shall identify existing and projected levels of service with the proposed amendment. Projects necessary to ensure that the City's adopted level of service standards are achieved and maintained for the 5-year period and through 2040 must be identified as either funded or unfunded. The City shall consider the impacts to the adopted level of service standards when considering any proposed comprehensive plan amendment.

Strategy TR 1.2.3 - Pedestrian Level of Service Standards

The City shall adopt and seek to maintain a pedestrian LOS standard of "D" along all roadways within the City. Pedestrian LOS shall be established as below:

Table TR-1: Pedestrian Level of Service Thresholds

Functional Classification	Sidewalk Coverage LOS C	Sidewalk Coverage LOS D	Sidewalk Coverage LOS E	
Arterials and Collectors	85% to 100%	50% to 84%	0% to 49%	
Local Roadways	50% to 100%	0% to 49%	n/a	

The pedestrian LOS is illustrated in Figure TR-3.

Strategy TR 1.2.4 – Bicycle Level of Service Standards

The City shall adopt and seek to maintain a bicycle LOS standard of "D" along all roadways within the City. Bicycle LOS shall be established as below:

Table TR-2: Bicycle Level of Service Thresholds

Functional Classification	Paved Shoulder/Bicycle Lane/Sharrow Coverage LOS C*	Paved Shoulder/Bicycle Lane/Sharrow Coverage LOS D*	Paved Shoulder/Bicycle Lane/Sharrow Coverage LOS E*	
Arterials and Collectors	85% to 100%	50% to 84%	0% to 49%	
Local Roadways	50% to 100%	0% to 49%	n/a	

^{*} Coverage can include bicycle facility on parallel roadway.

The bicycle LOS is illustrated in Figure TR-4.

Figure TR-2: Existing Roadway Level of Service

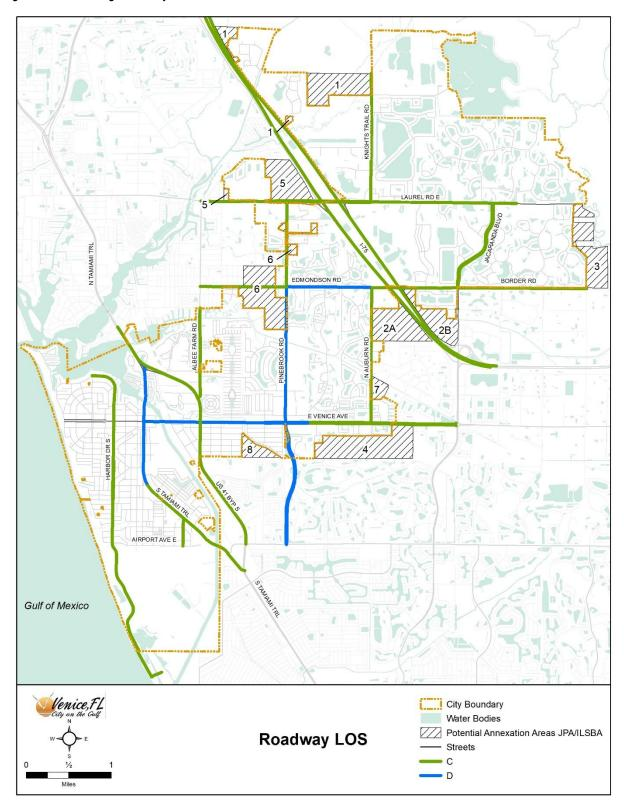


Figure TR-3: Existing Pedestrian Level of Service

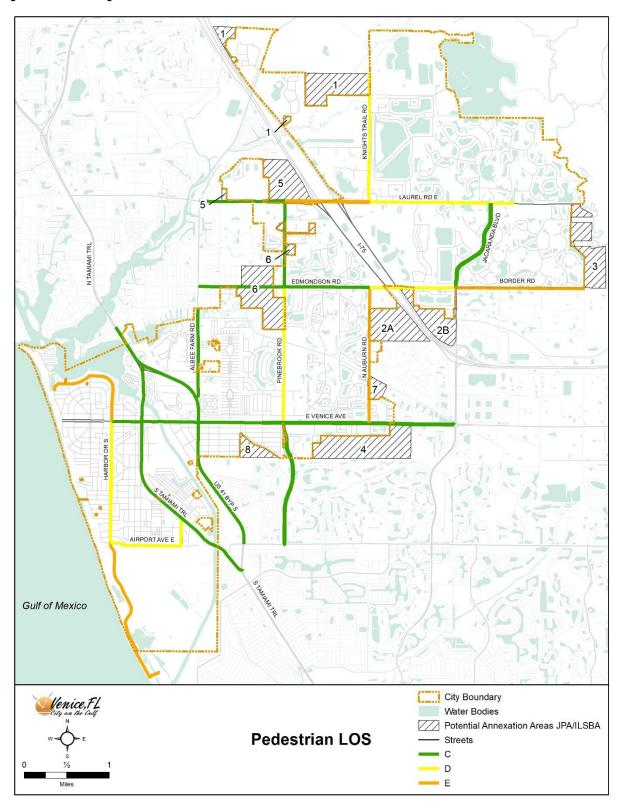
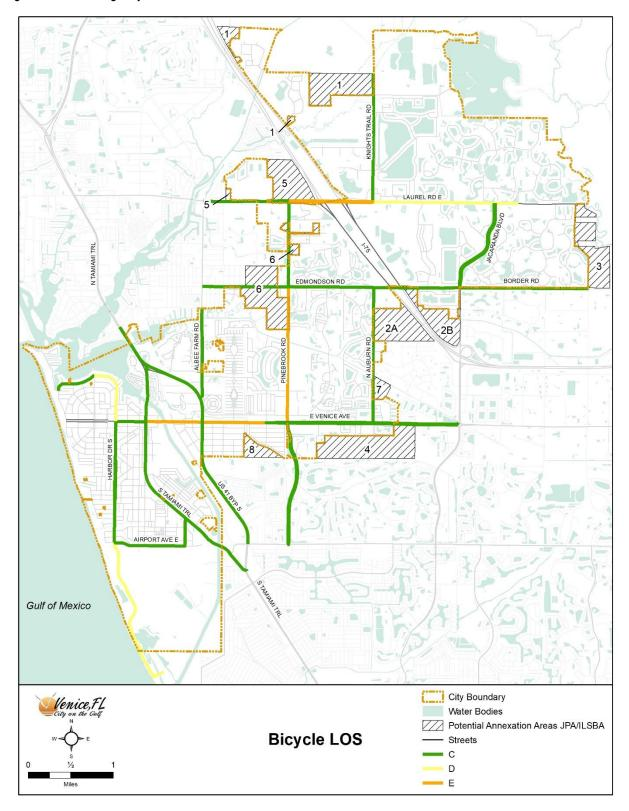


Figure TR-4: Existing Bicycle Level of Service



Strategy TR 1.2.5 – Transit Level of Service Standards

The City shall adopt and seek to maintain a transit LOS standard of "D" along all roadways served by transit within the City. Transit LOS shall be established as below:

Table TR-3: Transit Level of Service Thresholds, Transit Vehicles in Peak Hour in Peak Direction

Sidewalk Coverage	LOS B	LOS C	LOS D	LOS E	
0% to 84%	> 5	> 4	> 3	> 2	
85% to 100%	> 4	> 3	> 2	> 1	

Complete Streets

Intent TR 1.3 – Complete Streets

The multimodal transportation system shall enable City residents the opportunity to live and travel utilizing an integrated, intermodal transportation system based on complete streets design principles as well as the latest technological innovations and trends including sharing of vehicles, alternative energy source vehicles, micromobility, low speed vehicles, and bicycles. Not all complete streets are on primary streets and not all primary streets are complete streets.

Strategy TR 1.3.1 – Complete Streets – Established

The City shall establish and implement complete streets to simultaneously accommodate users (pedestrians, bicyclists, transit riders, and motorists) of all ages and abilities, improve public health and safety, active mobility, and environmental quality.

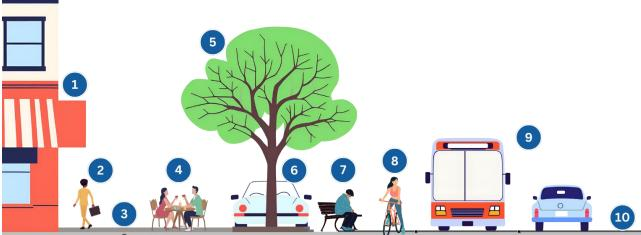
Complete Streets elements are understood to include, but are not limited to, the following:

- Bike Lanes
- Buffered Bike Lanes
- Neighborhood Greenway
- Multi-Use Trails/Shared Use Paths
- Cycle Tracks
- Good Sidewalk Design
- Crosswalks
- Interactive Flashing Beacon
- Pedestrian Hybrid Beacon
- Curb Extensions/Bulb-outs
- Median Islands/Refuges
- Lighting
- On-Street Parking
- Shading/Trees
- Bus Shelters
- Road Diets

Figure TR-5 provides examples of possible complete streets components.

Figure TR-5: Examples of Complete Street Components (for illustrative purposes only)





- 1 Buildings oriented to the street
- 2 Safe and comfortable walkways and pedestrian crossings
- 3 Energy efficient utility and service coordination
- 4 Designs and furnishings support active streetsides
- 5 Street trees and plantings provide shade and cooling
- 6 Appropriate amounts of parking
- 7 Well-designed transit stops with convenient service
- 8 Bike lanes and paths give safe options to cyclists
- **9** Safe and efficient traffic flow
- 10 Well-maintained road and sidewalk surfaces

Strategy TR 1.3.2 – Planned Developments

The City shall update and maintain provisions in the Land Development Code to require planned developments to provide bicycle and pedestrian facilities in their plans.

Strategy TR 1.3.3 – New Roadway Construction

The City shall maintain provisions in the Land Development Code so all new construction and reconstruction of collector and arterial roadways shall provide safe pedestrian and bicycle mobility. New construction or reconstruction should facilitate pedestrian connections through sidewalks and other pedestrian facilities between private property and right-of-way, prioritizing projects that will enhance connectivity to existing facilities. Where feasible, Crime Prevention Through Environmental Design (CPTED) standards to ensure pedestrian safety should be applied.

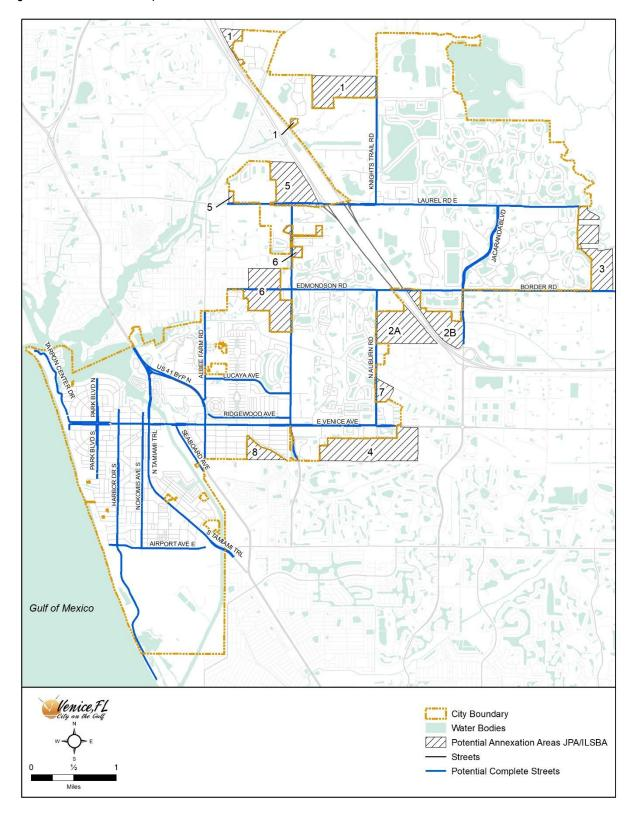
Strategy TR 1.3.4 – Complete Street Segments by Neighborhood

The City shall design multimodal transportation improvements in a context sensitive manner and incorporate appropriate complete street principles based upon the location of the improvement within the community. Specific complete streets elements to be included on a particular street segment shall be subject to further analysis and approval on a segment by segment basis. Table TR-4 includes a list of streets organized by Neighborhood, which have been identified as potential candidates for complete streets principles; Figure TR-6 illustrates the location of the potential Complete Streets.

Table TR-4: Possible Complete Street Segments by Neighborhood

Streets	Island	Gateway	Venice Avenue	Pinebrook	Laurel Road	Northeast	Knights Trail
US 41 Tamiami Trail	Χ	Χ					
W. Venice Avenue	Χ						
Harbor Drive	Χ						
Park Boulevard	Χ						
Nokomis Avenue	Χ						
Palermo Place	Χ						
Airport Avenue	Χ						
US 41 Bypass		Χ					
E. Venice Avenue		Χ	Χ				
Pinebrook Road			Χ	X	Χ		
Edmondson Road				X			
Auburn Road			Χ	X			
Albee Farm Road		Χ		X	Χ		
Seaboard Avenue		Χ					
Laurel Road						X	
The Esplanade /	Х						
Tarpon Center Drive	^						
Lucaya Avenue				X			
Ridgewood Avenue			Χ				
Honore Avenue					Χ		
Beach Road	Χ						
Border Road						X	
Jacaranda Boulevard						X	
Knights Trail Road					Χ		Χ

Figure TR-6: Possible Complete Streets



Multimodal System Operations

Intent TR 1.4 – Multimodal System Operations

The City will ensure the transportation system addresses the community's development needs, service standards, and financial capabilities.

Strategy TR 1.4.1 - Management Strategies

The City will utilize management strategies to improve its multimodal system and such efforts should be coordinated with the Sarasota County, FDOT, and the MPO Long Range Transportation Plan (LRTP). These efforts include:

- A. Coordination of cross jurisdiction and different facility type projects (i.e. road improvements with streetscape, stormwater, and utility enhancements)
- B. Implementation of advanced traffic management systems (ATMS)
- C. Ensure safety considerations in the siting and design of roadways

Strategy TR 1.4.2 – Multimodal Planning

The City will maintain an inventory of facilities conditions and needs through the annual update to the Capital Improvement Schedule (CIS). Such efforts should be coordinated with the MPO LRTP and should keep up with the following information:

- A. Roadway number of lanes, functional classification and jurisdiction
- B. Roadway LOS
- C. Pedestrian LOS
- D. Bicycle LOS
- E. Transit LOS

Strategy TR 1.4.3 – Long-Range Multimodal Planning

The City shall in coordination with the Land Development Code and development review processes, require large scale comprehensive plan amendment petitions to prepare a short term (5-years) and long term (10-years) transportation analysis. The City shall evaluate such analysis according to the following concerns:

- A. Access management, right-of-way acquisition, and capital improvement programming
- B. Vision, Intent and Strategies established in the City of Venice and Sarasota County Transportation and Infrastructure Elements.
- C. The provision of an updated transportation timeline for any planned improvements or construction identified therein by the developer.

Mobility Development Coordination

Intent TR 1.5 – Mobility Development Coordination

The City understands the necessity to coordinate transportation facility and infrastructure needs with development demands to minimize the negative impacts to existing or proposed roadways within the City and its natural environment.

Strategy TR 1.5.1 – Mobility Plan and Mobility Fee

The City shall coordinate with Sarasota County to establish a mobility plan to assess development an appropriate fee that will provide mobility for and mitigate its impact to the multimodal transportation system.

Strategy TR 1.5.2 – Mobility Development Coordination

The City through the Land Development Code and review process shall ensure that new developments analyze their future mobility impacts on the transportation system. Considerations shall include:

- A. Minimize or mitigate impacts of proposed developments on roadway operations
- B. Promote accessibility between and within development areas, such as; activity centers/multimodal hubs and neighborhoods
- C. Accommodate pedestrians, bicyclists, transit riders, and motorists through complete streets design principles
- D. Address safety issues for all modes of travel

Strategy TR 1.5.3 – Developer Improvements for Safe and Adequate Access

Consistent with the Infrastructure Element, the City shall utilize developer agreements to ensure new development, infill, and redevelopment projects provide safe and adequate access to the development. Agreements shall be utilized to acquire and expand existing and new transportation facilities including:

- A. Street lighting
- B. Right-of-way needs
- C. Roadways and bridges
- D. Intersection or roadway improvements
- E. Traffic signal improvements
- F. Contribution to roadway needs
- G. Bus shelters
- H. Alternative transportation modes (trolley, water taxi, etc.)

Strategy TR 1.5.4 – Mobility for Aging Population

The City will consider the needs of its aging and disabled populations to enable the mobility of residents of all abilities and encourage aging-in-place. Such mobility improvements include longer pedestrian crossing times, wider sidewalks, off-road paths for electric scooters (i.e., wheelchairs), or neighborhood electric vehicles, and approaches.

Strategy TR 1.5.5 – Siting Considerations

The City shall utilize the following criteria to establish appropriate locations for all new transportation infrastructure systems and facilities:

A. Land uses in surrounding area

- B. Vehicle trips per day
- C. Congestion constraints
- D. Funding
- E. Right-of-way availability
- F. Safety of people using all modes of transportation

Strategy TR 1.5.6 – Accessory Facility Standards

The City shall utilize the Land Development Code and review process to determine accessory transportation needs including:

- A. Parking
- B. Right-of-ways
- C. Streetscape
- D. Street trees and landscaping
- E. Stormwater systems
- F. Utility infrastructure

Strategy TR 1.5.7 – Buffering and Landscaping Considerations

The City shall utilize the Land Development Code and review process to buffer residential areas from major transportation systems (Freeway and Arterial roadway classifications). Criteria include:

- A. Visual appeal of roads, bus shelters, and other facilities to the surrounding area
- B. Potential noise, unattractive views, and nuisance issues associated with the roadway
- C. Florida friendly landscaping practices such as use of native vegetation materials

Strategy TR 1.5.8 – Environmental Impacts

The City shall utilize the Land Development Code and development review process to minimize transportation infrastructure impacts on the environment by addressing the following concerns:

- A. Stormwater runoff and flooding
- B. Extensive impervious surface areas
- C. Habitat fragmentation (wildlife connectivity)
- D. Preservation of existing shade trees
- E. Minimizing fossil fuel consumption and impacts on air quality

Airport Operations and Facilities

Intent TR 1.6 - Airport Operations and Facilities

The City will continue to operate and maintain the Venice Municipal Airport as a general aviation facility in accordance with Federal Aviation Administration (FAA) and FDOT standards and requirements.

Strategy TR 1.6.1 – Airport Area Development Coordination

The City shall utilize the findings and recommendations within the Venice Municipal Airport Master Plan so developments in the airport property and vicinity meet local, state, and federal airport regulations for land use and zoning compatibility.

Strategy TR 1.6.2 – Federal and State Aviation Standards

The City shall coordinate and comply with the Airport Master Plan as well as all applicable federal, state, and local aviation standards and requirements for airport operations, maintenance, and development.

Strategy TR 1.6.3 – Airport Noise

The City shall consider methods of reducing airport noise in compliance with FAA regulations.

Section III – ELEMENTS: OPEN SPACE FUNCTIONAL (Parks, Public Spaces) AND CONSERVATION (Coastal Management, Environment)

Open Space is a broad-based Element that encompasses the City's public spaces, recreational areas, conservation areas, natural resources, and protected species and habitats. Open Space also addresses the City's Coastal Management and Coastal High Hazard Areas (CHHA). This Element also includes provisions for the coordination of open spaces necessary to create and maintain local and regional systems. The City has defined open space as either functional or conservation. It is important to acknowledge there may be areas of the City that provide both functional and conservation open space activities (e.g. walking trails around water retention facilities). Those areas are further identified through the Land Development Code.

Vision OS 1 - The City of Venice shall effectively preserve, protect, maintain, manage and use open space.

Functional Open Space

Intent OS 1.1 - Functional Open Space

The City shall use its Functional Open Space to provide parks and recreational opportunities for its residents and visitors.

Strategy OS 1.1.1 - Functional Open Space - Examples

Functional open space includes parks (active and passive), outdoor areas not categorized as part of Conservation Open Space, golf courses, sports fields, playgrounds, public beaches, marinas, lakes, plazas, courtyards, trails, sport facilities, playgrounds, and other areas that meet the recreational, social, and leisure needs of the community.

Strategy OS 1.1.2 – Functional Open Space Level of Service (LOS)

The City's adopted LOS Standard is seven acres of functional open space for each 1,000-functional population. Functional population is defined to include both full-time resident and seasonal-resident population. The Functional Open Space LOS shall be met with facilities open to the public without admission fee and open during the same primary operating hours as City parks. All new residential development shall provide the required amount of functional open space to maintain the adopted LOS standard.

Strategy OS 1.1.3 – Public Parks

The City shall manage its public parks based on the most recent Venice Parks Master Plan. The Parks Master Plan shall be consistent with the Functional Open Space LOS Standard and provide additional information including:

- 1. Identification and maintenance of existing facilities,
- 2. Development of new facilities, and
- 3. Criteria for the prioritization of funding for the acquisition, development and enhancement of public parks, with an emphasis on existing parks to facilitate projects to maintain adopted LOS standards for the Capital Improvement Schedule (CIS).

Strategy OS 1.1.4 – Planning Consistency

The City shall maintain consistency between the Comprehensive Plan and the Venice Parks Master

Plan to address specific components of the City's parks system.

Strategy OS 1.1.5 – Park and Public Space Connectivity

The City shall connect parks and public spaces through pedestrian/bike access ways including linear parks, sidewalks, bicycle lanes, trails, blueways (such as kayak trails), and greenways.

Strategy OS 1.1.6 – Universal Design

The City shall develop recreational facilities that are universally accessible to all residents. The City shall update existing facilities when new construction is planned, or when renovations are undertaken to be compliant with current City and federal accessibility regulations as they come into effect.

Strategy OS 1.1.7 – Funding

The City shall pursue grants, foundations, and other public/private funding sources for the development, expansion, and maintenance of park and public space resources.

Strategy OS 1.1.8 – Concurrency

The City shall continue to utilize the concurrency management system as provided within the Land Development Code to ensure the requirements for concurrency are met for parks and recreation facilities.

Conservation Open Space

Intent OS 1.2 - Conservation Open Space

The City shall use its Conservation Open Space to provide conserved open space for its residents and visitors.

Strategy OS 1.2.1 - Conservation Open Space - Defined

Conservation Open Space includes protected open spaces (wetland, wetland buffers, coastal and riverine habitats), preserves, native habitats including those of endangered or threatened species or species of special concern, wildlife corridors, rivers, lakes, and other surface waters, and aquifer recharge areas. Also included are natural lands owned and managed by the City, Sarasota County, the State (i.e. FDEP, SWFWMD), or a Federal Agency that do not qualify as Functional Open Space.

Conservation Open Spaces are envisioned to enhance the quality of the environment by preserving native vegetation that helps to reduce greenhouse gas/carbon emissions, positively impacting climate change. It is important to acknowledge there may be open spaces that provide both functional and conservation activities e.g. walking trails around water retention facilities.

Strategy OS 1.2.2 – Environmental Impact Mitigation

The City shall utilize the Land Development Code and review processes to ensure that development projects evaluate potential environmental impacts and provide mitigation for negative impacts. Development shall not adversely impact any threatened or endangered species or species of special concern without appropriate permitting and/or mitigation.

Wetlands

Intent OS 1.3 – Wetlands

The City shall implement strategies to protect its wetlands, wetland buffers, and aquifer recharge areas.

Strategy OS 1.3.1 – Wetland and Aquifer Recharge Areas Protection

The City shall protect its groundwater sources, particularly in wetland and aquifer recharge areas, through its Land Development Code and review processes by:

- Establishing site plan requirements to ensure developments evaluate natural drainage features, man-made drainage structures, and impact to wetland and aquifer recharge areas;
- 2. Requiring development to first avoid impact to wetlands and aquifer recharge areas;
- Requiring development to minimize impact and then mitigate for impacts to wetlands and aquifer recharge areas when impacts to wetlands and aquifer recharge areas are unavoidable;
- 4. Limiting activities/uses that are known to adversely impact such areas;
- 5. Restoring/mitigating wetlands in connection with new development;
- 6. Maintaining the natural flow of water within and through contiguous wetlands and water bodies:
- 7. Maintaining existing vegetation to serve as buffers to protect the function and values of the wetlands from the adverse impacts of adjacent development;
- 8. Requiring any wetland mitigation be based upon the most current state-approved methodology;
- Prohibiting the dredging, filling, or disturbing of wetlands and wetland habitats in any manner that diminishes their natural functions, unless appropriate mitigation practices are established in coordination with and approved by local, regional, state, and federal agencies; and
- 10. Coordinating with Sarasota County, Federal, and State review agencies on wetland designation, mitigation policies, and regulations.

Strategy OS 1.3.2 – Wetland Encroachments

The City shall require development to identify and delineate wetland boundaries with final wetland delineations to be reviewed and approved by the applicable federal and state review agencies.

Wetlands of 20 acres or more shall require structures to be located outside of wetlands and wetland buffers with limited exceptions. Such exceptions are applicable only when site characteristics are such that wetland impacts cannot be avoided; the impacts are limited to the minimum necessary to allow the permitted use of the property; the site development or use complies with federal and state review agencies for permitting and mitigation, and the land use designation on the property permits the development of a land use activity listed below:

- Residential lots of record existing on or before the adoption of the Comprehensive Plan which do not contain sufficient uplands to permit development of a residence without encroaching into wetlands may be developed with one residential dwelling,
- 2. Resource-based recreational facilities such as trails, boardwalks, piers, and boat ramps,
- 3. Private water-related facilities, such as boathouses, docks and bulkheads, and
- 4. Essential public services, access roads and appurtenant structures.

Native Habitats, Conservation Lands, and Natural Resources

Intent OS 1.4 – Native Habitats, Conservation Lands, and Natural Resources

The City recognizes the importance of its native lands and habitats and shall implement preservation strategies that protect native habitats, conserve environmental lands and natural resources, minimize environmental pollution, and increase public awareness of the harmful effects of non-native species.

Strategy OS 1.4.1 – Native Habitats Inventory and Assessment

The City will coordinate with Sarasota County to inventory and assess significant native habitat remaining within the City limits.

The City will also require development and redevelopment to determine the existence of any significant native habitats and such information will be added to the inventory.

Strategy OS 1.4.2 – Protection of Native Habitats and Natural Resources

The City shall protect significant native habitats through its Land Development Code and review process including the following:

- 1. Preserve existing native vegetation and natural areas including threatened native habitats.
- 2. Encourage development forms that provide protection of significant native habitats such as clustered development and alternative roadway designs (i.e., reduced rights-of-way),
- 3. Development shall first avoid impact to significant native habitats,
- 4. Mitigate adverse impacts whenever areas of native habitats are involved in the development of property,
- 5. Require development to first impact lower quality habitats and resources before impacts to higher quality habitats and resources are considered and used,
- 6. Native habitat shall be used whenever possible to fulfill open space requirements, and
- 7. Protect environmentally sensitive/significant areas (i.e., floodplain, watersheds, water recharge areas, etc.).

Strategy OS 1.4.3 – Endangered or Threatened Species

The City shall protect threatened or endangered native species by requiring that proposed new development and redevelopment (where applicable) be examined for location of Listed Species. The City, through its Land Development Code and review processes, will:

- 1. Coordinate with Sarasota County, Federal, and State agencies for the identification and protection of endangered and threatened species,
- Require applicants to consult with the appropriate agencies, to use recognized sampling techniques to identify listed species, and to provide documentation of such coordination and compliance prior to City approval to conduct any activities that could disturb listed species or their habitat,
 - a. If endangered or threatened species, or species of special concern are found, such species' habitat shall be identified on the proposed site plan and a plan for mitigation shall be discussed in the site plan narrative
 - b. Such information shall be addressed through the project staff report
- 3. Coordinate with Sarasota County Environmental Protection Programs including, but not limited to, those regarding preservation and or permitting requirements, and
- 4. Promote connectivity and minimize habitat fragmentation.

Strategy OS 1.4.4 – Non-Native Invasive Species

The City should prevent the spread of non-native invasive vegetation, wildlife, insects, and other species and protect the health and well-being of the native environment through:

- 1. Removal of existing non-native invasive species in coordination with City initiated work projects and replacement with native Florida plantspecies,
- 2. Prohibition of the use of non-native invasive species,
- At the time of development, require the developer to remove non-native invasive species through conditions of approval for the project area subject to the site and development review; property owners shall continue to prevent the existence of nonnative invasive species in perpetuity,
- Public awareness about the harmful impacts of non-native species into the environment, and
- 5. Regional, state, and federal partnerships on efforts to eradicate invasive species.

Strategy OS 1.4.5 – Floodplain and Flood prone areas

The City will not issue any development order which would permit unmitigated development in 100 year floodplains, as designated on Federal Emergency Management Agency Flood Insurance Rate Maps or adopted County flood studies, or on floodplain associated soils, defined as Soils of Coastal Islands, Soils of the Hammocks, Soils of Depressions and Sloughs, and Soils of the Floodplains that would adversely affect the function of the floodplains or that would degrade the water quality of water bodies associated with said floodplains in violation of any local, State, or federal regulation, including water quality regulations.

Unique Habitats

Intent OS 1.5 – Unique Habitats

The City recognizes the importance of its unique habitats and shall implement preservation strategies that protect and conserve their environments consistent with applicable laws and regulations

Strategy OS 1.5.1 – Marine Habitats

The City shall partner with local, regional, state, and federal marine environmental agencies to maintain or increase the amount of native marine habitats, particularly those located within the Coastal Planning Area by:

- 1. Maximizing retention and reestablishment of marine habitats,
- 2. Maintaining the City's natural shorelines,
- 3. Preventing the intrusion of invasive species which provide inferior habitat,
- 4. Protecting and mitigate mangrove habitats; priority shall be to protect mangrove habitats first, and
- 5. Providing water quality treatment to minimize runoff pollutants before they enter water bodies with the City.

Strategy OS 1.5.2 – Manatee Habitat Protection Zones

The City shall coordinate with Sarasota County, West Coast Inland Navigation District, and other state and federal agencies to ensure that areas of critical manatee habitat are posted and maintained as manatee protection zones pursuant to state law.

1. New and expanded motorized boating facilities shall not be in or adjacent to areas of significant manatee habitat.

New and expanded motorized boating facilities shall not adversely impact the manatee.

Strategy OS 1.5.3 – Sea Turtle Habitats

The City, through its Land Development Code, shall protect sensitive sea turtle habitats and coordinate with Sarasota County, and public and private environmental organizations to ensure:

- 1. Nests are identified, monitored, and protected,
- 2. Nest protection devices are installed and maintained,
- 3. Public is made aware of dangers to sea turtle nesting habitats through appropriate education programs, and
- 4. Directional and turtle friendly lighting is utilized during nesting season.

Strategy OS 1.5.4 – Beach and Dune Habitats

The City shall maintain, restore, and preserve the health of beach and dune natural habitats. Beach area projects should include continuing, maintaining, and expanding the City's efforts to:

- 1. Re-nourish beach areas and natural shore features,
- 2. Provide dune walkovers for pedestrian traffic,
- 3. Prohibit vehicular traffic on all beach areas,
- 4. Protect sea turtle habitats and nest monitoring, and
- 5. Restore and preserve the dune line by planting appropriate coastal vegetation.

Strategy OS 1.5.5 – Florida Scrub-Jay, Gopher Tortoise, and Other Sensitive Habitats

The City shall continue to coordinate with Sarasota County on the implementation of a county-wide Habitat Conservation Plan (HCP), including scrub-jay, gopher tortoise, and other sensitive habitats.

Open Space Corridors

Intent OS 1.6 – Open Space Corridors

The City shall maintain the requirements for open space corridors to facilitate the movement of people and wildlife.

Strategy OS 1.6.1 - Open Space Corridors - Defined

The City's open space corridors shall provide habitat for wildlife that are able to live within urban development areas and coexist with human populations.

Strategy OS 1.6.2 – Open Space Corridor System

Through the land development review process, the City shall continue to identify opportunities to:

- Create an interconnected open space corridor system that links existing open spaces, greenways, public right of ways, and trails including new open space corridors;
- 2. Provide connections from adjacent development to existing or planned open space corridors:
- 3. Connect parks and civic resources (i.e., Community Center);
- 4. Provide low-impact natural activities such as walking trails, benches, picnic areas, and canoe launches:
- 5. Connect the City and Sarasota County's open space corridors; and
- 6. Require that open space corridors minimize the fragmentation of significant wildlife

habitat. Corridors widths shall be defined based on their targeted habitat/species; however, are generally considered to be a minimum of 25 feet in width.

Strategy OS 1.6.3 – Open Space Crossings

The City shall require road construction, reconstruction or other similar improvements encroaching or crossing an open space corridor to incorporate crossing design features and provide for alternative roadway design standards.

Crossings shall be designed in accordance with the recommendations of the Florida Fish and Wildlife Conservation Commission.

Mining Considerations

Intent OS 1.7 – Mining Considerations

The City shall minimize potential negative activities and impacts from mining operations. Negative impacts shall include but not be limited to negative impacts on public health, welfare, and safety, and environmental preservation.

Strategy OS 1.7.1 – Mining Oversight

The City shall coordinate with local, regional, state, and federal mining regulatory agencies to ensure that new and existing mining operations meet all governmental requirements. Dust, noise, illumination, air and ground pollution (including ground water pollution), and truck/heavy equipment traffic should be minimized to avoid unnecessary impacts to the City and adjacent properties. Extreme well stimulation (fracking), injection wells, and wastewater sludge/pits, shall be prohibited.

Strategy OS 1.7.2 - Reclamation Plan

Prior to the approval of a mining plan or activity, the City shall require mining operations to prepare a reclamation plan that addresses the elimination or mitigation of post-mining environmental concerns to be implemented upon the discontinuation of mining activity. Such plans shall be incorporated into the development approval.

Coastal Management, Conservation, and Protection

Intent OS 1.8 – Coastal Waterway Priorities

The City will develop strategies in the Land Development Code for protecting and preserving marine/beach access, water-based facilities, and natural resources.

Strategy OS 1.8.1 – Natural Shoreline Systems

The City shall promote natural shoreline systems by utilizing the site and development process to:

- 1. Discourage the hardening of the Gulf of Mexico and other natural waterway shorelines; this would include requiring an environmental impact study and a special City Council variance for any seawall construction,
- 2. Encourage the softening of the shorelines, and
- 3. Promote the installation of native vegetation and removal of existing hardening structures.

Strategy OS 1.8.2 – Docks, Marinas, and Boat Ramps

The City shall require that public docks, marinas, and boat ramps be preserved and allowed where

appropriate.

Strategy OS 1.8.3 - Public Access to Waterfront Areas

The City shall encourage developers to provide public waterfront access adjacent to the waterfront. Such access may include walkways, bikeways, water taxis, canoeing/kayaking, public spaces, dining areas, and the like.

Strategy OS 1.8.4 – Conservation Easements

The City shall work with private property owners to implement conservation easements to protect sensitive natural resources such as mangroves, dune systems, and coastal tidal areas.

Strategy OS 1.8.5 – Florida Native Vegetation and Features

The City shall promote the use of native Florida vegetation and protection of natural features in coastal and waterfront development.

Strategy OS 1.8.6 – Publicly Owned Lands

The City shall identify opportunities to increase public ownership of the City's coastal and waterfront resources and to utilize such resources to improve the City's quality of life and community character and to preserve and protect natural resources and sensitive habitats.

Strategy OS 1.8.7 – Harbor Management Plan

The City shall consider developing and implementing a Harbor Management Plan to expand and enhance boating and protect marine resources in Roberts Bay and surrounding areas. The plan should address:

- 1. Navigation on the City's waterways,
- 2. Boating accessibility,
- 3. Improved boating facilities at Higel Park,
- 4. Roberts Bay mooring field,
- 5. Economic considerations of transient boaters,
- 6. Hurricane safe harbor, and
- 7. Identification, protection, and restoration of seagrass beds and marine ecosystems.

Strategy OS 1.8.8 - Boat Discharge

The City shall utilize the marine police patrol to prevent boats from discharging in City waterways to protect natural habitats and environmental conditions.

Strategy OS 1.8.9 – Fill and Dredging Activities

The City shall require that fill and dredging activities comply with all applicable local, state, and federal requirements.

Strategy OS 1.8.10 – Leadership in Energy and Environmental Design (LEED)

The City may consider pursuit of LEED certification for City facilities or for the city overall.

Coastal High Hazard Area (CHHA) Development

Intent OS 1.9 – Coastal High Hazard Area Development

The City aims to minimize the impact of natural hazards to the community by directing development away from coastal high hazard areas as defined by State Statute and in doing so, also address land use planning,

evacuation, and disaster preparedness within the community.

Strategy OS 1.9.1 – Coastal High Hazard Area

As identified in Strategy LU 3.1.3, the CHHA is hereby defined as the area below the elevation of the category 1 storm surge line as established by a Sea, Lake, and Overland Surges from Hurricanes (SLOSH) computerized storm surge model. The CHHA is identified on Figure OS 1. (Note: CHHA areas within the respective Neighborhoods are provided in the Neighborhood's Map Series.)

Strategy OS 1.9.2 – Public Infrastructure

- 1. The City shall limit public funds for infrastructure expenditures in the CHHA except as necessary to protect public health, welfare, and safety, and provide adequate evacuation in the event of an emergency including, but not limited to, the following:
 - a. Provide minimum LOS to existing and/or future development densities and intensities depicted in the Future Land Use Map,
 - b. Provide adequate evacuation in the event of an emergency, and
 - c. Restore and enhance natural resources common within the City.
- 2. The City will not accept operation and maintenance responsibility for private roads or facilities located within the CHHA.

Strategy OS 1.9.3 – Population

The City shall not increase densities or intensities in the CHHA beyond those depicted on the Future Land Use Map except for those areas determined to be legally non-conforming uses.

Strategy OS 1.9.4 – Coastal High Hazard Area Application

- 1. The following shall apply for purposes of evaluating applications for development within the City of Venice, specifically comprehensive plan land use amendments, map and text, and rezoning:
 - a. If 50 percent or more of a parcel of land is located within the Coastal High Hazard Area, then the entire parcel shall be considered within the Coastal High Hazard Area.
 - b. Isolated areas that are defined by the SLOSH model to be at higher elevations, and are surrounded by the CHHA or by the CHHA and a body of water, shall be considered within the CHHA.
 - c. For purposes of evaluating development proposals or site plans, if any portion of the proposed building footprint is in the CHHA, then the entire parcel shall be considered within the CHHA.

Strategy OS 1.9.5 – Coastal High Hazard Area Mitigation

The City of Venice shall continue to mitigate against the impacts of coastal hazards on human life and property by:

- 1. Directing population concentrations away from known CHHAs,
- 2. Establishing community neighborhood standards for coastal residential areas,
- 3. Participating in the National Flood Insurance Program (NFIP) Community Rating System (CRS), Sarasota County Unified Local Mitigation Strategy,
- 4. Administrating building and rebuilding regulations consistent with local, state, and federal regulations, and
- 5. Prohibiting beach sand dune alteration.

Strategy OS 1.9.6 – Coastal Area Developments

The City of Venice shall manage development of the City's coastal areas along the Gulf of Mexico, Roberts Bay, Intracoastal Waterway (ICW), and other waters by implementing the following coastal area development practices:

- 1. Restrictions on residential density and height for properties lying within the CHHA
- Use of the State's Coastal Construction Control Line (CCCL) and Mean High Water Line (MHWL) 50-Foot Setback, defined by Sections 161.052 and 161.053, F.S. and Chapter 62B-33, F.A.C., as the City's Land Development Code setback requirement for coastal properties;
- 3. Regulation of new buildings through the City building code, as well as local, state, and federal coastal construction regulations;
- 4. Ensuring public access to coastal areas;
- 5. Minimizing obstructions to views of coastal areas;
- 6. Administering coastal excavation permits in conjunction with the FDEP and other applicable agencies; and
- 7. Requiring construction standards to meet wind loads, wave loads, erosion impacts, and other structural forces.

Strategy OS 1.9.7 – Coastal Development Practices

The City shall utilize the Land Development Code and review processes to ensure that proposed coastal development projects minimize the influences of man-made structures, reduce the impacts of people, and, as possible, restore altered beach areas and dune systems to predevelopment conditions. Specifically, the City shall:

- Require new development and redevelopment in areas that are at high risk of flooding due to storm surge, high tide events, flash flood, stormwater runoff, and the related impacts of sea level rise, incorporate building design specifications, engineering solutions, site development techniques, and management practices that may reduce risk and losses due to flooding;
- Examine and evaluate potential best practices development and redevelopment principles, strategies, and engineering solutions that may result in the removal of coastal real property from flood zone designations established by the Federal Emergency Management Agency (FEMA);
- Require new development and redevelopment in areas with a high risk of flooding due to storm surge, high tide events, flash floods, stormwater runoff, and sea level rise, meet or exceed the flood-resistant construction requirements of the Florida Building Code and applicable flood plain management regulations set forth in 44 C.F.R. part 60;
- 4. Participate in the National Flood Insurance Program Community Rating System to achieve flood insurance premium discounts for City residents; and
- 5. Place a high priority on acquiring and/or preserving open space lands for purposes of recreation, habitat protection and enhancement, flood hazard management, public safety, and water resources protection.

Strategy OS 1.9.8 – Coastal Setbacks and Coastal High Hazard Areas

The City shall reduce the impact of natural events by enforcing the gulf-front Gulf Beach Setback Line (GBSL) and the CHHA.

Strategy OS 1.9.9 – Post-Disaster Redevelopment Plan

The City shall coordinate with Sarasota County for post disaster redevelopment planning. The City

should develop a post-disaster recovery and redevelopment plan which minimizes or eliminates the future risk to human life, as well as public and private property from natural disasters. Priority shall be given to the following:

- Reestablishing public infrastructure service delivery first to those areas where it will serve the most people and/or to areas where there may be significant threats to health, safety, and welfare (e.g. contaminated potable water);
- Suspending local government development review/permitting fees and implementing abbreviated development review procedures to expedite rebuilding in accordance with state law and Florida Building Code;
- 3. Permitting the development of temporary, modular housing that meets City codes to serve displaced residents;
- 4. Opening public buildings and grounds to provide shelter for the homeless and distribution centers for goods and services; and
- 5. Permitting rebuilding of pre-existing, conforming uses back to their original densities/intensities and uses only if it is possible to meet current FEMA flood damage control regulations and Florida Building Code.

Strategy OS 1.9.10 - Hurricane Shelter Space

The City shall coordinate with Sarasota County, Southwest Florida Regional Planning Council and other communities to identify hurricane shelter space. The City may coordinate with Sarasota County for a potential shelter in Venice.

Figure OS-1: Coastal High Hazard Area

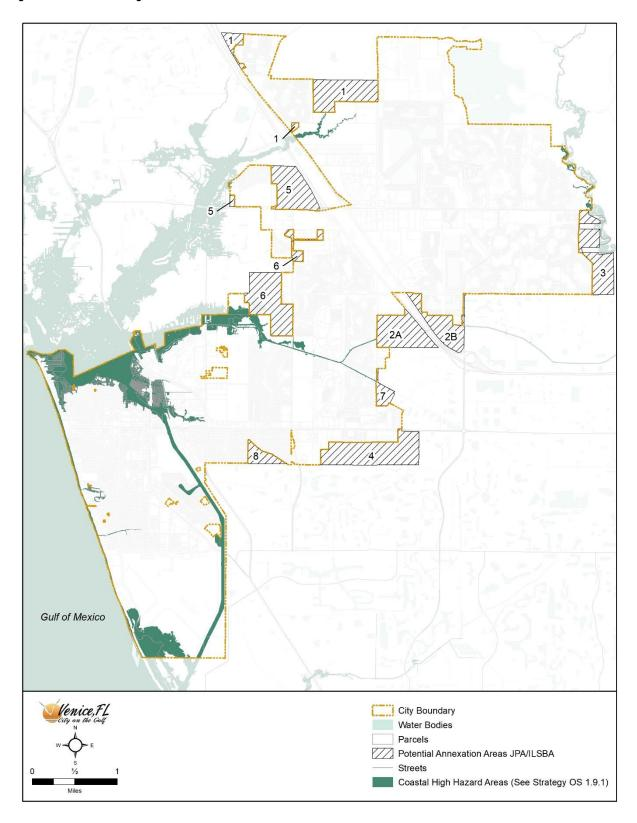
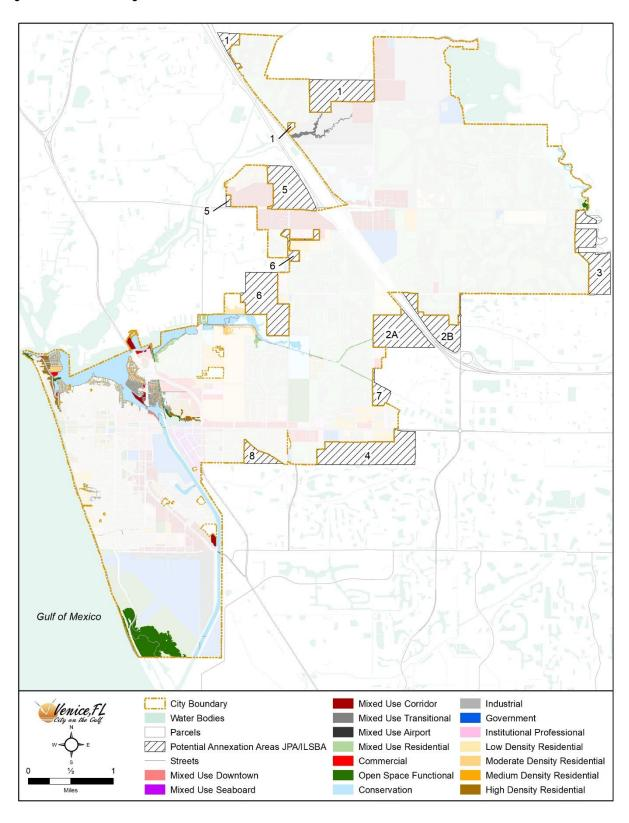


Figure OS-2: Coastal High Hazard Area with Future Land Use



Conservation Design and Development Considerations

Intent OS 1.10 – Conservation Design and Development Considerations

The City will continue to apply design and development strategies in the City's Land Development Code and review processes that reduce the negative effects of development on water, energy, natural resources, global, and climate impact.

Strategy OS 1.10.1 – Land Development Code Considerations

The Land Development Code and review processes will include the following conservation design and development considerations:

- Green Building Strategies;
- 2. Tree resources;
- 3. Landscaping;
- 4. Low impact site and development practices;
- 5. Water and groundwater resource protection and conservation;
- 6. Natural drainage channel protection;
- 7. Location, control, and monitoring of pollutants and hazardous substances;
- 8. Runoff filtration and treatment; and
- 9. Impervious surfaces.

Intergovernmental Coordination (the following is provided consistent with Chapter 163.3177(4)(a) and (h)(1))

Intent OS 1.11 – Interagency Coordination

The City shall utilize intergovernmental partnerships to expand the City's ability to protect, enhance, and maintain its open spaces and natural resources including coastal areas and those areas included in this Element. This coordination extends to the siting, land acquisition, co-location, programming design, and construction opportunities of functional and conservation open spaces.

Strategy OS 1.11.1 – Coordinated Management

The City will continue to coordinate with Sarasota County on interlocal agreements concerning the operation and maintenance of new parks and preservation of sensitive habitats within the City.

Strategy OS 1.11.2 – Coordinated Functional Open Space Development

The City shall coordinate with Sarasota County to ensure that functional open spaces including parks and recreational facilities are available and maintained to accommodate the City's growth and demand for parks and public spaces consistent with the City of Venice Parks Master Plan and the Sarasota County Parks Master Plan.

Strategy OS 1.11.3 – Shared Facilities Cooperative Agreements

The City shall continue to develop cooperative agreements with private developments, recreational organizations, and other county-based organizations for the use, promotion, and maintenance of parks and recreation facilities by the community-at-large.

Strategy OS 1.11.4 – Resource Co-location

The City shall coordinate with local, regional, and state organizations, including the Sarasota

School Board on the collocation, siting, and design of compatible public resources, including Functional and Conservation Open Spaces.

Strategy OS 1.11.5 – Regional Linear Park System

The City shall participate with local, regional, and state organizations in the development and maintenance of a regional linear park system that includes trails, bikeways, footpaths, blueways (such as kayak trails), and sidewalks. The City shall coordinate such efforts with the Sarasota County Master Trail Program and the Venice Parks System Master Plan.

Strategy OS 1.11.6 – Resource Funding

The City shall continue to pursue funding from county, regional, state, or federal sources to maintain the marine areas of the City. Specific areas in need of funding include:

- Beach re-nourishment.
- 2. Revegetation of the dune system,
- 3. Outfall maintenance,
- 4. Acquisition of potential sites for public coastal and waterfront access, and
- Marine facilities.

Strategy OS 1.11.7 – Myakka River Coordination

The City will participate as a member of the Myakka River Management Coordinating Council to address issues related to the Myakka River Area, per the Myakka River Wild and Scenic Designation and Preservation Act, Section 258.501, F.S.

Strategy OS 1.11.8 – Air Quality

The City shall support all local, state, and federal efforts to maintain a comprehensive air quality monitoring and analysis program including the U.S. Conference of Mayor's Climate Protection Agreement and Florida's Energy and Climate Change Action Plan.

Strategy OS 1.11.9 – Emergency Water Conservation

The City shall continue to implement emergency water conservation practices in accordance with the SWFWMD. Such directives include the implementation of water management plans and emergency conservation including those identified within the City of Venice Water Supply Work Plan.

Strategy OS 1.11.10 – Estuarine Environment

The City shall continue to coordinate with the local, regional, state, and federal entities for the protection of the estuarine environment and water quality.

Strategy OS 1.11.11 – National Estuary Program Partnerships

The City will continue to coordinate with the Sarasota Bay National Estuary Program and the Charlotte Harbor National Estuary Program on the development and implementation of regional environmental water policies and programs.

Strategy OS 1.11.12 – Boating Use Coordination

The City will continue to coordinate the boating use of Venice's waterways with local, regional, state, and federal entities. Issues to be addressed include:

- 1. Implementation of navigational systems,
- 2. Maintenance and enforcement of manatee protectionzones,

- 3. Enforcement of no wake areas, and
- 4. Public safety and boating laws.

Strategy OS 1.11.13 – Red Tide Mitigation

The City shall coordinate with local, regional, and State organizations to reduce red tide impacts on coastal communities. Such organizations include Sarasota County, the Florida Department of Health, and other public and private agencies.

Strategy OS 1.11.14 – JPA/ILSBA Planning Areas

The City shall continue to review and implement the environmental standards set forth in the Joint Planning and Interlocal Service Boundary Agreement (JPA/ILSBA) between the City of Venice and Sarasota County.

Section III - ELEMENTS: HOUSING

The housing element is a key component in the City's Comprehensive Plan that helps ensure the City has a variety of housing types and price ranges to meet the demand for current and anticipated future residents. Areas of special emphasis include special needs housing, alternative construction housing (mobile homes, manufactured homes, modular homes, container homes, non-traditional size homes – "tiny houses"), and historic housing. A special challenge for the City is to provide housing that addresses the critical need for affordable, community and workforce housing. This element also provides guidance for handling substandard dwelling conditions, and coordination with Federal, State, and local governments as well as public/private partnerships.

Vision HG 1 – The City will support opportunities to meet its diverse residential needs by providing a wide array of housing options.

Intent HG 1.1 – Housing Options

The City will promote a range of housing options to ensure residents and potential residents can select housing that reflects their preferences, economic circumstances, seasonal status, and special housing needs including age-friendly housing.

Strategy HG 1.1.1 – Housing Characteristics

The City will utilize the Land Development Code and review processes to promote housing diversity by ensuring new development and redevelopment evaluate the following issues:

- A. Identity and character of the area and surrounding properties,
- B. Housing style and ownership,
- C. Housing type (multi-family and single-family),
- D. Community population (income and age), and
- E. Housing pricing

Strategy HG 1.1.2 – Zoning Code Compliance

The City shall facilitate the maintenance, redevelopment, and quality of housing units within the City through conservation, rehabilitation, education, compliance, and enforcement of zoning regulations and building code standards including the provisions to upgrade substandard housing.

Strategy HG 1.1.3 – Housing Rehabilitation and Demolition

The City shall require demolition or rehabilitation of unsound housing which poses a threat to the safety and welfare of the community if corrective measures, as prescribed in city and state codes and standards, are not taken by the property owner.

Intent HG 1.2 – Housing in Mixed Use Land Use Districts

The City will utilize the mixed use land use designations to promote increased housing options and community livability by intermixing residential and non-residential uses.

Strategy HG 1.2.1 – Mixed Use Housing Collaboration

The City will collaborate with major employers and developers to identify and promote live-near-work housing.

Alternative Construction

Intent HG 1.3 – Alternative Construction

The City of Venice supports the use of mobile, manufactured, modular, and alternative construction homes as a form of housing that can be more affordable to a broader range of people than traditional site-built homes and add to the variety of available housing options.

Strategy HG 1.3.1 – Mobile/Manufactured Housing Safety

The City will encourage the replacement of older existing manufactured or mobile homes with new manufactured homes that meet or exceed current hurricane requirements as defined by the City's Land Development Code, Building Codes and applicable ordinances.

Strategy HG 1.3.2 – Replacement and Redesign

The City shall utilize the Land Development Code update to establish standards for the replacement and/or redesign of existing mobile home/manufactured home communities while maintaining existing residential density allowances and bulk development standards.

Strategy HG 1.3.3 – Conversion to Different Land Use

The City shall review its Land Development Regulations to address the appropriate requirements regarding the conversion of mobile home/manufactured home communities to a different housing type.

Special Needs Housing

Intent HG 1.4 – Special Needs Housing

The City of Venice supports the provision of special needs housing and is committed to providing a range of safe and affordable housing options to address the City's special needs population.

Strategy HG 1.4.1 – Partnerships

The City shall partner with Sarasota County, other local governments, regional non-profit organizations, state and federal agencies/programs to address the City's special needs housing for:

- 1. Assisted living,
- 2. Foster care,
- 3. Displaced persons,
- 4. Homeless persons,
- 5. Mental health care,
- 6. Physical disability care,
- 7. Senior assistance, and
- 8. Group Homes.

Strategy HG 1.4.2 – Community Based Residential Alternatives

The City shall collaborate with existing community-based non-profit organizations, Sarasota County and state agencies (i.e., Department of Children and Family Services) on the provision of community residential alternatives for children and adults needing special care and services by ensuring:

- 1. Land use districts are available for the development of such housing opportunities,
- 2. Needed public infrastructure and facilities are located within the vicinity of lands

- approved for special needs housing, and
- 3. Federal and state equal housing opportunity requirements are met.

Strategy HG 1.4.3 – Safe and Accessible Housing Opportunities

The City shall utilize the Land Development Code and review processes to promote safe and accessible housing options for residents with special needs.

Strategy HG 1.4.4 – Displaced Persons

The City shall ensure displaced residents forced to relocate due to an act of government or natural disaster are provided safe and affordable replacement housing options by providing, but not limited to, the following:

- 1. Permit the development of temporary, modular housing that meets City codes to serve displaced residents;
- 2. Open public buildings and grounds to provide shelter for the homeless and distribution centers for goods and services,
- Suspend local government development review/permitting fees and implement abbreviated development review procedures to expedite rebuilding in accordance with State law and Florida Building Code, and
- 4. Permit rebuilding of pre-existing structures back to the original densities/intensities, height controls, and uses while meeting current FEMA flood damage control regulations and the Florida Building Code.

Attainable Housing

Intent HG 1.5 – Attainable Housing

The City shall ensure housing alternatives meet the diverse demands of the community. Special attention shall be provided to the needs of the following groups:

- 1. Fixed-income seniors and those on limited incomes,
- 2. Working families,
- 3. Entry level workforce,
- 4. Very Low to Moderate income families, and
- 5. Special needs groups (elderly, physically disabled, homeless, etc.).

Strategy HG 1.5.1 – Attainable Housing – Defined

The City will focus on providing incentives to facilitate housing that is attainable, typically defined as housing for which the costs do not exceed 30% of an individual or family annual income.

To determine whether a proposed project meets this definition, the City will use the Federal Housing and Urban Development Agency (HUD)'s data for the Sarasota-North Port-Bradenton Metropolitan Statistical Area. HUD calculates Area Median Income (AMI) annually, based on a family of four, and sets both fair market rents and income limits for various assistance programs. See HUD AMI online for most the recent data. Landowners interested in providing attainable housing can participate in funding programs with the Florida Housing Finance Corporation (FHFC), which uses HUD data to set its own income and rent limits.

Any project seeking to use a City incentive for attainable housing must demonstrate consistency with AMI limits set out in the applicable Strategies in the Comprehensive Plan. Unless the City provides direct financial incentives for affordable housing, no rent limits will be set directly by the City.

Strategy HG 1.5.2 – Targeted Attainable Housing Locations

The City has identified the MUD, MUC, MUS, MUT, and Moderate, Medium, and High Density future land use districts as appropriate for attainable housing development and redevelopment. The City encourages applicants providing attainable housing to consider sites in proximity to:

- 1. Major employment centers,
- 2. Transit corridors.
- 3. Urban trail systems,
- 4. Arterial and collector roadways,
- 5. Schools,
- 6. Health care facilities,
- 7. City owned properties,
- 8. Shops and services, and
- 9. Parks and public spaces including functional open spaces (i.e., recreation and community centers).

Strategy HG 1.5.3 – Attainable Housing Density Bonus and Other Incentives

The City has targeted specific land use districts for attainable housing. Table HG-1 identifies these land use districts and provides density bonuses by land use category and level of affordability. The density bonus shall be applied based on the proportion of attainable housing provided within the proposed development. This Strategy shall not be interpreted to provide a density bonus for any market rate housing.

For example, if 50 percent of the housing proposed meets the standards for the categories in Table HG-1, the density bonus could be applied to 50 percent of the project.

The City reserves a density bonus allocation of 500 dwelling units that may be applied during the planning horizon. Bonus units may be approved by the City Council upon recommendation by the Planning Commission at the time of rezoning and/or site plan/preliminary plat review. Any attainable housing bonus approved by the City shall count against the reserve. The City Council may modify the total allocation as part of a comprehensive plan amendment. Standards for the application of the reserve density, including the implementation, are provided in the Land Development Code.

Table HG-1: Attainable Housing – Maximum Density with Density Bonus

Density Bonus/ AMI	Moderate Density (RMF Only)	Medium Density	High Density	Mixed Use Downtown (MUD)	Mixed Use Seaboard (MUS)	Mixed Use Corridor (MUC)
Maximum Density without bonus (consistent with Strategies LU 1.2.3 and 1.2.9)	9	13	18	18	18	13
Up to 80% AMI	18	26	36	36	36	26
81%-120% AMI	15	20	27	27	27	20

The City, through its Land Development Code and review processes, shall develop additional incentives for projects determined to be attainable housing.

Strategy HG 1.5.4 – Maintaining Attainable Housing

The City shall require a long-term (minimum of 10 years) binding recorded commitment to maintain the project as a qualifying attainable housing project consistent with the approval. The City may require mechanisms such as the following to facilitate maintaining attainable housing projects:

- 1. Land trusts.
- 2. Nonprofit ownership,
- 3. Resident-owned cooperatives,
- 4. Employer assistance programs, and
- 5. Low cost financing assisted programs.

Intergovernmental Coordination (the following is provided consistent with F.S. 163.3177(4)(a) and (h)(1))

Consistent with FS 163.3177(6)(h)(1), the following intergovernmental coordination strategies are provided specific to Housing.

Intent HG 1.6 – Regional Housing Coordination

The City will continue to participate in the coordination of regional housing strategies with local, regional, state, and federal housing agencies and non-profit organizations.

Strategy HG 1.6.1 – Housing Inventory

The City will continue to participate in regional housing initiatives to inventory, monitor, and maintain the quality and quantity of the region's housing supply.

Strategy HG 1.6.2 – Housing Solutions

The City will continue to coordinate with Sarasota County, other local municipalities and private organizations on the development of a regional housing committee focused on resolving the complex economic, social, and development issues related to the region's housing needs.

Strategy HG 1.6.3 – Affordable Housing Funding Partnerships

At a minimum, the City shall coordinate with the Sarasota Office of Housing and Community Development, the Venice Housing Authority, and private organizations for cooperative funding partnerships. Options available for consideration shall include:

- 1. Development contributions,
- 2. State Housing Initiatives Partnership (SHIP) funds,
- Grants.
- 4. Community Development Block Grant (CDBG) funds,
- 5. HOME Investment Partnerships,
- 6. Emergency Solutions Grant,
- 7. Neighborhood Stabilization Grants,
- 8. National Housing Trust Fund (HTF), and
- 9. Public Private Partnerships including opportunities with non-profit organizations.

Strategy HG 1.6.4 – Management and Oversight of Housing Programs

The City shall coordinate with Sarasota County/Sarasota County Consortium on the implementation and delivery of state and federal public housing programs, grants, and other initiatives within the City of Venice. The City shall pursue involvement and representation in the Sarasota Consortium to administer applicable housing programs within the City.

Strategy HG 1.6.5 – Housing Education and Awareness Partnerships

The City shall coordinate with Sarasota County including the Office of Housing and Community Development, Venice Housing Authority, and other local and regional partnerships to inform the community about available housing programs and initiatives available to affordable housing.

Section III - ELEMENTS: INFRASTRUCTURE

The City has identified key components of infrastructure including public facilities, services, and utilities as well as staffing needed to provide these elements. The City shall focus on the location, quality, and integration of infrastructure with its surroundings, and how they are maintained. Infrastructure is often viewed as an anchor and stabilizing force in a community, providing necessary services to its residents.

The City understands the need to optimize available resources, reduce costs, and secure the capacity to support development and redevelopment efforts as well as maintain the service standards provided. In addition, it is important that the development, operation, and maintenance of these services and facilities be efficient, matching the City's needs with its financial and operational resources. This combined infrastructure element is intended to reinforce and progress the benefits of City investments in transit, parks, utilities, community centers, and other infrastructure within the community.

Vision IN 1 - The City will provide public infrastructure services that meet the needs of the current and future populations, taking into consideration the fiscal and physical challenges of climate change and sea level rise.

Community Services

Intent IN 1.1 - Community Services

The City will ensure that the community service needs are supported by its public facilities.

Strategy IN 1.1.1 – Community Service Integration

Through the Land Development Code and review process the City shall ensure that its infrastructure will be integrated into the community taking into consideration such things as historical and natural resources, neighborhood character and architecture, and transportation. Specific criteria shall include:

- A. Surrounding land uses;
- B. Neighborhood design standards;
- C. Neighborhood demographics (i.e. families with young children, active adults, and seniors);
- D. Proximity, co-location, and multi-purposing of facilities and properties;
- E. Timing of development;
- F. City demands and needs;
- G. Cost effectiveness of service delivery to site;
- H. Accessibility; and
- I. Functionality during emergency events including ability to access site and/or to utilize site as shelter space.

Strategy IN 1.1.2 – Government Designations

The City shall require that all public facilities and properties comply with the Land Development Code and review process.

Strategy IN 1.1.3 - Facility and Property Inventory

The City shall maintain an inventory of all public facilities and properties to ensure that structures are safe, well maintained, and optimally utilized. The inventory will be used to accomplish the following tasks:

- A. Plan future facility and property improvements,
- B. Identify opportunities for co-location and shared use public and private programs and facilities,
- C. Generate revenues from extra-curricular facility uses,
- D. Ensure facilities are accessible to all community members, and
- E. Annual capital improvement schedule and budgeting programs.

Strategy IN 1.1.4 – Resource and Energy Efficient Practices

The City will support and encourage the use of conservation and energy efficient practices including the use of renewable energy sources for the maintenance and operation of public facilities and properties to reduce costs and lead by example in the development of buildings and community facilities.

Strategy IN 1.1.5 – Floating Solar Facilities

Floating solar facilities, as defined in Section 163.32051, F.S., are a permitted use in the GOV and IND land use categories.

Utility Services

Intent IN 1.2 – Utility Services and Development Coordination

The City shall ensure that utility service expansion is coordinated with development to ensure capacity adequate to serve projected future growth.

Strategy IN 1.2.1 – Utility Services - Defined

The City's utility services include potable water, reclaimed water, wastewater, stormwater management, and solid waste. Utility services may be provided by the City of Venice, Sarasota County, or combination of both.

Strategy IN 1.2.2 – Maintenance of Facilities

The City shall rehabilitate and maintain in good condition existing public utility facilities to accommodate infill and to allow for the most efficient use of existing infrastructure.

Strategy IN 1.2.3 – Development Expansions

The City shall require through the Land Development Code and development review processes connection and maintenance to City utility services in accordance with the following criteria:

- 1. Size of development, types of structures, and land uses;
- 2. Proximity and location (Coastal High Hazard Area) to existing infrastructure;
- 3. Available capacity;
- 4. Demand of future development projects;
- 5. Consistency with applicable master plans (i.e., stormwater master plan, City of Venice Water Supply Work Plan);
- 6. Development agreements and the JPA/ILSBA that may be in effect;
- 7. Coordination with private utility services such as cable, power, and telecommunications; and

8. Annexation.

Strategy IN 1.2.4 – Water and Sanitary Sewer Installation

The City shall require that water and sanitary sewer lines installed by property owners are constructed along the entire adjacent right-of-way or through the entire property as appropriate to permit further extension to adjacent properties.

Strategy IN 1.2.5 – Infrastructure Utilization

The City shall maximize existing public utility infrastructure systems by encouraging infill development and redevelopment of established service areas.

Strategy IN 1.2.6 – Utility Master Plans

The City shall update or develop utility master plans based on an overall infrastructure prioritization schedule to ensure consistency with partner agency plans and reflect best industry practices. The City's utility master plans shall include the following and be updated according to Florida Statutes:

- 1. Water Supply Master Plan (also known as the City of Venice Water Supply Work Plan)
- 2. Wastewater and Reclaimed Water Master Plans

The City shall update or develop stormwater master plans based on an overall infrastructure prioritization schedule to ensure consistency with partner agency plans and reflect best industry practices.

Strategy IN 1.2.7 – Utility Inventory

In conjunction with the development of the utility master plans, the City shall develop and maintain stormwater, reclaimed water, potable water, and wastewater service inventories to identify and address potential deficiencies in capacity. The City may use this information in the development of the annual Capital Improvements Plan and implementing Capital Improvements Schedule (CIS). The inventory shall include:

- 1. Current capacity,
- 2. Existing usage,
- 3. All future committed capacity based upon approved site and development plans, and
- Potential service area needs.

Level of Service

Intent IN 1.3 - Level of Service

The City shall maintain an adequate level of service (LOS) for the City's public infrastructure.

Strategy IN 1.3.1 – Level of Service Standards

The City shall ensure that the City's utilities and appropriate public infrastructure are properly maintained by meeting the following levels of service concurrently with development:

- 1. **Potable Water** 90 gallons per capita per day based on average annual flow and a Peak maximum day flow of 135 per capita per day.
 - a. This LOS standard was adopted as part of the City of Venice Water Supply Work Plan.
- 2. **Wastewater** 162 gallons per day based on the average annual flow and a Peak of 324 gallons per day based on the maximum day flow.

- a. This LOS standard was adopted as part of the City's Wastewater Master Plan. Converting this standard to per capita per day utilizing 1.78 persons per household results in 91 gallons per capital per day based on the average annual flow and a Peak of 182 gallons per capita per day based on the maximum day flow.
- 3. Stormwater Post-development runoff may not exceed pre-development runoff for a 24-hour, 25-year storm event, unless an exception is granted by the City Engineer for unrestricted tidal discharge or the project meets Southwest Florida Water Management District (SWFWMD) exemption criteria. Stormwater treatment shall be provided which meets all applicable SWFWMD Rules and Regulations or demonstrate the project meets SWFWMD exemption criteria.
- 4. **Solid Waste** Collection and capacity of 6.8 pounds per capita per day; and collection of residential solid waste shall occur at least weekly.
- 5. Transportation / Mobility
 - a. Roadways Consistent with Strategy TR 1.2.2, the City shall adopt and seek to maintain a LOS standard of "D" for peak hour conditions for all roadways within the City (arterial and collector); LOS standard of "C" for peak hour conditions for all public local roadways within the City. The City, through the Land Development Code and review process, has established analysis and review criteria. Roadways unable to obtain the adopted LOS due to environmental constraints, or those not financially feasible, will be identified as constrained or backlogged roadways.
 - b. **Pedestrian/Sidewalks** Consistent with Strategy TR 1.2.3, the City has adopted and will maintain a pedestrian LOS standard of "D".
 - c. **Bicycle** Consistent with Strategy TR 1.2.4, the City the City has adopted and will maintain a LOS standard of "D".
 - d. **Transit** Consistent with Strategy TR 1.2.5, the City the City has adopted and will maintain a transit LOS of "D".
- Functional Open Space Consistent with Strategy OS 1.1.2, the City's adopted LOS standard is 7 acres of functional open space for each 1,000 functional population. Strategy OS 1.1.2 provides additional criteria on the application of this LOS standard.
- 7. **Public Schools** Public School LOS shall be provided by the Intent and Strategies contained within Intent PS 6.1

The City shall use the Land Development Code and review process to develop equivalent residential dwelling unit conversions (ERU) for all public facilities.

Strategy IN 1.3.2 – Concurrency Management LOS Evaluations

The City shall continue to utilize the Concurrency Management System as provided within the City of Venice Land Development Code, to ensure all proposed developments meet adopted LOS standards, as permitted by Florida Statures, prior to the issuance of a development order or certificate of concurrency.

Natural Resources Impact

Intent IN 1.4 - Natural Resources Impact

The City shall ensure that its utilities infrastructure system do not adversely impact its natural resources.

Strategy IN 1.4.1 – Environmental Considerations

The City shall protect the environment by providing public utility services that:

- 1. Maximize existing facilities prior to developing new infrastructure systems;
- 2. Contain wastewater facilities during a storm event;
- 3. Minimize stormwater system overflow during storm events and reduce water quality impacts to receiving waters, with particular attention to mitigating direct runoff and outfall into the Gulf of Mexico through innovative control technology;
- 4. Identify and protect natural water sources and environmentally sensitive land areas;
- 5. Coordinate water quality monitoring, waste disposal, and stormwater management practices with partner entities; and
- 6. Provide periodic inspection and monitoring of facilities.

Strategy IN 1.4.2 – Wellhead Protection Areas

All areas within a 500 foot radial setback from a surface or subsurface potable water well shall be designated as wellhead protection areas. The following uses will not be permitted within the wellhead protection areas:

- 1. Treatment, storage, disposal, and transfer facilities for hazardous waste;
- 2. Chemical and hazardous material storage tanks;
- 3. Industrial wastewater;
- 4. Reuse water applications; and
- 5. New class I and class III injection control wells.

Strategy IN 1.4.3 – Water Quality System Evaluation

The City shall continually evaluate and, if appropriate, enact alternative water quality standards for the design, construction, and maintenance of water infrastructure systems. This evaluation shall review the following:

- 1. Non-structural storm water management system designs,
- 2. Littoral zone vegetation requirements,
- 3. Vegetation removal and management standards, and
- 4. System designs that conserve uplands and populations of listed species.

Strategy IN 1.4.4 – Water Resource Partnerships

The City shall partner with SWFWMD, Florida Department of Environmental Protection (FDEP), and other local, regional, state, and federal water entities to protect the quality of natural ground water recharge areas, natural drainage features, and surface water bodies. Specific programs that require regional water coordination include, but are not limited to:

- 1. Wellhead Protection Program,
- 2. Potable wells,
- 3. Regional Water Supply Plan,
- 4. Myakka River Comprehensive Watershed Management Plan,
- 5. Myakka Wild and Scenic River Management Plan,

- 6. Charlotte Harbor Surface Water Improvement and Management Plan, and
- 7. Watershed Management Program Plans.

Strategy IN 1.4.5 – Private Wells and Septic Systems

The City shall require connection to the City utilities for all private wells and septic systems, upon service availability.

Strategy IN 1.4.6 – Reclaimed Water Utilization

The City shall utilize the Land Development Review Code and review process to encourage development projects to increase the need for reclaimed water capacity and to use reclaimed water for irrigation where supplies are available. Areas that will be addressed include:

- 1. Golf courses,
- 2. Public and private common areas and green space,
- 3. Roadway medians,
- 4. Landscaped areas in parks and other public properties, and
- 5. Residential irrigation in all new proposed development areas.

Strategy IN 1.4.7 – Potable Water Conservation

The City shall maximize water efficiency by supporting the Florida Green Building Coalition (FGBC) and/or the Leadership in Energy and Environmental Design (LEED) criteria through the U.S. Green Building Council (USGBC), and SWFWMD programs such as the Water Conservation Hotel and Motel Program, the Water Program for Restaurant Outreach, and the Florida Water Star program.

Strategy IN 1.4.8 – Water Shortage

The City shall abide by SWFWMD's emergency water shortage plan, and when necessary, the City may implement more restrictive water conservation measures, as may be required to protect and maintain the potable water utility system.

Strategy IN 1.4.9 – 10-Year Water Supply Facilities Work Plan

The City will coordinate with SWFWMD and amend the Comprehensive Plan to incorporate any required updates to the adopted 10-Year Water Supply Facilities Work Plan within eighteen months after an update to the Regional Water Supply Plan is approved by SWFWMD.

Strategy IN 1.4.10 – Waste Recycling

The City will continue to improve recycling efforts to protect natural resources and extend the life of the landfill by:

- 1. Educating the public about recyclable materials;
- 2. Completing assessments of commercial waste products to help with reduction of solid waste costs:
- 3. Coordinating disposal of residential household hazardous waste with Sarasota County;
- 4. Participating in Project Green Sweep for businesses to dispose of small quantities of hazardous waste, computers, and rechargeable batteries;
- 5. Promoting Green Business Partnership, a Sarasota County program assisting businesses to be environmentally responsible; and
- 6. Identifying new recyclable materials and practices.

Strategy IN 1.4.11 – Public Conservation Efforts

The City shall utilize the City of Venice Water Conservation Plan, the City of Venice Water Supply Work Plan, and other plans, including this Comprehensive Plan, to encourage public conservation efforts by providing:

- 1. Public Education Efforts:
 - a. Reducing, reusing, and recycling waste products;
 - b. Utilizing energy saving and water efficient fixtures;
 - c. Utilizing reclaimed wastewater for irrigation;
 - d. Minimizing irrigation, fertilization, and pest control needs using native, drought tolerant, and Florida-friendly landscaping materials and planting techniques; and
 - e. Using products with recycled components and packaging;
- 2. Water and energy conservation school presentations and contests;
- 3. Recycling and water conservation programs;
- 4. Public incentives for reducing, recycling, and reusing natural resources and waste products;
- 5. Information on reducing waste and minimizing energy use; and
- 6. Incentives for water conservation.

Strategy IN 1.4.12 – Solid Waste Disposal Facility

The City shall coordinate with Sarasota County to evaluate the interlocal agreement regarding the use of the Sarasota Central County Solid Waste Disposal Complex to ensure adequate solid waste disposal capacity beyond 2025.

Strategy IN 1.4.13 – Hazardous Waste

The City shall protect the environment against the harmful impacts of hazardous waste by:

- 1. Monitoring the sources of waste within the City;
- 2. Enforcing local, regional, state, and federal regulations and restrictions; and
- 3. Educating the public about proper waste disposal practices.

Capital Improvements

Vision IN 2 – To provide for the highly effective development, operation and maintenance of services and facilities, matching the City's needs with its financial and operational resources.

Intent IN 2.1 – Capital Improvements System

The City shall utilize the Capital Improvements System for construction of public services, capital facilities, and infrastructure systems needed to:

- 1. Implement the Comprehensive Plan's planning framework,
- 2. Accommodate the needs of current and future populations,
- 3. Maintain and achieve adopted LOS standards, and
- 4. Meet existing service deficiencies by replacing obsolete or worn-out facilities while acknowledging the current and future challenges due to climate change and sea level rise.

Strategy IN 2.1.1 – Capital Improvements System – Components

The City shall manage the fiscal budgeting and delivery of public services by coordinating the following components of the Capital Improvement System:

- Annual Budget: Supports the day-to-day operations of the City for a single fiscal year. It
 includes all planned services and programs, their expenditure requirements and revenue
 estimates to support the stated level of activity.
- 2. Capital Improvement Program (CIP): The Capital Improvement Program plans for the provision of City-wide capital budgeting needs. The capital budget deals with projects for the construction, renovation, improvement and acquisition of any facilities, buildings, structures, land, or land rights. The plan identifies the development schedule for all capital projects, related expenditures, and financing needs proposed within the City. Note: Since the CIP is a comprehensive, city-wide capital budgeting tool, there are items in the CIP that will not be included within the comprehensive plan CIS.
- 3. Capital Improvement Schedule (CIS): The Capital Improvement Schedule provides the financial foundation necessary to implement capital improvements needed to support the Comprehensive Plan and achieve and maintain adopted LOS. The CIS guides the development of public facilities and infrastructure systems over a five-year period. The CIS is structured according to the City's planning priorities, estimated project costs, and availability of funding resources. Since the CIS includes only those items necessary to achieve and maintain the comprehensive plan planning framework and LOS, it does not include all items found within the City-wide CIP.

Strategy IN 2.1.2 – Budgeting / CIP

The City's annual budget process shall include the development of a CIS that:

- 1. Identifies capital projects that are large scale and high in cost,
- 2. Forecasts capital improvement needs and construction projects for a five-year period,
- 3. Is annually updated based on current fiscal capacity and projected needs and demands, and
- 4. Includes all capital projects needed to maintain and achieve adopted LOS standards.

Programs and projects scheduled for the first, second, and third years are those necessary for immediate implementation and construction. These programs and projects shall have identified funding sources required for maintenance and achievement of LOS standards. Programs and projects scheduled for the fourth and fifth years are those planned for future implementation and construction. These programs and projects may be moved ahead in the schedule, moved back, or removed as deemed necessary by the City in its annual update of the CIS.

Strategy IN 2.1.3 – Capital Improvements Schedule

The City shall annually develop and update a CIS based on the following criteria:

- 1. Is the project needed to fulfill the vision of the comprehensive plan?
- 2. Is the project needed to protect the public health and safety; fulfill the City's legal commitments; or provide full use of existing facilities?
- 3. Does the project improve existing facilities; mitigate future improvement costs; provide services to developed areas; or promote infill development?
- 4. Is the City capable of maintaining the facility on an on-going basis?

The City shall amend the Comprehensive Plan specific to the CIP on a yearly basis so the Plan may address changes in demography, economic markets, and public priorities.

Note: The CIS is provided in the Appendix which is adopted as part of this Comprehensive Plan.

Strategy IN 2.1.4 – CIS Coordination with Land Use Decisions

The CIS shall be coordinated with the City's development review processes to ensure that land use decisions correspond to construction of capital improvements, public facility and infrastructure capacity, and adopted LOS standards.

- 1. All site and development projects must be financially feasible and must have identified funding sources.
- Projects that will impact the adopted LOS must have funding established through private financing, public-private development agreements, or independent special-purpose units of government.
- 3. Projects scheduled for the first three years of the five-year CIS must have committed funding sources.

Intent IN 2.2 - Funding

The City shall provide for its financial demand and operational needs through effective and proactive fiscal planning to meet the needs of current and future populations.

Strategy IN 2.2.1 – Revenue Generation

The City shall identify opportunities for generating revenues for the City's operations and annual budgeting. Potential revenue generation opportunities include:

- 1. User fees for special purpose or additional services,
- 2. Use of public facilities and properties for private events, and
- 3. Grants and other such resources.

Strategy IN 2.2.2 – Coordinated Work Efforts

The City shall maximize financial resources and improve operational and work project efficiencies by coordinating public service and infrastructure system work efforts. Examples of such coordinated enhancements include:

- 1. Street projects that include utility, stormwater, sidewalk, and streetscape enhancements;
- 2. Utility projects that include community parks, sidewalks, stormwater, and road enhancements; and
- 3. Stormwater projects that include roads, utility, and sidewalk improvements.

Strategy IN 2.2.3 – Enterprise and Special Revenue Funds

The City shall annually review all fees, costs, and expenditures to continually ensure the City's public services and infrastructure systems are properly funded. The following funds are utilized to pay for the City's public service and infrastructure system improvements:

- 1. Potable Water: Utilities Fund (Enterprise Fund)
- 2. Reclaimed Water: Utilities Fund (Enterprise Fund)
- 3. Wastewater: Utilities Fund (Enterprise Fund)
- 4. Stormwater Management: Stormwater Fund (Enterprise Fund)
- 5. Solid Waste Services: Solid Waste Fund (Enterprise Fund)
- 6. Airport: Airport Fund (Enterprise Fund)
- 7. Building: Building Fees Fund (Special Revenue Fund)

Strategy IN 2.2.4 – Alternative Funding Sources

The City shall continue to identify and secure alternative funding sources for the execution of capital improvement projects. Such funding includes, but is not limited to, grants, low interest loans, private funds, and developer contributions.

Strategy IN 2.2.5 – Proportionate Fair Share and Mobility Fee

All developments that lack the necessary capacity to satisfy the City's Concurrency Management System, including applicable services, infrastructure, and facilities maintained by other government entities, must adhere to the City's Proportionate Fair Share and Mobility Fee Programs

Strategy IN 2.2.6 – Programmed Development Projects

All City projects funded through the Proportionate Fair Share and Mobility Fee Programs shall be included in the CIS as a revenue stream.

1. The City shall conduct annual reviews of the CIS to ensure proportional share and mobility fee contributions are addressed appropriately.

Strategy IN 2.2.7 – Impact Fees Reviews

The City shall review the impact fees, or similar mechanisms, at least every five (5) years to ensure new development pays a proportionate share of the capital facility and capacity improvements costs needed to address the demands generated by new development.

1. The City shall consider creating fees for public facilities, services, and infrastructure systems not yet charged.

Capital Improvement Coordination

Intent IN 2.3 - Capital Improvement Schedule and Maintenance Coordination

The City shall continue to coordinate with intergovernmental partner entities including Sarasota County, State of Florida, and United States Federal Government in the financing and maintenance of the City's public service and infrastructure systems.

Strategy IN 2.3.1 – Impact Fee Coordination

The City shall continue to annually coordinate with Sarasota County on the evaluation and collection of impact fees to finance capital improvements within the City.

Strategy IN 2.3.2 – Local Infrastructure Surtax

The City shall coordinate with Sarasota County on the continued application of the penny sales tax revenue to fund capital improvements.

Strategy IN 2.3.3 – Coordinated Infrastructure and Facility Capital Improvements

The City shall coordinate development, expansion, maintenance, and financial feasibility of public services and infrastructure systems with local, regional, state, and federal partner agencies.

JPA/ILSBA Planning Areas

Intent IN 2.4 – JPA/ILSBA Planning Areas

Ensure the coordinated and efficient provision of infrastructure as set forth in the Joint Planning and Interlocal Service Boundary Agreement (JPA/ISLBA) between the City of Venice and Sarasota County.

Section III – ELEMENTS: PUBLIC SCHOOL FACILITIES

The Public School Facilities element is a County-wide approach undertaken by the Sarasota County School District to address key components in the City's Comprehensive Plan. The Vision, Intent and Strategies contained below are per the previous Comprehensive Plan and will be updated upon final approval and adoption of the District's Long Range Facilities Plan.

*Note: This chapter was not evaluated as a part of the Comprehensive Plan Update. The School Board updates their respective chapters for each municipality in the region, creating consistency in policies.

Vision PS 1 - Collaborate and coordinate with the School Board of Sarasota County to provide and maintain a high quality public education system which meets the needs of Venice's existing and future population. Utilize intergovernmental partnerships to provide the Venice community a high quality of life and adequate level of public services.

Coordination and Consistency

Intent PS 1.1 - Coordination and Consistency

The City shall implement and maintain mechanisms designed to more closely coordinate with the School Board in order to provide consistency between the City's comprehensive plan and public school facilities programs, such as:

- A. Greater efficiency for the School Board and the City by the placement of schools to take advantage of existing and planned roads, water, sewer, parks, and drainage systems;
- B. Improved student access and safety by coordinating the construction of new and expanded schools with road and sidewalk construction programs;
- C. The location and design of schools with parks, ball fields, libraries, and other community facilities to take advantage of shared use opportunities; and,
- D. The expansion and rehabilitation of existing schools so as to support neighborhoods.

Strategy PS 1.1.1 – Adequate School Capacity

Manage the timing of new development to coordinate with adequate school capacity. Where existing and planned capacity will not be available to serve students from the property seeking a plan amendment for residential development, the City may use the lack of school capacity as a basis for denial.

Strategy PS 1.1.2 – Interlocal Agreement

In cooperation with the School Board and the other local governments within Sarasota County, the City will implement the Interlocal Agreement for Public School Facility Planning for the County of Sarasota, Florida, between Sarasota County, all legislative bodies of the municipalities including the Town of Longboat Key, the City of North Port, the City of Sarasota, and the City of Venice, and the School Board. The Interlocal Agreement for Public School Facility Planning, as required by Sections 1013.33 & 163.31777, Florida Statutes, includes procedures for:

- A. Joint meetings;
- B. Student enrollment and population projections;

- C. Coordinating and sharing of information;
- D. School site analysis;
- E. Supporting infrastructure;
- F. Comprehensive plan amendments, rezonings, and development approvals;
- G. Education Plant Survey and Five-Year District Facilities Work program;
- H. Co-location and shared use:
- I. Implementation of school concurrency:
- J. Level of service standards;
- K. Concurrency service areas;
- L. Proportionate-Share Mitigation;
- M. Oversight process; and,
- N. Resolution of Disputes.

Strategy PS 1.1.3 - School Board Representative

The City shall include a representative of the school district, appointed by the School Board, as a nonvoting member of the local planning agency, as required by Section 163.3174, Florida Statutes.

School Siting Criteria and Infrastructure

Intent PS 2.1 – School Siting Criteria and Infrastructure

Enhance community and neighborhood design through effective school facility design and siting standards.

Strategy PS 2.1.1 – Coordinate Land Uses for School Sites

The City will continue to coordinate with the School Board to assure that proposed public school facility sites are consistent with the land use categories and policies of the City's Comprehensive Plan, pursuant to the Interlocal Agreement for Public School Facility Planning.

Strategy PS 2.1.2 – Land Use Designations

Consistent with Section 163.3177, Florida Statutes, the City will include sufficient allowable land use designations for schools approximate to residential development to meet the projected needs for schools.

Strategy PS 2.1.3 – Bicycle and Pedestrian Access

All public schools shall provide bicycle and pedestrian access consistent with Section 1006.23, Florida Statutes. Bicycle access to public schools should be incorporated in the city bicycle plan. Adequate parking at public schools will be provided consistent to applicable Land Development Regulations.

Strategy PS 2.1.4 – Crosswalks and Sidewalks for Schools

In coordination with the School Board, the City will evaluate school crossing zones to consider safe crossing of children along major roadways, including prioritizing existing developed and subdivided areas for sidewalk improvements at locations such as schools with a high number of pedestrian and bicycle injuries or fatalities, schools requiring courtesy busing for hazardous walking conditions, schools with significant walking populations, but poor pedestrian and bicycle access, and needed safety improvements. The City will coordinate with the MPO Long Range Transportation Plans to ensure funding for safe access to schools including: development of sidewalk inventories and list of priority projects coordinated with the School Board

recommendations are addressed.

Strategy PS 2.1.5 - Safe Walking Conditions

At the time of site plan or final plat approval, development, if applicable, will provide for safe walking conditions consistent with Florida's safe ways to school program which are:

- A. New developments adjacent to school properties shall be required to provide a right-of-way and a direct safe access path for pedestrian travel to existing and planned school sites, and shall connect to the neighborhood's existing pedestrian network;
- B. For new development and redevelopment within 2 miles of an existing or planned school, the City shall require sidewalks (complete, unobstructed, and continuous) along the corridor that directly serves the school, or qualifies as an acceptable designated walk or bicycle route to the school.

Strategy PS 2.1.6 – School Related Infrastructure Improvements

The School Board and City will jointly determine the need for and timing of on-site and off-site improvements necessary to support each new school or the proposed renovation or expansion of an existing school, and will enter into a written agreement as to the timing, location, and the party or parties responsible for constructing, operating and maintaining the required improvements, pursuant to Section 6 of the Interlocal Agreement for Public School Facility Planning.

Funding

Intent PS 3.1 – Funding

Support supplemental and alternative sources for school capital funding.

Strategy PS 3.1.1 – School Impact Fees

The City will continue to collect the Educational System Impact Fees for the School Board that requires future growth to contribute its fair share of the cost of required capital improvements and additions for educational facilities.

Strategy PS 3.1.2 – Review of School Impact Fees

The School Board, Sarasota County, and municipal governments within Sarasota County, shall review and recommend amendments, as necessary, to the Educational System Impact Fees ordinance, consistent with applicable laws.

Sustainability

Intent PS 4.1 – Sustainability

Encourage sustainable design and development for educational facilities.

Strategy PS 4.1.1 – Co-location of Facilities

Coordinate with the School Board to continue to permit the shared-use and co-location of school sites, recreation, infrastructure, and City facilities with similar facility needs, according to the Interlocal Agreement for Public School Facility Planning for the County of Sarasota, Florida. Coordinate in the location, phasing, and design of future school sites to enhance the potential of schools as recreation areas.

Strategy PS 4.1.2 – Green School Buildings

Encourage the School Board to use sustainable design and performance standards, such as using energy efficient and recycled materials, to reduce lifetime costs

Strategy PS 4.1.3 – Schools as Emergency Shelters

The City shall coordinate efforts with the School Board to build new school facilities, and facility rehabilitation and expansions to be designed to provide emergency shelters.

Adequate School Capacity

Intent PS 5.1 - Ensure Adequate School Capacity

Coordinate petitions for future land use, rezoning, and subdivision and site plans for residential development in locations with adequate school capacity. This will be accomplished recognizing the School Board's statutory and constitutional responsibility to provide a uniform system of free and adequate public schools, and the City's authority for land use, including the authority to approve or deny petitions for future land use, rezoning, and subdivision and site plans for urban residential development that generate students and impact the Sarasota County Public School system.

Strategy PS 5.1.1 – School Board Findings

The City will consider the School Board's comments and findings on the availability of adequate school capacity when considering proposed comprehensive plan amendments and other land use decisions as provided for in Section 163.3177(6)(a), Florida Statutes.

Strategy PS 5.1.2 – Location of Residential Development

Petitions for future land use, rezoning, and subdivision and site plans for urban residential development should be in areas with adequate school capacity. Where capacity will not be available to serve students from the property seeking a land use change, the applicant will coordinate with the School Board to ensure adequate capacity is planned and funded. Where feasible, in conjunction with the plan amendment or zoning change, early dedications of school sites shall be encouraged. To ensure adequate capacity is planned and funded, the School Board's long range facilities plans over the five-year, ten-year and twenty-year planning periods shall be amended to reflect the needs created by the land use plan amendment.

Strategy PS 5.1.3 – Review of Petitions

Consistent with Section 7.4 of the Interlocal Agreement for Public School Facility Planning, in reviewing petitions for future land use, rezoning, and subdivision and site plans for urban residential development which may affect student enrollment or school facilities, the City will consider the following issues:

- A. Provision of school sites and facilities within planned neighborhoods.
- B. Insuring the compatibility of land uses adjacent to existing schools and reserved school sites.
- C. The co-location of parks, recreation and community facilities with school sites.
- D. The linkage of schools, parks, libraries and other public facilities with bikeways, trails, and sidewalks.
- E. Insuring the development of traffic circulation plans to serve schools and the surrounding neighborhood.
- F. Providing off-site signalization, signage, access improvements and sidewalks to serve all schools.
- G. The inclusion of school bus stops and turnarounds in new developments.
- H. Encouraging the private sector to identify and implement creative solutions to developing

- adequate school facilities in residential developments.
- I. School Board staff comments and findings of available school capacity for comprehensive plan amendments and other land-use decisions.
- J. Available school capacity or planned improvements to increase school capacity.
- K. Whether the proposed location is consistent with any local government's school design and planning policies.

Public School Concurrency

Intent PS 6.1 – Implement Public School Concurrency

The City shall manage the timing of petitions for future land use, rezoning, and subdivision and site plans for residential development to ensure adequate school capacity is available consistent with adopted level of service standards for public school concurrency.

Strategy PS 6.1.1 - Public School Concurrency Standards

Consistent with the Interlocal Agreement for Public School Facility Planning as it may be amended, the School Board and County agree to the following standards for school concurrency in Sarasota County:

A. Consistent with the Amended Interlocal Agreement for Public School Facility Planning, school concurrency requirements shall be effective for all applications for construction plans accepted on or after October 1, 2008. School concurrency under these LOS standards shall be as follows, however, within designated concurrency service areas for identified backlogged facilities, interim standards shall apply. The interim level of service standard within these designated areas shall apply over the period covered by the 10-year schedule of improvements. The level-of service standards are initially set as follows:

Type of School	Level of Service (LOS) Standard			
Elementary	Initial standard: 115% of permanent program capacity. By Year 2012 elementary schools, with the exception of backlogged facilities, will achieve 105% of permanent program capacity. By Year 2017 all elementary school backlogged facilities will achieve 105% of permanent program capacity.			
Middle	Initial standard: 100% of permanent program capacity. By Year 2012 all middle schools, with the exception of backlogged facilities, will achieve 100% of permanent program capacity. By Year 2017 all middle school backlogged facilities will achieve 100% of permanent program capacity.			
High	Initial standard: 105% of permanent program capacity. By Year 2012 all high schools, with the exception of backlogged facilities, will achieve 100° of permanent program capacity.			
Special Purpose	100% of total program capacity includes relocatables.			

Within designated concurrency service areas for backlog facilities, interim standards as identified in Table PSFE 23 of the supporting data and analysis shall apply. The interim level of service standard within these designated areas will be improved to the district-wide standard over the period covered by the ten-year schedule of improvements corresponding to the long term concurrency management program.

Potential amendments to the level of service standards may be considered at least annually at the staff working group meeting to take place no later than April 1 of each year. If there is agreement to amend the level of service standards, it shall be accomplished by the execution of an amendment to the Interlocal Agreement by all parties and the adoption of amendments to the County and municipal comprehensive plans. The amended level of service standard shall not be effective until all plan amendments are effective and the amendment to the Interlocal Agreement for Public School Facility Planning is fully executed.

No change to level of service shall be adopted without a showing that the amended level of service is financially feasible, supported by adequate data and analysis, and can be achieved and maintained within the period covered by the first five years of the School Board's Capital Facilities Plan or within the period covered by the ten-year schedule of capital improvements for backlogged facilities. A plan amendment is required to add any school facility to the listing of backlogged facilities. As capacity improvements for backlogged facilities are included in the five-year schedule of capital improvements, the facility will no longer be backlogged, shall be removed from the listing of such facilities, and shall meet the standards for that school type established herein. After the first five-year schedule of capital improvements, or for the initial 10-year schedule of improvements for backlogged facilities, level of service standards shall be maintained within each year of subsequent five-year schedules of capital improvements.

B. Consistent with Subsection 4.2(c), of the Interlocal Agreement for Public School Facility Planning, the concurrency service area shall be coterminous with the applicable student attendance zone for elementary, middle and high schools. The most recent student attendance zones are shown on Maps PSFE 4, 5, and 6 of the supporting data and analysis. The concurrency service areas for special schools and charter schools are district-wide. For

- the purpose of implementing a long term concurrency management system, Maps PSFE 12 and 15 of the supporting data and analysis depict the concurrency service areas where backlogged facilities exist.
- C. Potential amendments to the concurrency service areas, other than periodic adjustments to student attendance zones, shall be considered annually at the staff working group meeting to take place each year no later than April 1. If there is agreement to amend the concurrency service area to establish boundaries other than those that are coterminous with student attendance zones, it shall be accomplished by the execution of an amendment to the Interlocal Agreement by all parties and amendment to the County's and each municipal comprehensive plan. The amended concurrency service area shall not be effective until the Amended Interlocal Agreement for Public School Facility Planning is fully executed and comprehensive plan amendments are in effect. No concurrency service area shall be amended without a showing that the amended concurrency service area boundaries are financially feasible.
- D. Concurrency service areas shall be established and subsequently modified to maximize available school capacity and make efficient use of new and existing public schools in accordance with level of service standards taking into account transportation costs, limiting maximum student travel times, the effect of court-approved desegregation plans, achieving social-economic, racial and cultural diversity objectives, and other relevant factors as determined by the School Board's policy on maximization of capacity. Other considerations for amending concurrency service areas may include safe access (including factors such as the presence of sidewalks, bicycle paths, turn lanes and signalization, general walkability), diversity and geographic or man-made constraints to travel. The types of adjustments to school operations that will be considered in the County shall be determined by the School Board's policies on maximization of capacity.
- E. Concurrency service areas shall be designed so that the adopted level of service will be able to be achieved and maintained within the five years or applicable 10 years of the capital facilities plan, and so that the five-year or applicable 10-year schedule of capital improvements is financially feasible. Plan amendments are required for changes to the concurrency service area other than modifications to student attendance zones.

Strategy PS 6.1.2 – Student Generation Rates

As provided in Section 4.2(f) of the Interlocal Agreement for Public School Facility Planning, the costs per student station and student generation rates are to be established annually by the school district in the adopted Five-Year Capital Facilities Plan. The student generation rates, used to determine the impact of a particular development application on public schools, shall be reviewed and updated at least every 2 years in accordance with professionally accepted methodologies.

Strategy PS 6.1.3 – School Capacity and Enrollment

The uniform methodology for determining if a particular school is overcapacity, based on the adopted level of service standards, shall be determined by the School Board. The School Board hereby selects permanent program capacity as the methodology to determine the capacity of elementary, middle and high schools. Relocatables (portables) are not considered permanent capacity. For special schools, the methodology to determine capacity shall be based on total program capacity (includes portables). Consistent with Section 3.1 of the Interlocal Agreement for Public School Facility Planning, school enrollment shall be based on the annual enrollment of each individual school based on actual counts reported to the Department of Education in October of each year. The School Board will determine whether adequate capacity exists for a proposed

development, based on the level of service standards and concurrency service areas according to the standards set in Section 4.2 (a) of the Interlocal Agreement Public School Facility Planning.

Strategy PS 6.1.4 – Concurrency Availability Standard

- A. The City shall amend the concurrency management systems in its concurrency regulations to require that all new residential developments be reviewed for school concurrency at the time of subdivision final plat or site plan, using the coordination processes specified in Section 7 of Interlocal Agreement for Public School Facility Planning, within one year of the effective date of the plan amendments to adopt public school concurrency. The City may choose to provide an informational assessment of school concurrency at the time of preliminary plat, but the test of concurrency shall be at subdivision final plat or site plan approval.
- B. The City shall not deny a subdivision or site plan for residential development for the failure to achieve and maintain the adopted level of service for public school capacity where:
 - Adequate school capacity will be in place or under actual construction within three years
 after the issuance of the subdivision or site plan (or functional equivalent) within the
 concurrency service area, or a contiguous concurrency service area and the impacts of
 development can be shifted to the area; or
 - The developer executes a legally binding commitment to provide mitigation proportionate
 to the demand for public school facilities to be created by the actual development of the
 property subject to the subdivision or site plan, as provided in Section 4.2(f) in the
 Interlocal Agreement for Public School Facility Planning.
- C. In evaluating a subdivision final plat or site plan for concurrency, any relevant programmed improvements in the current year or years two or three of the five-year schedule of improvements shall be considered available capacity for the project and factored into the level of service analysis. Any relevant programmed improvements in years four or five of the five-year schedule of improvements shall not be considered available capacity for the project unless funding for the improvement is assured through School Board funding to accelerate the project, through proportionate share mitigation, or some other means of assuring adequate capacity will be available within three years. The School Board may use relocatable classrooms to provide temporary capacity while funded schools or school expansions are being constructed
- D. This Action Strategy shall not be construed to limit the authority of the City to deny the subdivision final plat or site plan for residential development for reasons other than failure to achieve and maintain the adopted level of service for public school capacity.
- E. Consistent with Subsection 4.2(f) of the Interlocal Agreement for Public School Facility Planning, in the event that there is not sufficient capacity in the affected concurrency service area based on the adopted level of service standard to address the impacts of a proposed development and the availability standard for school concurrency cannot be met, the following shall apply:
 - 1. The project shall provide capacity enhancement(s) sufficient to meet its impact through proportionate share mitigation; or,
 - 2. The project shall be delayed to a date when the level of service can be assured through capital enhancement(s) or planned capacity increases; or,

- 3. A condition of approval of the subdivision or site plan shall be that the project's impact shall be phased and phases delayed shall be delayed to a date when capacity enhancement and level of service can be assured; or,
- 4. The project shall not be approved.

Strategy PS 6.1.5 – Proportionate Share Mitigation

Options for providing proportionate share mitigation for any approval of residential dwelling units that triggers a failure of level of service for public school capacity shall include the following:

- A. Contribution of, or payment for, acquisition of new or expanded school sites;
- B. Construction or expansion of, or payment for, permanent school district facilities;
- C. Mitigation banking within designated areas based on the construction of a public school facility in exchange for the right to sell capacity credits. Capacity credits shall be sold only to developments within the same concurrency service area or a contiguous concurrency service area; and,
- D. Educational Facility Benefit Districts.

Mitigation shall be directed to projects into the School District's Five-Year Capital Facilities Plan that the School Board agrees will satisfy the demand created by that development approval, and shall be assured by a legally binding development agreement between the School Board, the City, and the applicant executed prior to the issuance of the subdivision or site plan.

If the School Board agrees to the mitigation, the School Board must commit in the agreement to placing the improvement required for mitigation into its Five-Year Capital Facilities Plan. This development agreement shall include the developer's commitment to continuing renewal of the development agreement until the mitigation is completed as determined by the School Board.

Strategy PS 6.1.6 – Amount of Mitigation

The amount of mitigation required shall be determined by calculating the number of student stations for each school type for which there is not sufficient capacity using the student generation rates applicable to a particular type of development and multiplying by the local costs per student station for each school type applicable to Sarasota County, as determined by the School Board. These costs are in addition to any land costs for new or expanded school sites, if applicable.

Strategy PS 6.1.7 – Financial Feasibility

Each year, the City will adopt plan amendments: 1) adding a new fifth year; 2) updating the financially feasible public schools capital facilities program; 3) coordinating the program with the 5-year district facilities work plan, the plans of other local governments; and, as necessary, 4) updating the concurrency service area map. The annual plan amendments shall ensure that the capital improvements program continues to be financially feasible and that the level of service standards will continue to be achieved and maintained.

Monitoring and Evaluation

Intent PS 7.1 – Monitoring and Evaluation

On an annual basis, the School Board's Facility Strategy Team shall monitor and evaluate the Public School Facilities Chapter in order to assure the best practices of the joint planning processes and procedures for coordination of planning and decision-making.

Strategy PS 7.1.1 – Monitoring and Evaluation Strategies

Based on the City's coordination with the school system, the Public School Facilities Chapter shall be monitored for adherence to the established Visions, Intents and Strategies and to ensure these Visions, Intents and Strategies accurately reflect the existing needs and conditions of the public schools. This will be accomplished in a three-fold approach:

- A. Each Action Strategy will be supported by identified implementation tasks, schedules and contact person(s). This allows for quick review for the implementation status of the adopted policies.
- B. It is the intent of the City to meet annually with the School Board to review the progress in implementing the Public School Facilities Element. This provides the opportunity to formally review the implementation progress and review the current status of public schools.
- C. Consistent with Section 163.3191, Florida Statutes, the City will prepare an evaluation and appraisal report for its comprehensive plan once every seven years. This process will provide an in-depth analysis of the success of the Public School Facilities Chapter to improve the conditions of public schools.

Section III - ELEMENTS: PRIVATE PROPERTY RIGHTS

This Element affords protection for private property rights by ensuring their consideration by the City in its local decision-making processes. The individual rights are listed below as Strategies and shall be considered as the City makes its decisions.

VISION PR 1 – The City of Venice will be a community that ensures private property rights are considered in local decision-making.

Private Property Rights

Intent PR 1.1 – Private Property Rights

The City of Venice respects judicially acknowledged and constitutionally protected private property rights and will ensure that these rights are considered in the City's decision-making processes.

Strategy PR 1.1.1 – Private Property Rights Protected

The following rights shall be considered in decision-making in the City of Venice:

- 1. The right of a property owner to physically possess and control his or her interests in the property, including easements, leases, or mineral rights.
- 2. The right of a property owner to use, maintain, develop, and improve his or her property for personal use or for the use of any other person, subject to state law and local ordinances.
- 3. The right of a property owner to privacy and to exclude others from the property to protect the owner's possessions and property.
- 4. The right of a property owner to dispose of his or her property through sale or gift.

This Page Intentionally Left Blank

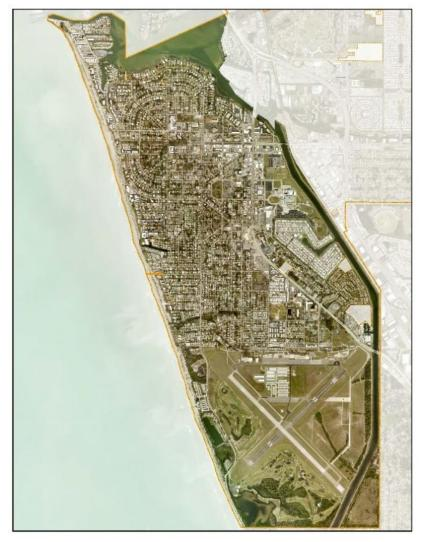
Section IV - NEIGHBORHOODS: ISLAND

Overview

The Island Neighborhood encompasses the portion of the City of Venice based on the Nolen Plan including the City's historic downtown. The Island includes the most diverse range of land use and activities within the City, including residential, commercial/office, parks and recreational facilities, civic spaces, and the City's primary governmental center – Venice City Hall. Major landmarks and features include:

- Venice High School
- Venice Elementary School
- Former Venice Hospital
- Venice Municipal Airport
- United States Post Office
- Venice Theatre
- Venice Beach
- The Nolen Parks
- Venice Community Center Campus

The Island encompasses a full range of housing options from traditional single family residences to higher density multi-family buildings. The Island is generally bounded by the Gulf of Mexico to



the west and the Intracoastal Waterway to the east. Access to the Island is via one of three existing bridges, Tamiami Trail (north and south) and Venice Avenue.

Existing Land Use and Development

The Island Neighborhood encompasses approximately 2,817 acres (gross acreage) or approximately 25.6 percent of the total city size (area) including roads/rights-of-way (ROW). The existing future land uses are displayed Table LU-IS-1. The data presented gives an overview of acreages, intensities, and densities for the Island Neighborhood. Comparable citywide data is presented in Table LU-IS-2.

Future Land Use

Table LU-IS-1: Island Neighborhood Future Land Uses

FLU	Acreages	Intensity	Density
COMMERCIAL	6	245,159	0
CONSERVATION	304	0	0
GOVERNMENT	486	0	0
HIGH DENSITY RESIDENTIAL	84	0	1,517
INDUSTRIAL	0	0	0
INSTITUTIONAL PROFESSIONAL	24	520,542	0
LOW DENSITY RESIDENTIAL	579	0	2,895
MEDIUM DENSITY RESIDENTIAL	73	0	949
MIXED USE CORRIDOR	130	1,989,580	1,188
MIXED USE DOWNTOWN	84	1,902,701	756
MIXED USE SEABOARD	0	0	0
MIXED USE AIRPORT	127	1,936,242	0
MIXED USE RESIDENTIAL	0	0	0
MIXED USE TRANSITIONAL	0	0	0
MODERATE DENSITY RESIDENTIAL	72	0	649
OPEN SPACE FUNCTIONAL	436	0	0
Total	2,455	6,594,223	7,953

Note: Within the Island Neighborhood, there are 362 acres of city ROW, for a total land area of 2,817 acres.

Table LU-IS-2: Citywide Future Land Uses

	Acreages	Intensity	Density
COMMERCIAL	200	8,711,045	0
CONSERVATION	608	0	0
GOVERNMENT	649	0	0
HIGH DENSITY RESIDENTIAL	133	0	2,399
INDUSTRIAL	516	44,953,920	0
INSTITUTIONAL PROFESSIONAL	157	3,429,043	0
LOW DENSITY RESIDENTIAL	962	0	4,812
MEDIUM DENSITY RESIDENTIAL	296	0	3,849
MIXED USE CORRIDOR	629	11,402,896	5,132
MIXED USE DOWNTOWN	84	1,902,701	756
MIXED USE SEABOARD	67	1,970,001	422
MIXED USE AIRPORT	127	1,936,242	0
MIXED USE RESIDENTIAL	4,295	3,534,008	21,109
MIXED USE TRANSITIONAL	214	4,194,828	1,348
MODERATE DENSITY RESIDENTIAL	561	0	5,052
OPEN SPACE FUNCTIONAL	573	0	0
Total	10,122	82,034,684	44,880

Note: There are 887 acres of ROW citywide, for a total land area of 11,009 acres.

Key Thoroughfares

The Island is developed around a highly connected ("grid-style") roadway network linking the Neighborhood's "downtown" and commercial corridors, parks, community services, public facilities, and residential neighborhoods. The primary roadways (thoroughfares) include:

- Tamiami Trail
- West Venice Avenue
- Harbor Drive
- Park Boulevard
- Nokomis Avenue
- Palermo Place
- Airport Avenue

Unique Neighborhood Strategies

LAND USE:

Strategy LU-IS 1.1.1 - Redevelopment

The City recognizes this Neighborhood is primarily developed with minimal opportunities for new development. The City supports the redevelopment of underutilized properties to encourage a diversity of non-residential uses capable of supporting the adjacent residential areas. In support of this Strategy, the City shall utilize the Land Development Code to require that redevelopment projects are consistent with the historical character of those portions of the Island Neighborhood specifically regarding:

- A. Historic grid street patterns established by the Nolen Plan
- B. Building massing, form, layout, and setbacks

Strategy LU-IS 1.1.2 - Mixed Use Downtown (MUD)

The MUD within the Island Neighborhood comprises 84 acres generally including the historic downtown and a portion of Business 41 (see mixed-use descriptions in the Future Land Use Element). The following shall apply for the MUD designation:

A. The minimum residential density is 9.1 dwelling units (DUs) per gross acre; the maximum residential density is 18.0 dwelling units (DUs) per gross acre. The range of dwelling units permitted in the MUD is:

Table LU-IS-3: MUD Residential Density

Number of Acres	DUs per Acre (Max)	Minimum Development %	Maximum Development %	Minimum DUs	Maximum DUs	Existing and Entitled as of 11/1/24	Remaining as of 11/1/24
84	18	20%	50%	302	756	552	204

B. The maximum non-residential intensity for the overall area is calculated based on a FAR of 0.65 (designation-wide); 3.0 (for individual sites). The range of square footage permitted in the MUD is:

Table LU-IS-4: MUD Non-Residential Intensity

Number of Acres	Area Wide FAR	Minimum Development %	Maximum Development %	Minimum Square Feet	Maximum Square Feet	Existing and Entitled as of 11/1/24	Remaining as of 11/1/24
84	0.65	50%	80%	1,189,188	1,902,701	921,854	980,847

- C. Development and redevelopment may incorporate a vertical mix of uses within the implementing VA zoning district, typically locating higher activity uses such as retail, restaurant, or similar uses on the ground floor, and lower activity uses such as professional offices, residential, or similar uses above the ground floor.
- D. Development and redevelopment for those properties within the MUD but not zoned VA may be either a vertical or horizontal mix of uses.

Strategy LU-IS 1.1.3 - Mixed Use Corridor (MUC)

The MUC within the Island Neighborhood comprises approximately 179 acres (130 acres excluding the Areas of Unique Consideration) generally including Business 41 and Airport Avenue (see mixed use descriptions in the Future Land Use Element). The following shall apply for the MUC

designation within the Island Neighborhood. For the calculations below and based on the previously adopted level of entitlements, the Areas of Unique Consideration within the MUC (see Strategy LU-IS 1.1.6) are not included in the total square feet and residential units. As a result, the acreage to be utilized for determining buildout potential is 130 acres:

A. The minimum residential density is 5.1 dwelling units (DUs) per gross acre; the maximum residential density is 13.0 dwelling units (DUs) per gross acre. The range of dwelling units permitted in the MUC is:

Table LU-IS-5: MUC Residential Density

Number of Acres	DUs per Acre (Max)	Minimum Development %	Maximum Development %	Minimum DUs	Maximum DUs	Existing and Entitled as of 11/1/24	Remaining as of 11/1/24
130	13	30%	70%	509	1,188	1,148	40

B. The maximum non-residential intensity for the overall area is calculated based on a FAR of 0.50 (designation-wide); 1.0 (for individual sites). The range of square footage permitted in the MUC is:

Table LU-IS-6: MUC Non-Residential Intensity

Number of Acres	Area Wide	Minimum Development %	Maximum Development %	Minimum Maximum Square Square Feet		Existing and Entitled as of	Remaining as of 11/1/24
	FAR	·		Feet		11/1/24	
130	0.5	30%	70%	852,677	1,989,580	1,469,375	520,205

C. Development and redevelopment may incorporate either a horizontal or vertical mix of uses, typically locating higher activity uses such as retail, restaurant, or similar on the ground floor, and lower intensity uses such as professional office, residential, or similar above the ground floor.

Strategy LU-IS 1.1.4 - Mixed Use Airport (MUA)

The MUA within the Island Neighborhood comprises approximately 127 acres generally defined as including 400 feet along the south side of Airport Avenue, its western boundary aligned with the eastern right-of-way line of Shore Road, proceeding east to Approach Trail Venice Airport, and including approximately 860 feet along the eastern edge of the airport property, and as shown on the Future Land Use Map (see mixed use descriptions in the Future Land Use Element). The MUA recognizes the Venice Municipal Airport, Airport Master Plan and its proposed uses. The following shall apply within the MUA designation:

A. The maximum non-residential intensity for the overall area is calculated based on a FAR of 0.35 (designation-wide); 1.0 (for individual sites). The range of square footage permitted in the MUA is:

Table LU-IS-7: MUA Non-Residential Intensity

Number of Acres	Area Wide	Minimum Development %	Maximum Development %	Minimum Maximum Square Feet Square Feet		Existing and Entitled as of	Remaining as of 11/1/24
	FAR					11/1/24	
127	0.35	NA	NA	NA	1,936,242	104,887	1,831,355

B. Within the MUA designation, development and redevelopment shall be limited to those uses designated and defined within the Airport Master Plan as may be amended, including

- aeronautical, aeronautical support services, non-retail commercial, office, and limited light industrial; residential uses shall not be permitted.
- C. Uses within the MUA are subject to the adopted Airport Master Plan, Chapter 333, F.S., and the implementing Airport Zoning and Land Use Compatibility Standards.

Strategy LU-IS 1.1.5 - Mixed Use Designations and Form Based Code

All mixed-use areas, excluding MUR, are implemented through Form Based Code. The implementing Code is intended to focus on the form of buildings rather than the land use; the physical character of buildings, and the relationship of buildings to each other and to the street. Specific to the Island Neighborhood, characteristics may include:

- A. Historic design (John Nolen Plan)
- B. Building Height
- C. Architecture
- D. Building form, massing, and setbacks
- E. Parking
- F. Mobility

Strategy LU-IS 1.1.6 - Identification and Standards for Existing Areas of Unique Consideration

The growth and development of Areas of Unique Consideration will be guided by planning practices that address specific needs such as the provision of special needs housing, health care, or other services that benefit the community as a whole.

The Island Neighborhood contains two existing Areas of Unique Consideration, the Village on the Isle Campus and the Hospital Campus. The standards below are intended to guide the growth and development of these Areas of Unique Consideration. These areas have been identified as having approved development and redevelopment rights in excess of those that would be permissible per the underlying land use.

Table LU-IS-8: Development Standards for Areas of Unique Consideration, Village on the Isle

Uses	Density	Intensity
Assisted living	Assisted living facilities allowed up to 30 units per gross acre with individual kitchen facilities, 55 units per gross acre without individual kitchen facilities	Shall not exceed a Floor Area Ratio of 4.0 for the gross acreage
Independent living	Independent living facilities allowed up to 18 units per gross acre for age restricted	Shall not exceed a Floor Area Ratio of 4.0 for the gross acreage

Note: Other associated uses for Village on the Isle are skilled nursing facilities and services, community services, adult daycare, and related healthcare services and facilities.

Table LU-IS-9: Development Standards for Areas of Unique Consideration, Hospital Campus

Uses	Density	Intensity
Medical and Healthcare Center including emergency care, hospital, and related healthcare services and facilities.	18 units per gross acre	Floor Area Ratios shall range from 3.5 to 6.5. Conversion between residential and commercial land uses may be made on an equivalent dwelling unit basis of 1 dwelling unit per 4,000 square feet commercial space, gross acreage.

Building envelope, parking requirements, architectural standards, and other standards specific to these areas are implemented through specialized zoning districts in the Land Development Code.

Figure LU-IS-1: Village on the Isle (VOTI) Campus



Figure LU-IS-2: Hospital Campus - Core

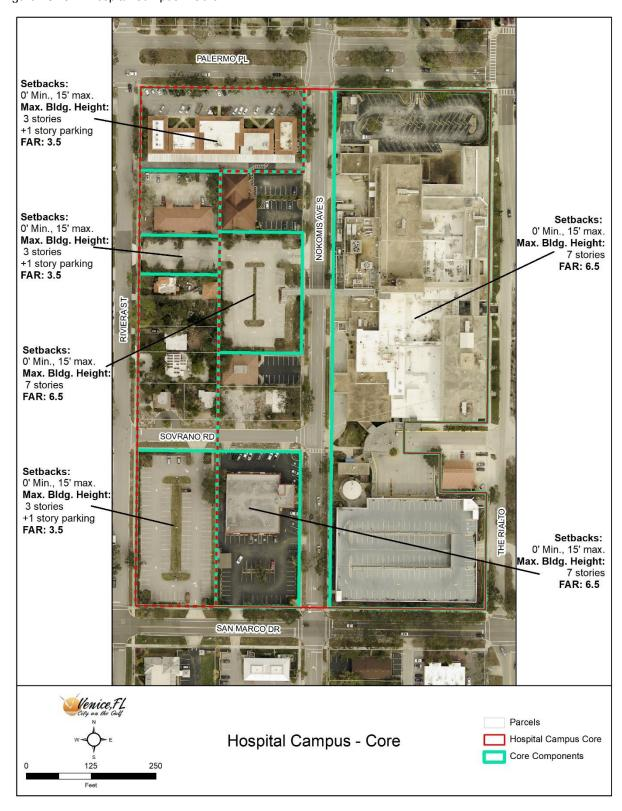


Figure LU-IS-3: Hospital Campus – Ancillary Facilities

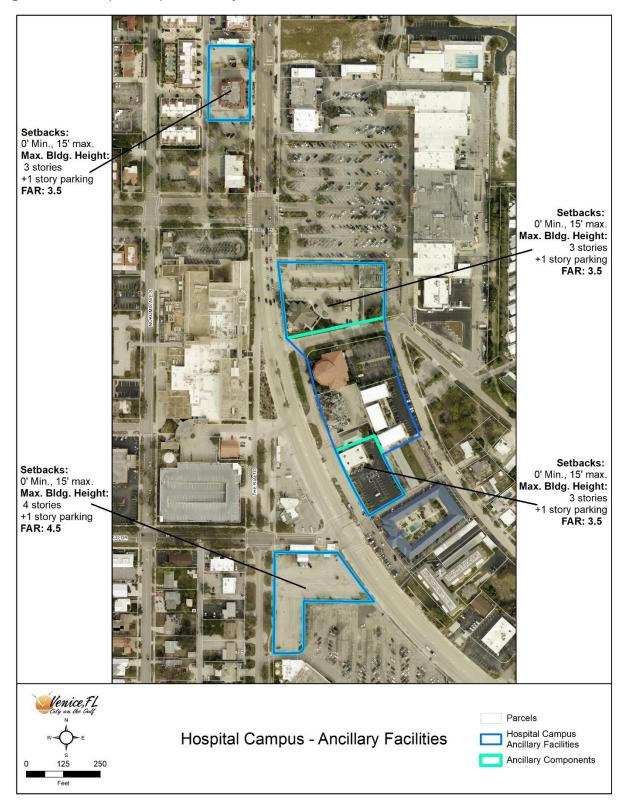


Figure LU-IS-4: Hospital Campus - Overall



TRANSPORTATION:

Strategy TR-IS 1.1.1 - Complete Street Elements

Multimodal transportation improvements shall be designed in a context sensitive manner and incorporate appropriate complete street principles based upon the location of the improvement within the neighborhood. Specific complete streets elements to be included on a particular street segment shall be subject to evaluation and approval on a segment by segment basis. Potential candidates for complete streets principles include but are not limited to items identified by "X".

Table TR-IS-1: Island Neighborhood Complete Street Elements and Roadway Segments

Element	US 41 / Tamiami Trail	West Venice Avenue	Harbor Drive	Airport Avenue	Nokomis Avenue	Park Boulevard	Palermo Place	The Esplanade
Bike Lanes / Sharrows	Χ	Χ	Χ	Χ	Χ		Χ	Χ
Sidewalks	Χ	Χ	Χ	Χ	Χ	Χ	Χ	Χ
Multi-Use Trail	Χ	Χ		Χ				
Crosswalks	Χ	Χ	Χ	Χ	Χ	Χ	Χ	Х
Pedestrian Safety Treatments	Х	Х						
Curb Extensions / Bulb Outs		Х			Х			
Median Islands	Χ	Χ	Χ	Χ				
Shade Trees & Landscaping	Х	Х	Х	Х	Х	Х	Х	Х
Linear Park / Greenway		Χ						
On-street Parking		Χ			Х			
Road Diet	Χ	Χ						
Lighting	Χ	Χ	Χ	Χ	Χ	Χ	Χ	Χ

Strategy TR-IS 1.1.2 - Parking Strategy

The City will evaluate and update its current parking standards for downtown and beach areas using best management practices such as Transportation Demand Management and availability of parking facilities and transit opportunities. The City will ensure that these areas have adequate parking facilities for existing and new development through the consideration and use of various means, including:

- A. On and off-site parking facilities
- B. On and off-street parking facilities
- C. Public and private parking facilities
- D. Surface and structures parking facilities
- E. Shared use and single use parking facilities
- F. Specific use parking demand analysis
- G. Alternative modes of transportation

Strategy TR-IS 1.1.3 - Pedestrian Facilities

The City shall facilitate pedestrian movements within the Island Neighborhood through the identification of existing sidewalk locations, conditions, and connectivity requirements.

OPEN SPACE:

Strategy OS-IS 1.1.1 - Open Space Preservation

The City shall focus first on preservation of existing open space for providing the necessary open space for residents of the Island Neighborhood.

Strategy OS-IS 1.1.2 - Open Space Enhancement

The City shall focus first on adding new amenities within existing parks and trails in lieu of the acquisition and development of new park facilities.

AREAS FOR FUTURE CONSIDERATION:

The following topics have been identified but are not included within this planning horizon. However, changing conditions may require their consideration:

- A. Postal Service Distribution Center: Relocation of the existing postal distribution facilities outside of the Island Neighborhood.
- B. Centennial Park: Evaluate options for redesigning the parking and open space components to maximize appearance and functionality.
- C. Downtown Pedestrian Plaza: Evaluation of Venice Avenue and adjacent Tampa and Miami Avenues to facilitate a more attractive, functional, and safe bicycle and pedestrian environment.
- D. Venice Avenue Bridge: Explore options for expansion and/or repurposing to facilitate connectivity from the downtown/Island Neighborhood to the Gateway Neighborhood. The City may work with the Army Corps of Engineers and the West Coast Inland Navigation District (WCIND) for the construction of a pedestrian bridge connecting the Island to the Seaboard area or consider turning the existing Venice Avenue Bridge into a pedestrian/bicycle/emergency vehicle only bridge and constructing a new (preferably four lane) bridge elsewhere in that area. Consideration should be given to finding the best locations for these potential changes.

Figure LU-IS-5: Aerial



Figure LU-IS-6: Future Land Use

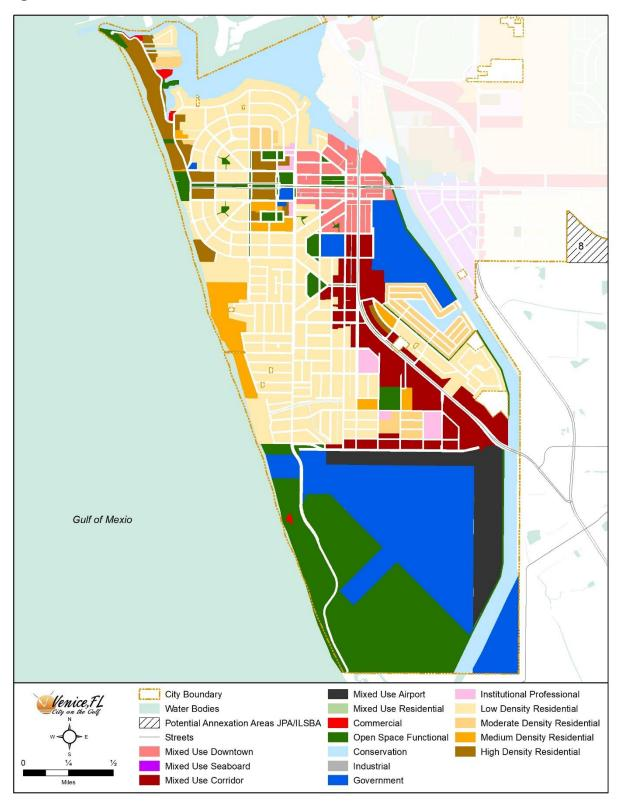
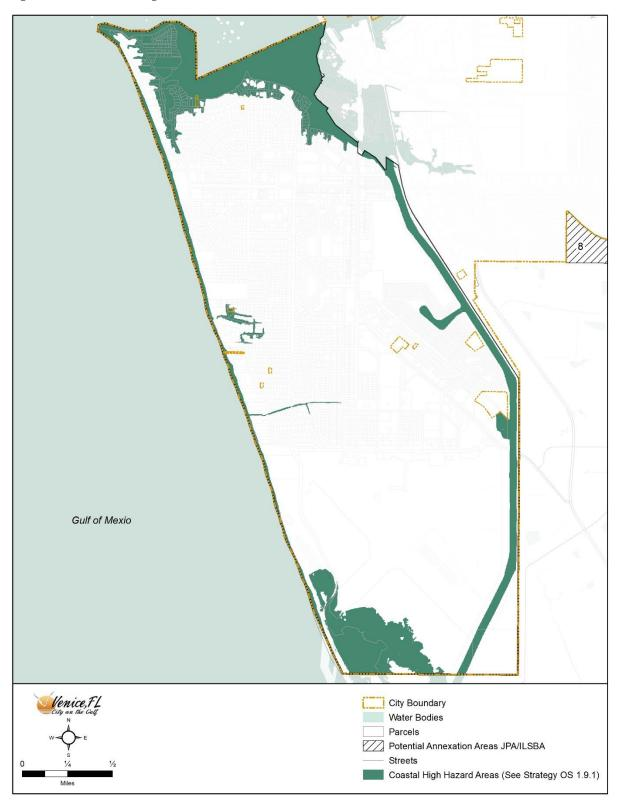
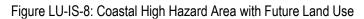
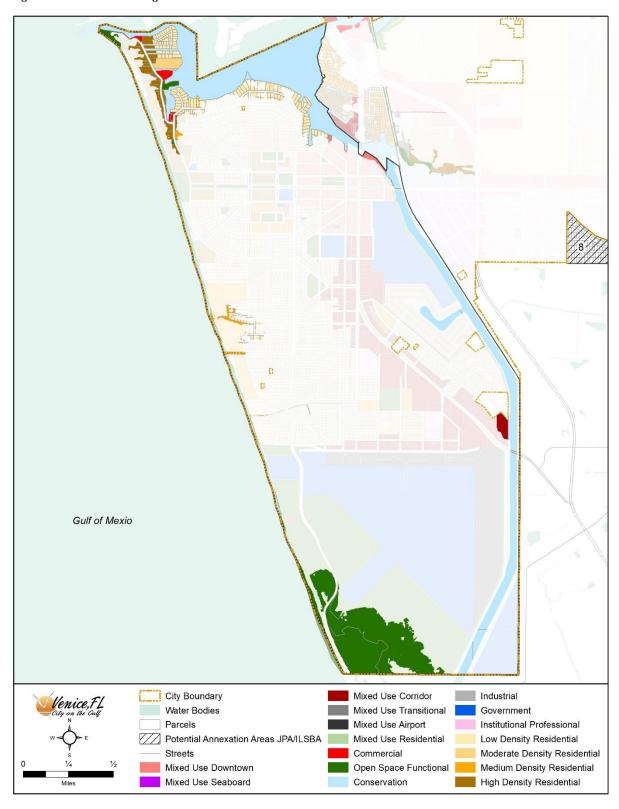


Figure LU-IS-7: Coastal High Hazard Area







This Page Intentionally Left Blank

Section IV - NEIGHBORHOODS: GATEWAY

Overview

The Gateway Neighborhood encompasses the northern portions of the city, including the original business and industrial area (Seaboard) and the "split" of US 41 (Business and Bypass). This neighborhood serves as a gateway for the Island, Pinebrook, and East Venice Avenue neighborhoods. Although industrial uses are currently located within this Neighborhood, the majority of these types of uses are envisioned to be replaced with increased mixed-use development, including commercial and residential uses.

The Gateway is generally bounded by the Intracoastal Waterway to the west and U.S. 41 Bypass to the east. Portions of this neighborhood (i.e., Seaboard) are included within the Nolen Plan (generally south of East Venice Avenue) and reflect a more traditional grid-style roadway network. The Gateway includes a broad mix of commercial, industrial, and limited residential uses. Major landmarks include:

- Ruscelletto Park
- Marina Park and Boat Ramp
- Venetian Waterway Park
- Legacy Trail and Trailhead
- Venice Train Depot
- Fisherman's Wharf Marina
- Patriots Park
- City Facilities Fire Station No. 2, Utilities Department, and Public Works
- Urban Forest



Existing Land Use and Development

The Gateway Neighborhood encompasses approximately 440 acres (gross acreage) or approximately 4.0 percent of the total city size (area) including roads/rights-of-way (ROW). The existing future land uses are displayed Table LU-GW-1. The data presented gives an overview of acreages, intensities, and densities for the Gateway Neighborhood. Comparable citywide data is presented in Table LU-GW-2.

Future Land Use

Table LU-GW-1: Gateway Neighborhood Future Land Uses

FLU	Acreages	Intensity	Density
COMMERCIAL	73	3,179,880	0
CONSERVATION	27	0	0
GOVERNMENT	10	0	0
HIGH DENSITY RESIDENTIAL	45	0	810
INDUSTRIAL	14	1,219,680	0
INSTITUTIONAL PROFESSIONAL	10	217,800	0
LOW DENSITY RESIDENTIAL	0	0	0
MEDIUM DENSITY RESIDENTIAL	10	0	130
MIXED USE CORRIDOR	13	254,826	127
MIXED USE DOWNTOWN	0	0	0
MIXED USE SEABOARD	67	1,970,001	422
MIXED USE AIRPORT	0	0	0
MIXED USE RESIDENTIAL	0	0	0
MIXED USE TRANSITIONAL	0	0	0
MODERATE DENSITY RESIDENTIAL	56	0	500
OPEN SPACE FUNCTIONAL	41	0	0
Total	366	6,842,187	1,988

Note: Within the Gateway Neighborhood, there are 74 acres of city ROW, for a total land area of 440 acres.

Table LU-GW-2: Citywide Future Land Uses

FLU	Acreages	Intensity	Density
COMMERCIAL	200	8,711,045	0
CONSERVATION	608	0	0
GOVERNMENT	649	0	0
HIGH DENSITY RESIDENTIAL	133	0	2,399
INDUSTRIAL	516	44,953,920	0
INSTITUTIONAL PROFESSIONAL	157	3,429,043	0
LOW DENSITY RESIDENTIAL	962	0	4,812
MEDIUM DENSITY RESIDENTIAL	296	0	3,849
MIXED USE CORRIDOR	629	11,402,896	5,132
MIXED USE DOWNTOWN	84	1,902,701	756
MIXED USE SEABOARD	67	1,970,001	422
MIXED USE AIRPORT	127	1,936,242	0
MIXED USE RESIDENTIAL	4,295	3,534,008	21,109
MIXED USE TRANSITIONAL	214	4,194,828	1,348
MODERATE DENSITY RESIDENTIAL	561	0	5,052
OPEN SPACE FUNCTIONAL	573	0	0
Total	10,122	82,034,684	44,880

Note: There are 887 acres of ROW citywide, for a total land area of 11,009 acres.

Key Thoroughfares

The Gateway is developed around the historic railroad and waterways. Key roadways link the Neighborhood's commercial corridors, parks, community services, public facilities, and residential neighborhoods. These roadways include:

- Venice Bypass 41
- Business 41/Tamiami Trail
- East Venice Avenue
- Albee Farm Road
- Seaboard Avenue

Unique Neighborhood Strategies

LAND USE:

Strategy LU-GW 1.1.1 - Redevelopment

The City recognizes this Neighborhood is envisioned to support redevelopment efforts including both traditional and non-traditional (i.e., mixed-use) development. The City shall support

redevelopment design in the Gateway Neighborhood to enhance its intrinsic natural, historic, and cultural characteristics. Redevelopment Strategies shall include but not be limited to the following:

- A. Consideration of Coastal High Hazard Area (CHHA)
- B. Strengthen neighborhood connections (multimodal) to the Island Neighborhood
- C. Encourage retail, service, office, limited light industrial, and residential through mixed-use development
- D. Encourage mixed-use development and development designs that support pedestrian-oriented uses; emphasis should be placed on the placement of buildings, construction of pedestrian facilities, placement of parking, and architectural designs that create active, attractive, and functional public spaces
- E. Require the installation of pedestrian realm features including but not limited to: street trees, street furniture/furnishings, and wayfinding signage
- F. Place utilities underground where feasible
- G. Potential bike/pedestrian/multi-modal access from the Seaboard area to the Island

Strategy LU-GW 1.1.2 - Mixed Use Seaboard (MUS)

The MUS comprises approximately 67 acres, generally including the historically industrial Seaboard area along US Bypass 41 and East Venice Avenue (see mixed use descriptions in the Future Land Use Element). The City may adopt a Master Plan for the Seaboard area, which will provide the blueprint for the transition of this area to mixed use. All development and redevelopment should be consistent with the Master Plan. The following shall apply for the MUS designation within the Gateway Neighborhood.

A. The minimum residential density is 9.1 dwelling units (DUs) per gross acre; the maximum residential density is 18.0 dwelling units (DUs) per gross acre. The range of dwelling units permitted in the MUS is:

Table LU-GW-3: MUS Residential Density

Number of Acres	DUs per Acre (Max)	Minimum Development %	Maximum Development %	Minimum DUs	Maximum DUs	Existing and Entitled as of 11/1/24	Remaining as of 11/1/24
67	18	10%	35%	121	422	0	422

B. The maximum non-residential intensity for the overall area is calculated based on a FAR of 0.75 (designation-wide); 2.0 (for individual sites). The range of square footage permitted in the MUS is:

Table LU-GW-4: MUS Non-Residential Intensity

Number	Area	Minimum	Maximum	Minimum	Maximum	Existing and	Remaining as
of Acres	Wide	Development %	Development %	Square Feet	Square Feet	Entitled as of	of 11/1/24
	FAR	·	·			11/1/24	
67	0.75	65%	90%	1,422,779	1,970,001	931,474	1,038,527

- C. Development and redevelopment may incorporate either a horizontal or vertical mix of uses, typically locating higher activity uses such as retail, restaurant, or similar on the ground floor, and lower intensity uses such as professional office, residential, or similar above the ground floor.
- D. The City shall develop and maintain an inventory of all public facilities and properties to ensure that structures are safe, well maintained, and optimally utilized.

E. The City shall identify, plan, and provide for the specific infrastructure needs of the Gateway Neighborhood such as stormwater and parking and develop a prioritization system based on project costs and benefit.

Strategy LU-GW 1.1.3 - Mixed Use Corridor (MUC)

The MUC within the Gateway Neighborhood comprises approximately 13 acres across only two properties (see mixed use descriptions in the Future Land Use Element). The following shall apply for the MUC designation within the Gateway Neighborhood.

A. The minimum residential density is 5.1 dwelling units (DUs) per gross acre; the maximum residential density is 13.0 dwelling units (DUs) per gross acre. The range of dwelling units permitted in the MUC is:

Table LU-GW-5: MUC Residential Density

Number of Acres	DUs per Acre	Minimum Development %	Maximum Development %	Minimum DUs	Maximum DUs	Existing and Entitled as of	Remaining as of 11/1/24
	(Max)	·	·			11/1/24	
13	13	10%	75%	17	127	94	32

B. The maximum non-residential intensity for the overall area is calculated based on a FAR of 0.50 (designation-wide); 1.0 (for individual sites). The range of square footage permitted in the MUC is:

Table LU-GW-6: MUC Non-Residential Intensity

Number	Area	Minimum	Maximum	Minimum	Maximum	Existing and	Remaining as
of Acres	Wide	Development %	Development %	Square Feet	Square Feet	Entitled as of	of 11/1/24
	FAR	·	·		·	11/1/24	
13	0.5	25%	90%	70,785	254,826	12,061	242,765

C. Development and redevelopment may incorporate either a horizontal or vertical mix of uses, typically locating higher activity uses such as retail, restaurant, or similar on the ground floor, and lower intensity uses such as professional office, residential, or similar above the ground floor.

Strategy LU-GW 1.1.4 - Mixed Use Designations and Form Based Code

All mixed use areas, excluding MUR, are implemented through Form Based Code. The implementing Code is intended to focus on the form of buildings rather than the land use; the physical character of buildings, and the relationship of buildings to each other and to the street. Specific to the Gateway Neighborhood, characteristics may include:

- A. Historic design (John Nolen Plan)
- B. Building Height
- C. Architecture
- D. Building form, massing, and setbacks
- E. Parking
- F. Mobility

Strategy LU-GW 1.1.5 - Waterfront

The City recognizes that the Venetian Waterway Park, the Legacy Trail, and the Urban Forest provide a valued community asset. The City encourages the redevelopment of properties adjacent to these assets, including properties owned by Sarasota County to use integrated waterfront

development practices including environmental and cultural resource protection, hazard mitigation, economic development, and public access.

TRANSPORTATION:

Strategy TR-GW 1.1.1 - Complete Street Elements

Multimodal transportation improvements shall be designed in a context sensitive manner and incorporate appropriate complete street principles based upon the location of the improvement within the neighborhood. Specific complete street elements to be included on a particular street segment shall be subject to evaluation and approval on a segment by segment basis. Potential candidates for complete street principles include but are not limited to items identified by "X":

Table TR-GW-1: Gateway Neighborhood Complete Street Elements and Roadway Segments

Element	US 41 / Tamiami Trail	US 41 Bypass	East Venice Avenue	Albee Farm Road	Seaboard Avenue
Bike Lanes / Sharrows	Х	X	Х	Х	Х
Sidewalks	X	Χ	Х	Х	Χ
Multi-Use Trail	X	Χ		Х	
Crosswalks	X	Χ	Х	X	Χ
Pedestrian Safety Treatments	X	Χ			
Curb Extensions / Bulb Outs		Χ			Χ
Median Islands	X	Χ	Х	X	
Shade Trees & Landscaping	X	Χ	Х	X	Χ
Linear Park / Greenway		Χ			
On-street Parking		Χ			Χ
Road Diet	Х	Х			
Lighting	Х	Χ	Х	Х	Χ

Strategy TR-GW 1.1.2 - Parking

The City will evaluate and update its current parking standards using best management practices such as Transportation Demand Management and availability of parking facilities and transit opportunities. The City will ensure that these areas have adequate parking facilities for existing and new development through the consideration and use of various means, including:

- A. On and off-site parking facilities
- B. On and off-street parking facilities
- C. Public and private parking facilities
- D. Surface and structure parking facilities
- E. Shared use and single use parking facilities
- F. Specific use parking demand analysis
- G. Alternative modes of transportation

Strategy TR-GW 1.1.3 - Pedestrian and Bicycle Connectivity

The City shall facilitate pedestrian and bicycle connectivity from the Neighborhood to the Venetian Waterway Park and Legacy Trail.

OPEN SPACE:

Strategy OS-GW 1.1.1 - Functional Open Spaces

The City will continue to coordinate with Sarasota County to promote and enhance the Legacy Trail and City's Venetian Waterway Park. The City will investigate development opportunities for those properties located between the Waterway Park and private lands fronting Seaboard Avenue which could further enhance Functional Open Space within this Neighborhood.

Strategy OS-GW 1.1.2 – Open Space Enhancement

The City shall focus first on connectivity to the Venetian Waterway Park and Legacy Trail as well as adding new amenities within existing parks and trails.

INFRASTRUCTURE:

Strategy IN-GW 1.1.1 - Identified Enhancements

The City recognizes the need for increased stormwater controls and measures, parking, and streetscape improvements to maximize the utilization of properties in the Neighborhood.

AREAS FOR FUTURE CONSIDERATION:

The following topics have been identified but not included within this planning horizon. However, changing conditions may require their consideration:

- A. Use of City owned property to facilitate change/maximize use for properties in the Neighborhood
- B. Public / private partnerships to facilitate affordable housing
- C. Improvement of water quality in the Intracoastal Waterway through implementation of the Seaboard Area Master Plan
- D. Alternative multi-modal access from the Gateway Neighborhood to the Island
- E. Potential future relocation of the City's Water Plant

Figure LU-GW-1: Aerial

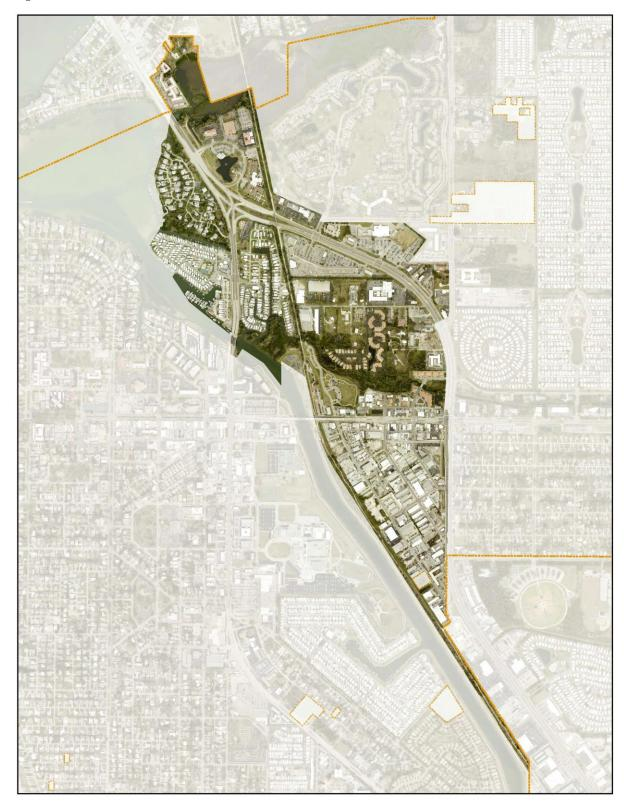


Figure LU-GW-2: Future Land Use

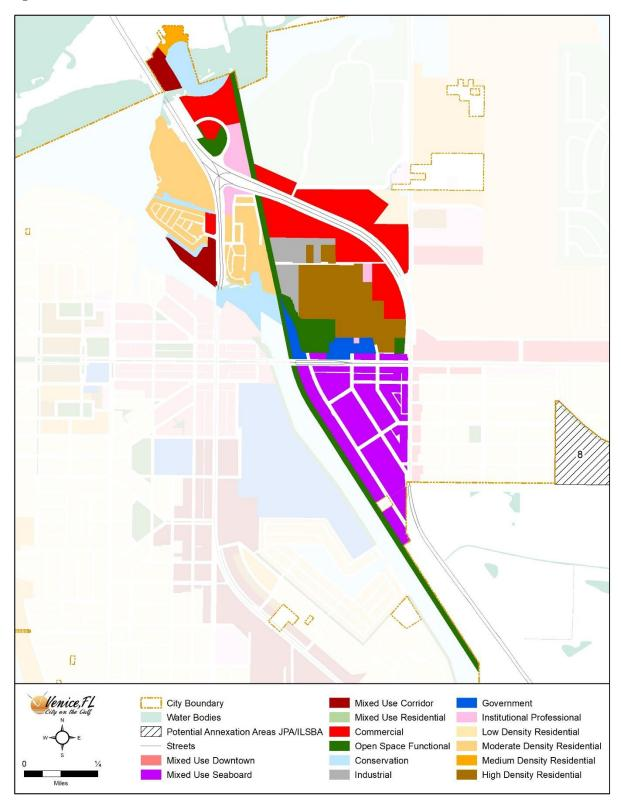
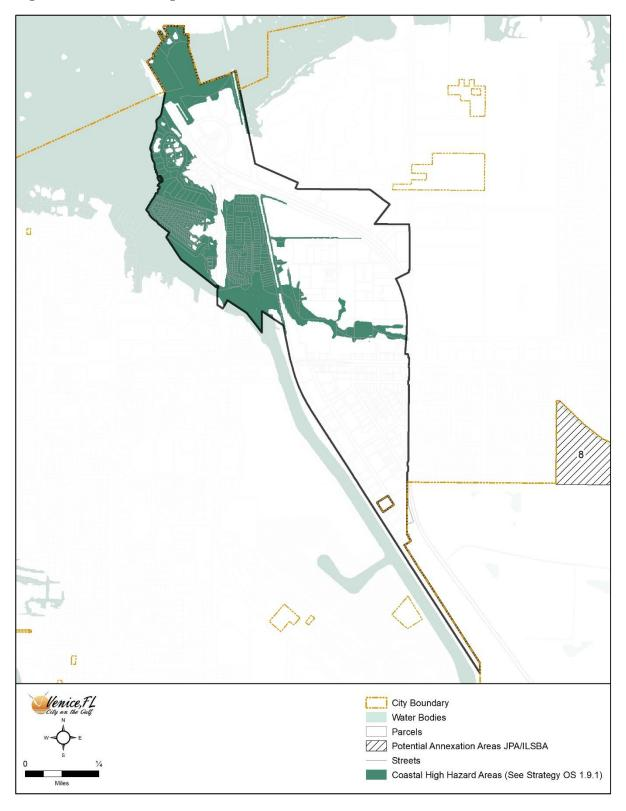


Figure LU-GW-3: Coastal High Hazard Area



G City Boundary Mixed Use Corridor Industrial Water Bodies Mixed Use Transitional Government Potential Annexation Areas JPA/ILSBA Mixed Use Airport Institutional Professional

Mixed Use Residential

Open Space Functional

Commercial

Conservation

Figure LU-GW-4: Coastal High Hazard Area Identified with Future Land Use

Parcels

Streets

Mixed Use Downtown

Mixed Use Seaboard

Low Density Residential

High Density Residential

Moderate Density Residential

Medium Density Residential

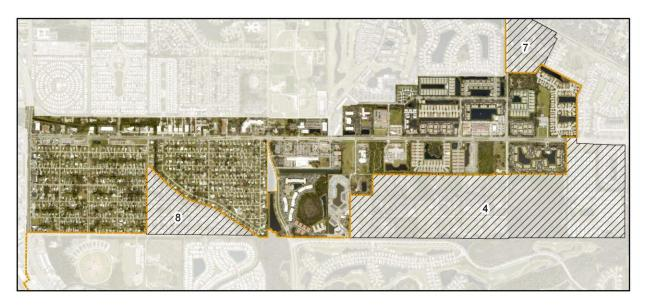
This Page Intentionally Left Blank

Section IV - NEIGHBORHOODS: EAST VENICE AVENUE

Overview

The East Venice Avenue Neighborhood is a predominantly residential area with significant commercial activity along East Venice Avenue and serves as an eastern gateway into the City. This Neighborhood is bordered along its northern boundary by the Pinebrook Neighborhood, and the Gateway Neighborhood to the west. Major landmarks include:

- Edgewood Residential District (John Nolen)
- East Gate Residential District
- Venice Commons Shopping Center
- Aston Gardens



Existing Land Use and Development

The East Venice Avenue Neighborhood encompasses 564 acres (gross acreage) or approximately 5.1 percent of the total city size (area) including roads/rights-of-way (ROW). The existing future land uses are displayed Table LU-EV-1. The data presented gives an overview of acreages, intensities, and densities for the East Venice Avenue Neighborhood. Comparable citywide data is presented in Table LU-EV-2.

Future Land Use

Table LU-EV-1: East Venice Avenue Neighborhood Future Land Uses

FLU	Acreages	Intensity	Density
COMMERCIAL	94	4,094,640	0
CONSERVATION	0	0	0
GOVERNMENT	20	0	0
HIGH DENSITY RESIDENTIAL	0	0	0
INDUSTRIAL	0	0	0
INSTITUTIONAL PROFESSIONAL	37	807,167	0
LOW DENSITY RESIDENTIAL	167	0	835
MEDIUM DENSITY RESIDENTIAL	92	0	1,196
MIXED USE CORRIDOR	0	0	0
MIXED USE DOWNTOWN	0	0	0
MIXED USE SEABOARD	0	0	0
MIXED USE AIRPORT	0	0	0
MIXED USE RESIDENTIAL	58	50,328	289
MIXED USE TRANSITIONAL	0	0	0
MODERATE DENSITY RESIDENTIAL	33	0	295
OPEN SPACE FUNCTIONAL	2	0	0
Total	503	4,952,135	2,615

Note: Within the East Venice Avenue Neighborhood, there are 61 acres of city ROW, for a total land area of 564 acres.

Table LU-EV-2: Citywide Future Land Uses

FLU	Acreages	Intensity	Density
COMMERCIAL	200	8,711,045	0
CONSERVATION	608	0	0
GOVERNMENT	649	0	0
HIGH DENSITY RESIDENTIAL	133	0	2,399
INDUSTRIAL	516	44,953,920	0
INSTITUTIONAL PROFESSIONAL	157	3,429,043	0
LOW DENSITY RESIDENTIAL	962	0	4,812
MEDIUM DENSITY RESIDENTIAL	296	0	3,849
MIXED USE CORRIDOR	629	11,402,896	5,132
MIXED USE DOWNTOWN	84	1,902,701	756
MIXED USE SEABOARD	67	1,970,001	422
MIXED USE AIRPORT	127	1,936,242	0
MIXED USE RESIDENTIAL	4,295	3,534,008	21,109
MIXED USE TRANSITIONAL	214	4,194,828	1,348
MODERATE DENSITY RESIDENTIAL	561	0	5,052
OPEN SPACE FUNCTIONAL	573	0	0
Total	10,122	82,034,684	44,880

Note: There are 887 acres of ROW citywide, for a total land area of 11,009 acres.

Key Thoroughfares

The East Venice Avenue Neighborhood is generally developed along East Venice Avenue; however, it is also accessed by:

- US 41 Bypass
- Pinebrook Road
- Auburn Road

Unique Neighborhood Strategies

LAND USE:

Strategy LU-EV 1.1.1 - Redevelopment

The City recognizes this Neighborhood is primarily developed with minimal opportunities for new development. The City supports the redevelopment of underutilized properties to encourage a diversity of non-residential uses capable of supporting the adjacent residential areas. In support of this Strategy, the City shall utilize the Land Development Code to require that redevelopment projects are consistent with the historical character of those portions of the East Venice Avenue Neighborhood (i.e., Edgewood, East Gate), specifically regarding:

- A. Historic grid street patterns established by the Nolen Plan
- B. Building massing, form, layout, and setbacks

Strategy LU-EV 1.1.2 - Mixed Use Residential (MUR)

The MUR within the East Venice Avenue Neighborhood comprises approximately 58 acres generally including a mix of non-residential uses and adjacent, supporting residential uses centered on East Venice Avenue (see mixed use descriptions in the Future Land Use Element). The following shall apply for the MUR designation:

A. The minimum residential density is 1.0; the maximum residential density is 5.0 dwelling units (DUs) per gross acre. The range of dwelling units permitted in the MUR is:

Table LU-EV-3: MUR Residential Density

	Number of Acres	DUs per Acre (Max)	Minimum Development %	Maximum Development %	Minimum DUs	Maximum DUs	Existing and Entitled as of 11/1/24	Remaining as of 11/1/24
ı		(IVIGA)						
	58	5	95%	100%	274	289	438	-149

For Maximum Dus, see LU 1.2.16.5 specific to those existing PUDs that exceed current MUR and PUD Code standards

B. The maximum non-residential intensity for the overall area is calculated based on a FAR of 0.40 (designation-wide); 0.25 (for individual sites). The range of square footage permitted in the MUR is:

Table LU-EV-4: MUR Non-Residential Intensity

I	Number	Area	Minimum	Maximum	Minimum	Maximum	Existing and	Remaining as
١	of Acres	Wide	Development %	Development %	Square Feet	Square Feet	Entitled as of	of 11/1/24
		FAR	·	·		·	11/1/24	
Ī	58	0.40	0%	5%	0	50,328	60,597	-10,269

For Maximum Dus, see LU 1.2.16.5 specific to those existing PUDs that exceed current MUR and PUD Code standards

C. Specific to Open Space, see LU 1.2.16.6.c.

TRANSPORTATION:

Strategy TR-EV 1.1.1 - Complete Street Elements

Multimodal transportation improvements shall be designed in a context sensitive manner and incorporate appropriate complete street principles based upon the location of the improvement within the neighborhood. Specific complete street elements to be included on a particular street segment shall be subject to evaluation and approval on a segment by segment basis. Potential candidates for complete street principles include but are not limited to items identified by "X".

Table TR-EV-1: East Venice Avenue Neighborhood Complete Street Elements and Roadway Segments

Element	East Venice Avenue	Pinebrook Road	Auburn Road
Bike Lanes / Sharrows	X	Χ	X
Sidewalks	X	Χ	X
Multi-Use Trail		Χ	
Crosswalks	X	Χ	X
Pedestrian Safety Treatments	X		
Curb Extensions / Bulb Outs			
Median Islands	X	Χ	X
Shade Trees & Landscaping	X	Χ	X
Linear Park / Greenway			
On-street Parking			
Road Diet		·	
Lighting	Х	Χ	X

Strategy TR-EV 1.1.2 - Driveway Connections

The City shall discourage the installation of additional driveway connections along East Venice Avenue, except where no other legal access may be provided, minimizing curb cuts. The City shall utilize appropriate access management strategies (i.e. location and spacing of permitted driveways) based on the roadway's functional characteristics, surrounding land uses, and the roadway's user. In support of this Strategy, the City encourages the use of cross-access between properties/uses and the sharing of existing driveways providing for more efficient access management standards.

AREAS FOR FUTURE CONSIDERATION:

The following topics have been identified but not included within this planning horizon. However, changing conditions may require their consideration:

A. The City may consider discussing possible limited expansion of the potential annexation areas as provided by the JPA/ILSBA.

Figure LU-EV-2: Aerial

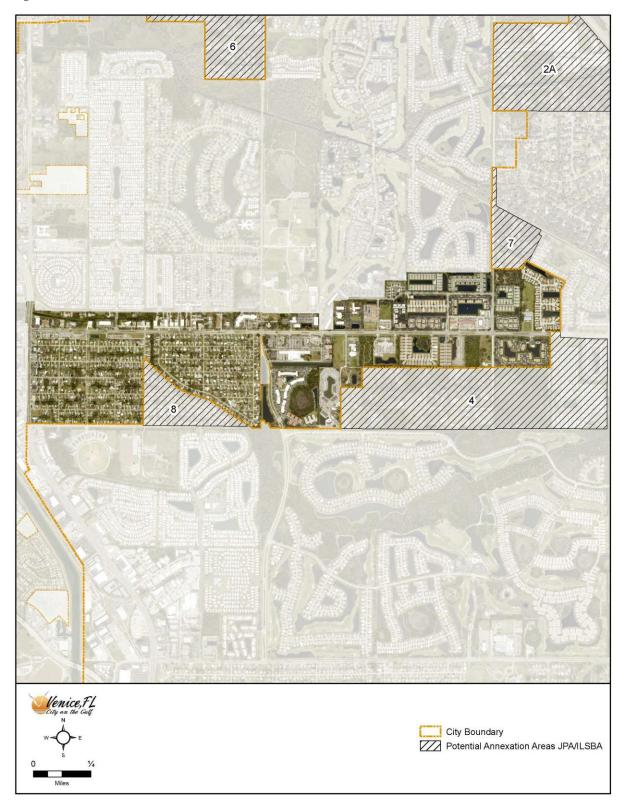


Figure LU-EV-3: Future Land Use

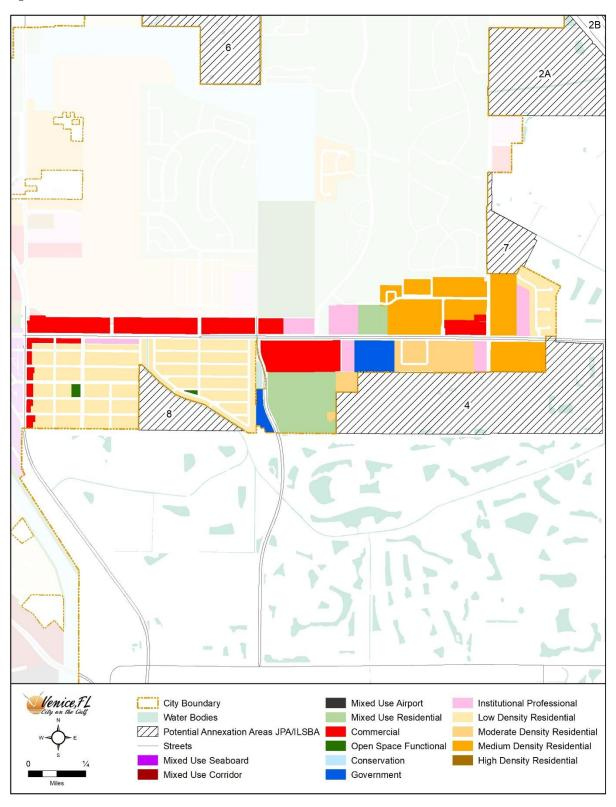
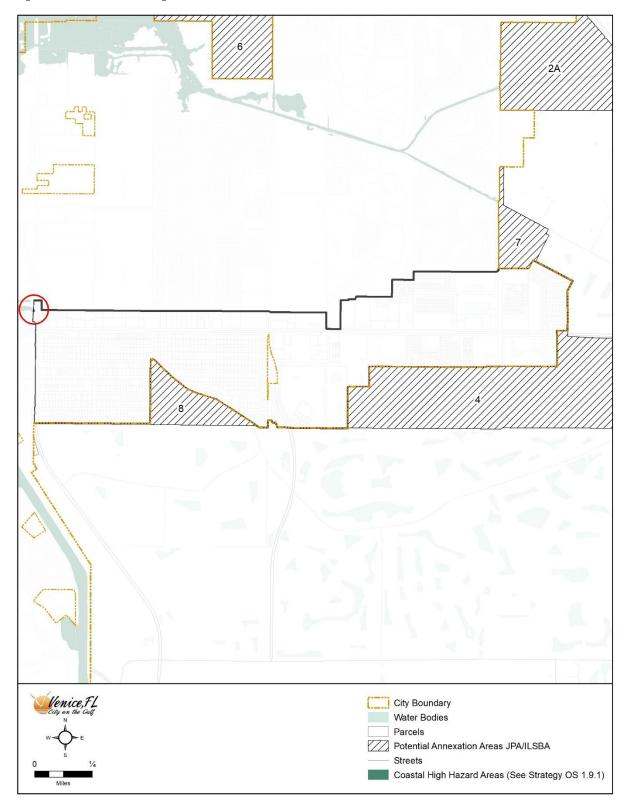


Figure LU-EV-3: Coastal High Hazard Area



No Underlying FLU Desgination in CHHA Area (In ROW) City Boundary Mixed Use Corridor Industrial Water Bodies Mixed Use Transitional Government Parcels Mixed Use Airport Institutional Professional Potential Annexation Areas JPA/ILSBA Mixed Use Residential Low Density Residential Streets Commercial Moderate Density Residential Mixed Use Downtown Open Space Functional Medium Density Residential Mixed Use Seaboard Conservation High Density Residential

Figure LU-EV-4: Coastal High Hazard Area Identified with Future Land Use

This Page Intentionally Left Blank

Section IV – NEIGHBORHOODS: PINEBROOK

Overview

The Pinebrook Neighborhood lies east of U.S. 41 Bypass, north of East Venice Avenue, south of Laurel Road, and west of I-75. City parks are a key feature of this neighborhood. Wellfield Park, Pinebrook Park, and the Curry Creek Preserve are located here.



Existing Land Use and Development

The Pinebrook Neighborhood encompasses approximately 2,421 acres (gross acreage) or approximately 22.0 percent of the total city size (area) including roads/rights-of-way (ROW). The existing future land uses are displayed Table LU-PB-1. The data presented gives an overview of acreages, intensities, and densities for the Pinebrook Neighborhood. Comparable citywide data is presented in Table LU-PB-2.

Future Land Use

Table LU-PB-1: Pinebrook Neighborhood Future Land Uses

FLU	Acreages	Intensity	Density
COMMERCIAL	22	958,320	0
CONSERVATION	224	0	0
GOVERNMENT	2	0	0
HIGH DENSITY RESIDENTIAL	4	0	72
INDUSTRIAL	0	0	0
INSTITUTIONAL PROFESSIONAL	79	1,731,074	0
LOW DENSITY RESIDENTIAL	85	0	427
MEDIUM DENSITY RESIDENTIAL	98	0	1,272
MIXED USE CORRIDOR	0	0	0
MIXED USE DOWNTOWN	0	0	0
MIXED USE SEABOARD	0	0	0
MIXED USE AIRPORT	0	0	0
MIXED USE RESIDENTIAL	1,271	1,107,656	6,357
MIXED USE TRANSITIONAL	0	0	0
MODERATE DENSITY RESIDENTIAL	329	0	2,961
OPEN SPACE FUNCTIONAL	79	0	0
Total	2,194	3,797,051	11,089

Note: Within the Pinebrook Neighborhood, there are 227 acres of city ROW, for a total land area of 2,421 acres.

Table LU-PB-2: Citywide Future Land Uses

FLU	Acreages	Intensity	Density
COMMERCIAL	200	8,711,045	0
CONSERVATION	608	0	0
GOVERNMENT	649	0	0
HIGH DENSITY RESIDENTIAL	133	0	2,399
INDUSTRIAL	516	44,953,920	0
INSTITUTIONAL PROFESSIONAL	157	3,429,043	0
LOW DENSITY RESIDENTIAL	962	0	4,812
MEDIUM DENSITY RESIDENTIAL	296	0	3,849
MIXED USE CORRIDOR	629	11,402,896	5,132
MIXED USE DOWNTOWN	84	1,902,701	756
MIXED USE SEABOARD	67	1,970,001	422
MIXED USE AIRPORT	127	1,936,242	0
MIXED USE RESIDENTIAL	4,295	3,534,008	21,109
MIXED USE TRANSITIONAL	214	4,194,828	1,348
MODERATE DENSITY RESIDENTIAL	561	0	5,052
OPEN SPACE FUNCTIONAL	573	0	0
Total	10,122	82,034,684	44,880

Note: There are 887 acres of ROW citywide, for a total land area of 11,009 acres.

Key Thoroughfares

The Pinebrook Neighborhood is generally developed along Pinebrook Road running in a north/south direction and includes other major thoroughfares:

- Albee Farm Road
- Auburn Road
- Edmondson Road

Unique Neighborhood Strategies

LAND USE:

Strategy LU-PB 1.1.1 - Neighborhood Open Space Protection

The City shall require that functional and conservation open spaces within existing residential developments including those zoned Planned Unit Development (PUD) be protected from redevelopment and infill development which may negatively affect their use. Reduction and or elimination of open spaces developed consistent with the underlying PUD zoning shall not be supported by the City.

Strategy LU-PB 1.1.2 - Mixed Use Residential (MUR)

The MUR within the Pinebrook Neighborhood comprises approximately 1,271 acres generally including residential areas west of I-75 and along Pinebrook Road (see mixed use descriptions in the Future Land Use Element). The following shall apply for the MUR designation:

A. The minimum residential density is 1.0 dwelling units (DUs) per gross acre; maximum residential density is 5.0 DUs per gross acre. The range of dwelling units permitted in the MUR is:

Table LU-PB-3: MUR Residential Density

	Number of Acres	DUs per Acre	Minimum Development %	Maximum Development %	Minimum DUs	Maximum DUs	Existing and Entitled as of	Remaining as of 11/1/24
		(Max)	·	·			11/1/24	
Ī	1,271	5	95%	100%	6,039	6,357	4,528	1,829

B. The maximum non-residential intensity for the overall area is calculated based on a FAR of 0.40 (designation-wide); 0.25 (for individual sites). The range of square footage permitted in the MUR is:

Table LU-PB-4: MUR Non-Residential Intensity

Number	Area	Minimum	Maximum	Minimum	Maximum	Existing and	Remaining as
of Acres	Wide	Development %	Development %	Square Feet	Square Feet	Entitled as of	of 11/1/24
	FAR	·				11/1/24	
1,271	0.40	0%	5%	0	1,107,656	82,640	1,025,016

C. Specific to Open Space, see LU 1.2.16.6.c.

TRANSPORTATION:

Strategy TR-PB 1.1.1 - Complete Street Elements

Multimodal transportation improvements shall be designed in a context sensitive manner and incorporate appropriate complete street principles based upon the location of the improvement within the neighborhood. Specific complete street elements to be included on a particular street segment shall be subject to evaluation and approval on a segment by segment basis. Potential candidates for complete street principles include but are not limited to items identified by "X".

Table TR-PB-1: Pinebrook Neighborhood Complete Street Elements and Roadway Segments

Element	Pinebrook Avenue	Albee Farm Road	Auburn Road	Edmonson Road
Bike Lanes / Sharrows	Х	Х	Х	Х
Sidewalks	Χ	Χ	X	Х
Multi-Use Trail	X			Χ
Crosswalks	X	X	X	Χ
Pedestrian Safety Treatments	X	X		Χ
Curb Extensions / Bulb Outs				
Median Islands	X	Х	X	Х
Shade Trees & Landscaping	X	Х	X	Х
Linear Park / Greenway				
On-street Parking				
Road Diet				
Lighting	Х	X	X	X

Strategy TR-PB 1.1.2 - Roadway Improvements

To achieve complete street elements, improvement to roadways may need to incorporate additional travel lanes, sidewalks, bicycle lanes, and other street improvements.

OPEN SPACE:

Strategy OS-PB 1.1.1 - Park Preservation

Consistent with the Parks Master Plan, the City shall preserve the public open spaces, both functional and conservation, including Curry Creek Preserve, Wellfield Park, and Pinebrook Park. Parks may also be expanded to address the needs identified in the Parks Master Plan. In addition, portions of existing and or proposed parks may be utilized for City government uses.

Strategy OS-PB 1.1.2 - Open Space Connectivity

The City shall preserve and enhance the existing connectivity features for both wildlife and humans within the open space areas of this Neighborhood. This strategy may be provided through, but not limited to, obtaining conservation easements, transfer of development rights, and property acquisitions.

AREAS FOR FUTURE CONSIDERATION:

The following topics have been identified but are not included within this planning horizon. However, changing conditions may require their consideration:

- A. The City may consider discussing possible limited expansion of the potential annexation areas as provided by the JPA/ILSBA.
- B. Growth, development, and the Honore extension may cause Pinebrook Road to reach an unacceptable LOS between Edmondson Road and East Venice Avenue that will require improvements.

Figure LU-PB-2: Aerial

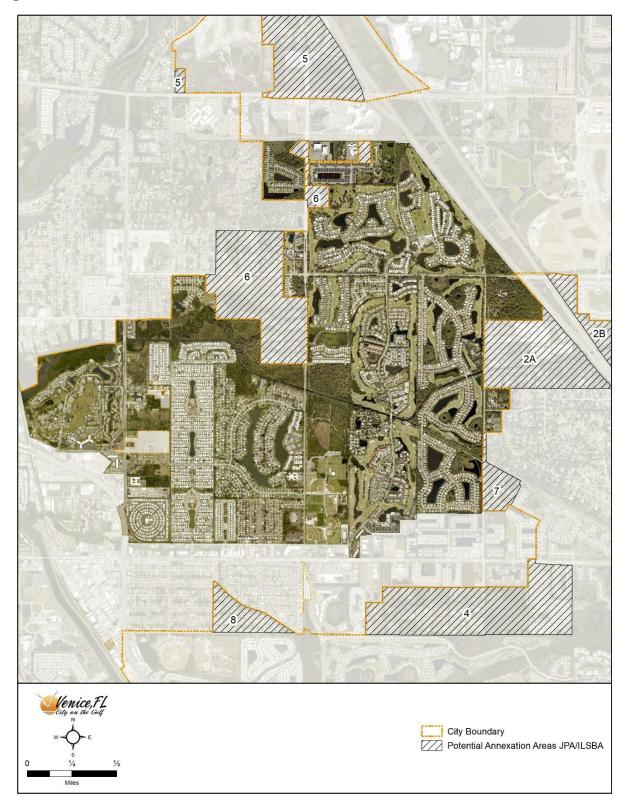


Figure LU-PB-3: Future Land Use

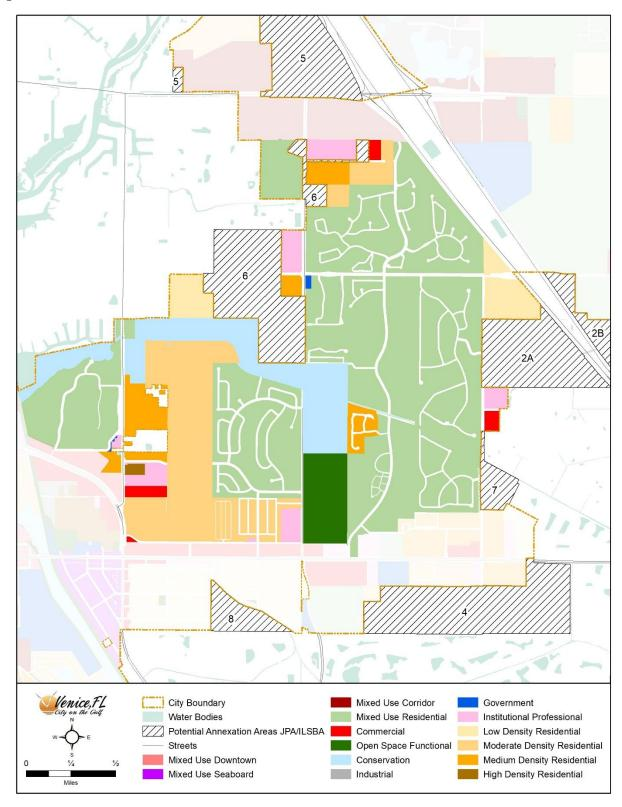
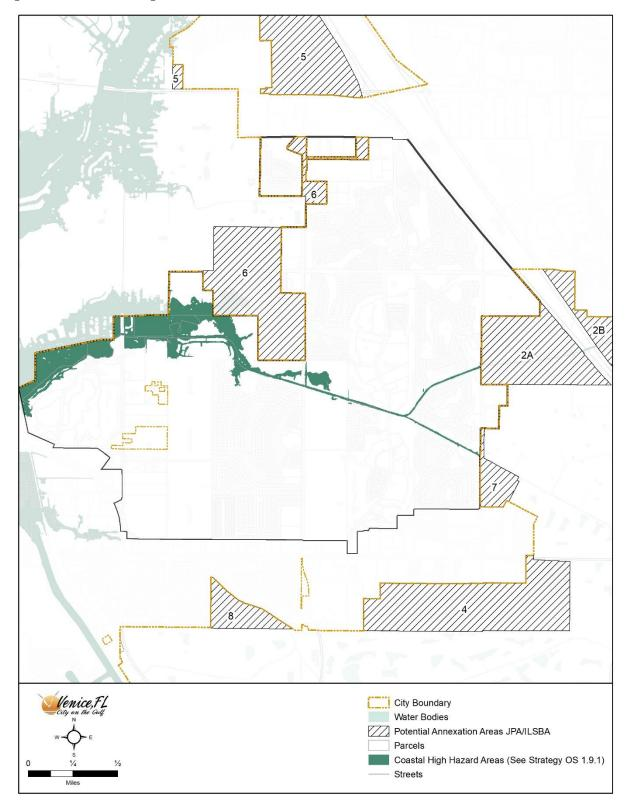
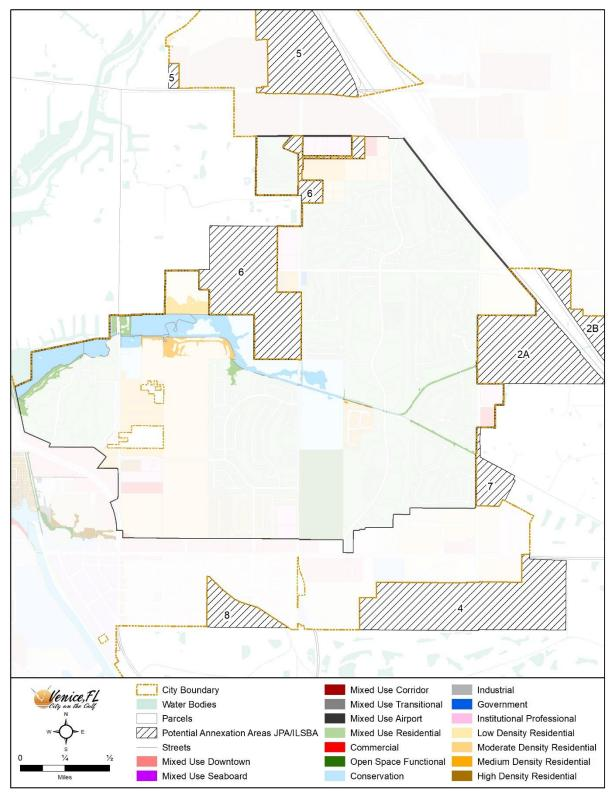


Figure LU-PB-4: Coastal High Hazard Area







This Page Intentionally Left Blank

Section IV – NEIGHBORHOODS: LAUREL ROAD

Overview

The Laurel Road Neighborhood serves as a gateway from Interstate 75 to a number of neighborhoods, including Knights Trail, Northeast Venice, and Pinebrook. This neighborhood has experienced a mix of both residential and non-residential development. The commercial uses within this Neighborhood were initially considered to serve the needs of the Knights Trail (Triple Diamond Industrial Park) and Laurel Road residential communities. However, planned developments within the city, development surrounding the city (Sarasota County), and the addition of the Northeast Park emphasize a further need for non-residential land uses. Some of the major developments in the area include:

- Plaza Venezia
- Mirasol (formerly Portofino)
- Sarasota Memorial Hospital-Venice
- Cassata Lakes
- The Reserve at Venice



Existing Land Use and Development

The Laurel Road Neighborhood encompasses approximately 496 acres (gross acreage) or approximately 4.5% percent of the total city size (area) including roads/rights-of-way (ROW). The existing future land uses are displayed Table LU-LR-1. The data presented gives an overview of acreages, intensities, and densities for the Pinebrook Neighborhood. Comparable citywide data is presented in Table LU-LR-2.

Future Land Use

Table LU-LR-1: Laurel Road Neighborhood Future Land Uses

FLU	Acreages	Intensity	Density
COMMERCIAL	0	0	0
CONSERVATION	0	0	0
GOVERNMENT	71	0	0
HIGH DENSITY RESIDENTIAL	0	0	0
INDUSTRIAL	0	0	0
INSTITUTIONAL PROFESSIONAL	0	0	0
LOW DENSITY RESIDENTIAL	0	0	0
MEDIUM DENSITY RESIDENTIAL	0	0	0
MIXED USE CORRIDOR	317	6,213,834	2,061
MIXED USE DOWNTOWN	0	0	0
MIXED USE SEABOARD	0	0	0
MIXED USE AIRPORT	0	0	0
MIXED USE RESIDENTIAL	0	0	0
MIXED USE TRANSITIONAL	0	0	0
MODERATE DENSITY RESIDENTIAL	72	0	648
OPEN SPACE FUNCTIONAL	5	0	0
Total	465	6,213,834	2,709

Note: Within the Laurel Road Neighborhood, there are 31 acres of city ROW, for a total land area of 496 acres.

Table LU-LR-2: Citywide Future Land Uses

FLU	Acreages	Intensity	Density
COMMERCIAL	200	8,711,045	0
CONSERVATION	608	0	0
GOVERNMENT	649	0	0
HIGH DENSITY RESIDENTIAL	133	0	2,399
INDUSTRIAL	516	44,953,920	0
INSTITUTIONAL PROFESSIONAL	157	3,429,043	0
LOW DENSITY RESIDENTIAL	962	0	4,812
MEDIUM DENSITY RESIDENTIAL	296	0	3,849
MIXED USE CORRIDOR	629	11,402,896	5,132
MIXED USE DOWNTOWN	84	1,902,701	756
MIXED USE SEABOARD	67	1,970,001	422
MIXED USE AIRPORT	127	1,936,242	0
MIXED USE RESIDENTIAL	4,295	3,534,008	21,109
MIXED USE TRANSITIONAL	214	4,194,828	1,348
MODERATE DENSITY RESIDENTIAL	561	0	5,052
OPEN SPACE FUNCTIONAL	573	0	0
Total	10,122	82,034,684	44,880

Note: There are 887 acres of ROW citywide, for a total land area of 11,009 acres.

Key Thoroughfares

Development in this Neighborhood is generally served by the Laurel Road corridor and its connection to both U.S. 41 and I-75. The increase in surrounding development has raised transportation concerns. As a result, Laurel Road is being expanded to four lanes from Knights Trail Road to Jacaranda Boulevard and a connection between Knights Trail Road to Lorraine Road is being planned. These improvements will enhance mobility for this Neighborhood. The primary thoroughfares in the Neighborhood include:

- Pinebrook Road
- Honore Avenue
- Laurel Road
- I-75
- Knights Trail Road

Unique Neighborhood Strategies

LAND USE:

Strategy LU-LR 1.1.1 - Mixed Use Corridor (MUC)

The MUC within the Laurel Road Neighborhood comprises approximately 294 acres generally including property along Laurel Road at the I-75 interchange (see mixed-use descriptions in the Future Land Use Element). The following shall apply for the MUC designation:

A. The minimum residential density is 5.1; the maximum residential density is 13.0 dwelling units (DUs) per gross acre. The range of dwelling units permitted in the MUC is:

Table LU-LR-2: MUC Residential Density

Number of Acres	DUs per Acre	Minimum Development %	Maximum Development %	Minimum DUs	Maximum DUs	Existing and Entitled as of	Remaining as of 11/1/24
	(Max)					11/1/24	
317	13	10%	50%	412	2,061	1,208	853

B. The maximum non-residential intensity for the overall area is calculated based on a FAR of 0.50 (designation-wide); 1.0 (for individual sites). The range of square footage permitted in the MUC is:

Table LU-LR-3: MUC Non-Residential Intensity

Number of Acres	Area Wide	Minimum Development %	Maximum Development %	Minimum Square Feet	Maximum Square Feet	Existing and Entitled as of	Remaining as of 11/1/24
	FAR					11/1/24	
317	0.50	50%	90%	3,452,130	6,213,834	3,557,058	2,656,776

C. For properties zoned ILW or PID with existing industrial uses prior to the adoption of the new Land Development Code through Ordinance No. 2022-15, such uses may be maintained and expanded. No new industrial uses may occur on these properties.

Strategy LU-LR 1.1.2 - Horizontal Mixed Use

Horizontal and vertical mixed-use developments shall be encouraged in the Laurel Road Neighborhood. The City supports primarily horizontal mixed use as an alternative form of development, although conventional, suburban-style development with increased building setbacks is also permitted.

Strategy LU-LR 1.1.3 - Multifamily Focus

The City shall promote mixed use to provide a variety of housing within this Neighborhood based on existing and proposed employment opportunities.

TRANSPORTATION:

Strategy TR-LR 1.1.1- Complete Street Elements

Multimodal transportation improvements shall be designed in a context sensitive manner and incorporate appropriate complete street principles based upon the location of the improvement within the neighborhood. Specific complete street elements to be included on a particular street segment shall be subject to evaluation and approval on a segment by segment basis. Potential candidates for complete street principles include but are not limited to items identified by "X".

Table TR-LR-1: Laurel Road Neighborhood Complete Street Elements and Roadway Segments

Element	Pinebrook Road	Honore Avenue	Laurel Road	Knights Trail Road
Bike Lanes / Sharrows	Χ	Χ	Χ	X
Sidewalks	Х	Χ	Χ	X
Multi-Use Trail	Χ	Χ	Χ	X
Crosswalks	Χ	Χ	Χ	X
Pedestrian Safety Treatments	Х	Х	Χ	Х
Curb Extensions / Bulb Outs				
Median Islands	Х	Х	Χ	Х
Shade Trees & Landscaping	Х	Х	Χ	Х
Linear Park / Greenway				
On-street Parking				
Road Diet				
Lighting	X	Χ	Χ	X

Figure TR-LR-1: Complete Streets (graphic for illustrative purposes only)



Strategy TR-LR 1.1.2 - Gateway Features

The City shall reinforce and enhance the Laurel Road Neighborhood as a gateway to the City of Venice by designing and installing community gateway features. The City shall work with the Florida Department of Transportation (FDOT) and/or private property owners to provide a location for such gateway features. Gateway features may incorporate the following design and development elements:

- Streetscape improvements
- Public art
- Signage
- Landscape/architectural themes



Figure TR-LR-2: Gateway Signage (graphic for illustrative purposes only)

AREAS FOR FUTURE CONSIDERATION:

The following topics have been identified but not included within this planning horizon. However, changing conditions may require their consideration:

A. The City may consider discussing possible limited expansion of the potential annexation areas as provided by the JPA/ILSBA.

Figure LU-LR-2: Aerial

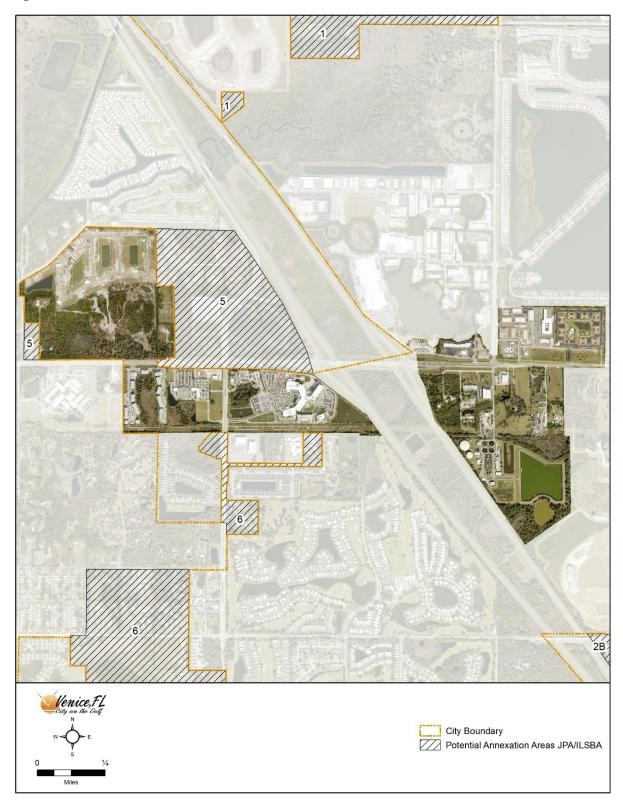


Figure LU-LR-3: Future Land Use

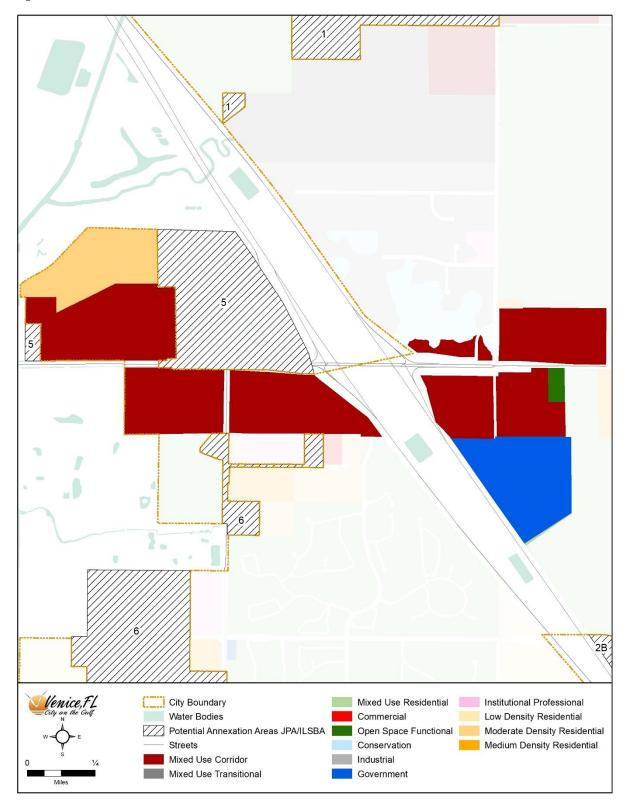


Figure LU-LR-4: Coastal High Hazard Area

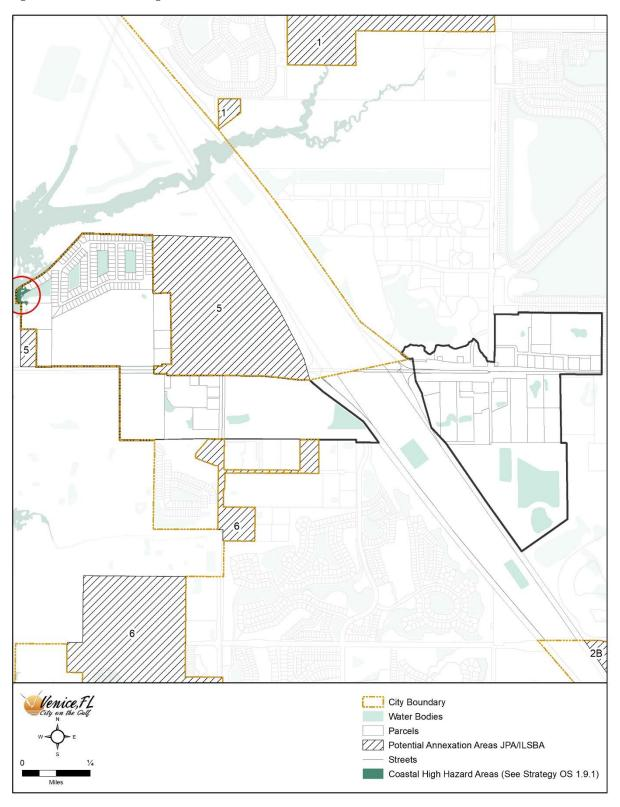
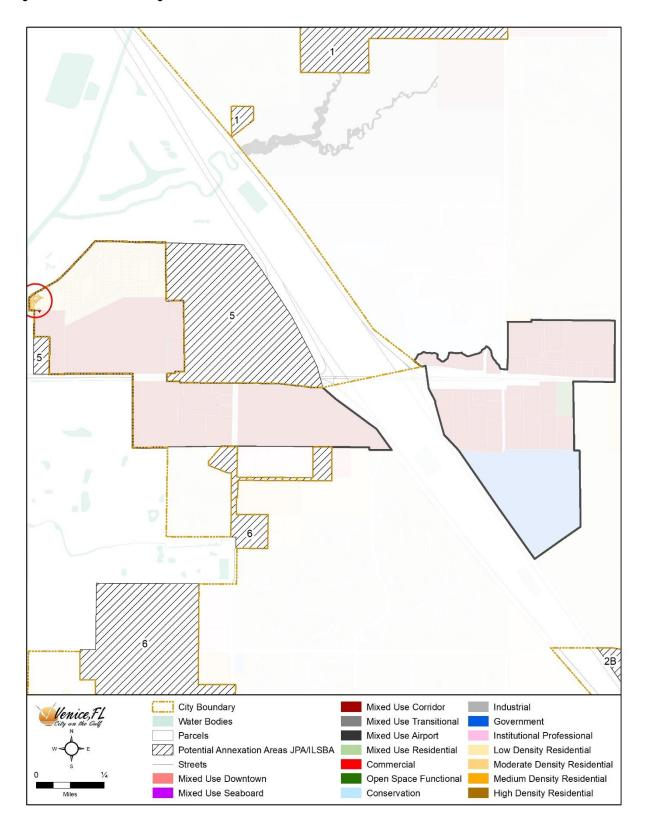


Figure LU-LR-5: Coastal High Hazard Area Identified with Future Land Use



Section IV - NEIGHBORHOODS: NORTHEAST

Overview

The Northeast Neighborhood is the largest of the neighborhoods by land area and generally includes all of the residential areas east of Interstate 75 extending to the Myakka River. This Neighborhood is bordered along its western boundary by both the Laurel Road and the Knights Trail Neighborhoods. This Neighborhood has experienced the majority of the City's residential growth and currently includes the following active residential communities (developed and/or approved for development):

- Venetian Golf and River Club
- Milano
- Toscana Isles
- Willow Chase
- Vistera
- Vicenza
- Venice Woodlands
- Palencia



Existing Land Use and Development

The Northeast Neighborhood encompasses approximately 2,922 acres (gross acreage) or approximately 26.5 percent of the total City size (area) including roads/rights-of-way (ROW). The existing future land uses are displayed Table LU-NE-1. The data presented gives an overview of acreages, intensities, and densities for the Northeast Neighborhood. Comparable citywide data is presented in Table LU-NE-2.

Future Land Use

Table LU-NE-1: Northeast Neighborhood Future Land Uses

FLU	Acreages	Intensity	Density
COMMERCIAL	5	233,046	0
CONSERVATION	0	0	0
GOVERNMENT	4	0	0
HIGH DENSITY RESIDENTIAL	0	0	0
INDUSTRIAL	0	0	0
INSTITUTIONAL PROFESSIONAL	0	0	0
LOW DENSITY RESIDENTIAL	131	0	655
MEDIUM DENSITY RESIDENTIAL	23	0	302
MIXED USE CORRIDOR	0	0	0
MIXED USE DOWNTOWN	0	0	0
MIXED USE SEABOARD	0	0	0
MIXED USE AIRPORT	0	0	0
MIXED USE RESIDENTIAL	2,648	2,306,763	13,239
MIXED USE TRANSITIONAL	0	0	0
MODERATE DENSITY RESIDENTIAL	0	0	0
OPEN SPACE FUNCTIONAL	10	0	0
Total	2,821	2,539,809	14,196

Note: Within the Northeast Neighborhood, there are 101 acres of city ROW, for a total land area of 2,922 acres.

Table LU-NE-2: Citywide Future Land Uses

FLU	Acreages	Intensity	Density
COMMERCIAL	200	8,711,045	0
CONSERVATION	608	0	0
GOVERNMENT	649	0	0
HIGH DENSITY RESIDENTIAL	133	0	2,399
INDUSTRIAL	516	44,953,920	0
INSTITUTIONAL PROFESSIONAL	157	3,429,043	0
LOW DENSITY RESIDENTIAL	962	0	4,812
MEDIUM DENSITY RESIDENTIAL	296	0	3,849
MIXED USE CORRIDOR	629	11,402,896	5,132
MIXED USE DOWNTOWN	84	1,902,701	756
MIXED USE SEABOARD	67	1,970,001	422
MIXED USE AIRPORT	127	1,936,242	0
MIXED USE RESIDENTIAL	4,295	3,534,008	21,109
MIXED USE TRANSITIONAL	214	4,194,828	1,348
MODERATE DENSITY RESIDENTIAL	561	0	5,052
OPEN SPACE FUNCTIONAL	573	0	0
Total	10,122	82,034,684	44,880

Note: There are 887 acres of ROW citywide, for a total land area of 11,009 acres.

Key Thoroughfares

The Northeast Neighborhood is generally developed along three main thoroughfares as follows:

- Laurel Road
- Border Road
- Jacaranda Boulevard

Both Laurel Road and Jacaranda Boulevard provide access to I-75.

Unique Neighborhood Strategies

LAND USE:

Strategy LU-NE 1.1.1 - Mixed Use Residential (MUR)

The MUR within the Northeast Neighborhood comprises approximately 2,659 acres generally including residential areas east of I-75 and along Laurel Rd (see mixed use descriptions in the Future Land Use Element). The following shall apply for the MUR designation:

A. The minimum residential density is 1.0; the maximum residential density is 5.0 dwelling units (DUs) per gross acre. The range of dwelling units permitted in the MUR is:

Table LU-NE-3: MUR Residential Density

Number	DUs per	Minimum	Maximum	Minimum	Maximum	Existing and	Remaining as
of Acres	Acre	Development %	Development %	DUs	DUs	Entitled as of	of 11/1/24
	(Max)					11/1/24	
2,648	5	95%	100%	12,577	13,239	6,968	6,271

B. The maximum non-residential intensity for the overall area is calculated based on a FAR of 0.40 (designation-wide); 0.5 (for individual sites). The range of square footage permitted in the MUR is:

Table LU-NE-4: MUR Non-Residential Intensity

Number of Acres	Area Wide FAR	Minimum Development %	Maximum Development %	Minimum Square Feet	Maximum Square Feet	Existing and Entitled as of 11/1/24	Remaining as of 11/1/24
2,648	0.40	0%	5%	0	2,306,763	999,920	1,306,844

C. Specific to Open Space, see LU 1.2.14.6.c.

Strategy LU-NE 1.1.2 - Co-Location of Uses

The City shall promote the co-location of parks and community facilities within this Neighborhood to support community interaction, enhance neighborhood identity, and leverage limited resources.

TRANSPORTATION:

Strategy TR-NE 1.1.1 - Complete Street Elements

Multimodal transportation improvements shall be designed in a context sensitive manner and incorporate appropriate complete street principles based upon the location of the improvement within the neighborhood. Specific complete street elements to be included on a particular street segment shall be subject to evaluation and approval on a segment by segment basis. Potential candidates for complete streets principles include but are not limited to items identified by "X":

Table TR-NE-1: Northeast Neighborhood Complete Street Elements and Roadway Segments

Element	Laurel Road	Border Road	Jacaranda Boulevard
Bike Lanes / Sharrows	X	Х	X
Sidewalks	X	Х	Χ
Multi-Use Trail	X	X	X
Crosswalks	X	Х	Х
Pedestrian Safety Treatments	X	Х	Х
Curb Extensions / Bulb Outs			
Median Islands	X	Х	Х
Shade Trees & Landscaping	X	Х	Х
Linear Park / Greenway			
On-street Parking			
Road Diet			
Lighting	Х	X	X

OPEN SPACE:

Strategy OS-NE 1.1.1 - Wildlife Corridors

The City shall minimize habitat fragmentation within and between developments by establishing standards in the Planning and Development review process including the Land Development Code, including the following:

- A. Restricting fragmentation of large natural plant communities which provide significant wildlife habitat and habitat connectivity
- B. Use of development techniques such as clustering to protect environmentally sensitive areas
- C. Design features for wildlife crossings also ensuring periodic breaks in continuous barriers such as walls and berms
- Establishing context sensitive habitat corridors regarding width, construction, and species.
 Habitat corridors shall be a minimum of 25 feet in width except where modified through the PUD zoning process

AREAS FOR FUTURE CONSIDERATION:

The following topics have been identified but are not included within this planning horizon. However, changing conditions may require their consideration:

- A. Capacity improvements to Jacaranda Boulevard to add travel lanes and complete street components
- B. The City needs to coordinate and review the Joint Planning Areas with Sarasota County to remove areas east of North Jackson Road and the existing City limits from the JPA as potential annexation areas

Figure LU-NE-2: Aerial

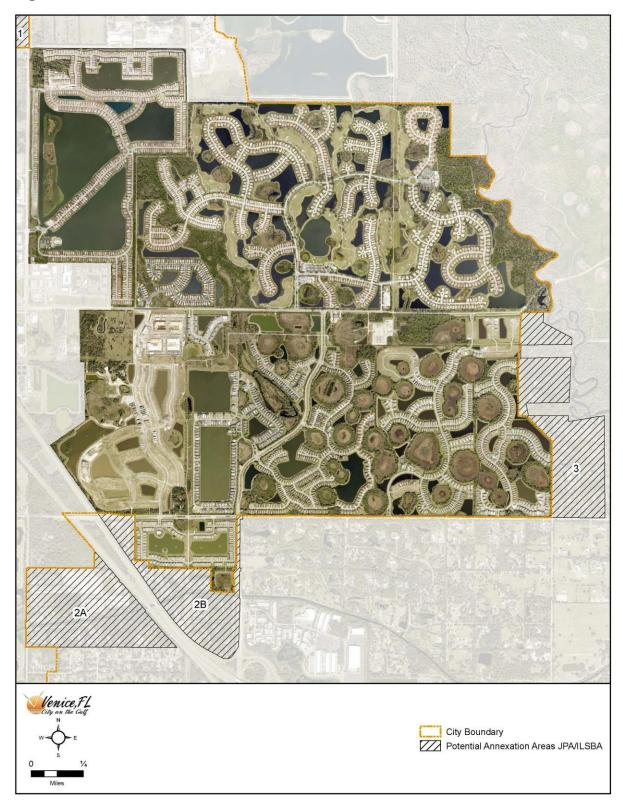


Figure LU-NE-3: Future Land Use

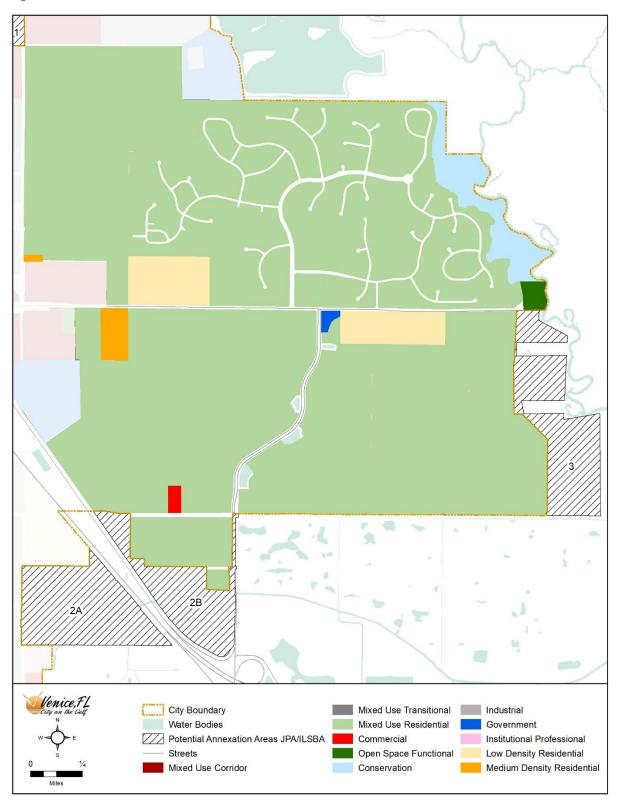


Figure LU-NE-4: Coastal High Hazard Area

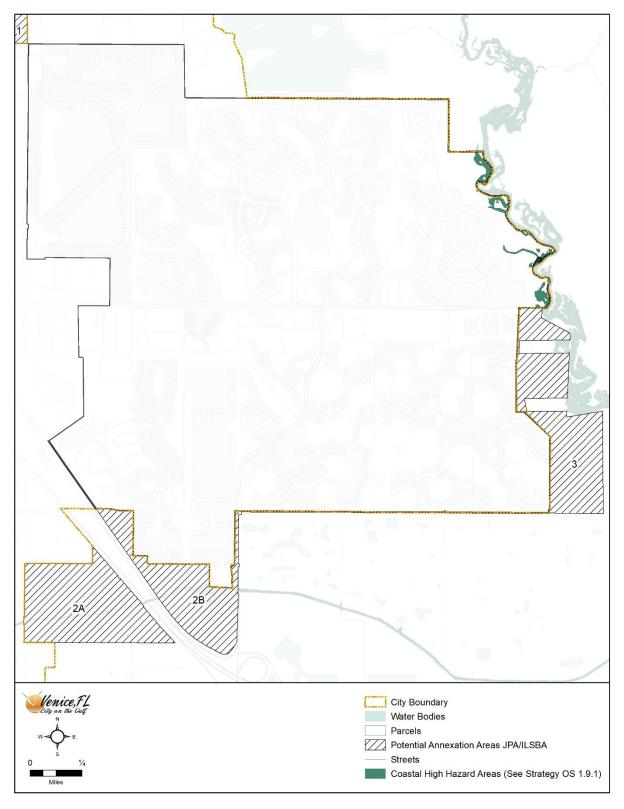
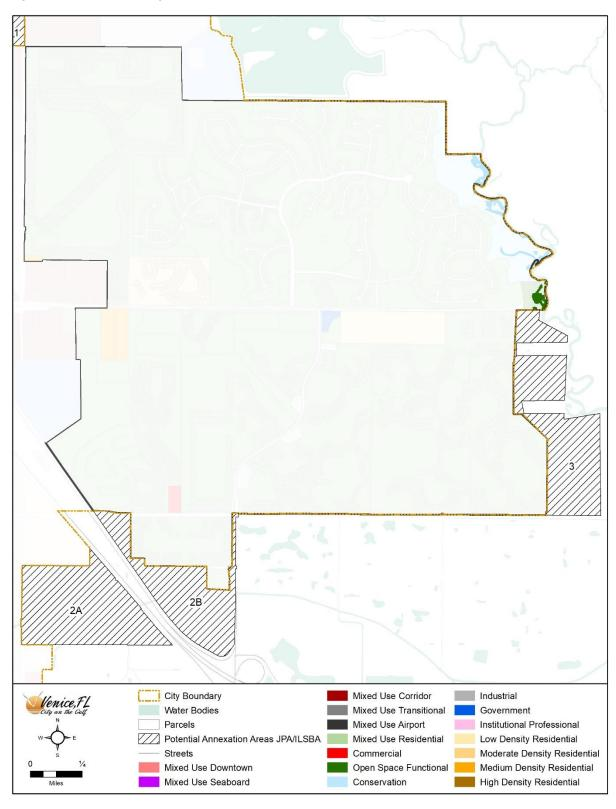


Figure LU-NE-5: Coastal High Hazard Area Identified with Future Land Use



This Page Intentionally Left Blank

Section IV - NEIGHBORHOODS: KNIGHTS TRAIL

Overview

The Knights Trail Neighborhood includes the majority of the city's industrial land, situated east of I-75 and along Knights Trail Road. This Neighborhood is bordered along its southern boundary by the Northeast Neighborhood and the Laurel Road Neighborhood. This Neighborhood is one of the few remaining areas of the city available for the expansion of industrial uses. Residential development is also occurring in this Neighborhood, which provides an opportunity to reside in close proximity to the city's largest employers. The eventual connection between Knights Trail Road and Lorraine Road will contribute to the prioritization of this important work and commuting corridor.



Existing Land Use and Development

The Knights Trail Neighborhood encompasses approximately 1,350 acres (gross acreage) or approximately 12.3 percent of the total city size (area) including roads/rights-of-way (ROW). The existing future land uses are displayed Table LU-KT-1. The data presented gives an overview of acreages, intensities, and densities for the Knights Trail Neighborhood. Comparable citywide data is presented in Table LU-KT-2.

Future Land Use

Table LU-KT-1: Knights Trail Neighborhood Future Land Uses

FLU	Acreages	Intensity	Density
COMMERCIAL	0	0	0
CONSERVATION	53	0	0
GOVERNMENT	56	0	0
HIGH DENSITY RESIDENTIAL	0	0	0
INDUSTRIAL	502	43,734,240	0
INSTITUTIONAL PROFESSIONAL	7	152,460	0
LOW DENSITY RESIDENTIAL	0	0	0
MEDIUM DENSITY RESIDENTIAL	0	0	0
MIXED USE CORRIDOR	169	2,944,656	1,758
MIXED USE DOWNTOWN	0	0	0
MIXED USE SEABOARD	0	0	0
MIXED USE AIRPORT	0	0	0
MIXED USE RESIDENTIAL	318	69,260	1,224
MIXED USE TRANSITIONAL	214	4,194,828	1,348
MODERATE DENSITY RESIDENTIAL	0	0	0
OPEN SPACE FUNCTIONAL	0	0	0
Total	1,319	51,095,444	4,330

Note: Within the Knights Trail Neighborhood, there are 31 acres of city ROW, for a total land area of 1,350 acres.

Table LU-KT-2: Citywide Future Land Uses

FLU	Acreages	Intensity	Density
COMMERCIAL	200	8,711,045	0
CONSERVATION	608	0	0
GOVERNMENT	649	0	0
HIGH DENSITY RESIDENTIAL	133	0	2,399
INDUSTRIAL	516	44,953,920	0
INSTITUTIONAL PROFESSIONAL	157	3,429,043	0
LOW DENSITY RESIDENTIAL	962	0	4,812
MEDIUM DENSITY RESIDENTIAL	296	0	3,849
MIXED USE CORRIDOR	629	11,402,896	5,132
MIXED USE DOWNTOWN	84	1,902,701	756
MIXED USE SEABOARD	67	1,970,001	422
MIXED USE AIRPORT	127	1,936,242	0
MIXED USE RESIDENTIAL	4,295	3,534,008	21,109
MIXED USE TRANSITIONAL	214	4,194,828	1,348
MODERATE DENSITY RESIDENTIAL	561	0	5,052
OPEN SPACE FUNCTIONAL	573	0	0
Total	10,122	82,034,684	44,880

Note: There are 887 acres of ROW citywide, for a total land area of 11,009 acres.

Key Thoroughfares

The Knights Trail Neighborhood is generally developed along these thoroughfares:

- Knights Trail Road
- Laurel Road East of I-75

Note: Laurel Road provides access to I-75 for this Neighborhood. Sarasota County has identified a connection from Knights Trail Road to Lorraine Road, providing future additional access to this area.

Unique Neighborhood Strategies

LAND USE:

Strategy LU-KT 1.1.1 - Mixed Use Corridor (MUC)

The MUC within the Knights Trail Neighborhood comprises approximately 169 acres generally including property along Knights Trail Road (see mixed use descriptions in the Future Land Use Element). The following shall apply for the MUC designation within the Knights Trail Neighborhood:

A. The minimum residential density is 5.1; the maximum residential density is 13.0 dwelling units (DUs) per gross acre. The range of dwelling units permitted in the MUC is:

Table LU-KT-3: MUC Residential Density

Number	DUs per	Minimum	Maximum	Minimum	Maximum	Existing and	Remaining as
of Acres	Acre	Development %	Development %	DUs	DUs	Entitled as of	of 11/1/24
	(Max)	·	·			11/1/24	
169	13	20%	80%	439	1,758	1,718	40

B. The maximum non-residential intensity for the overall area is calculated based on a FAR of 0.50 (designation-wide); 1.0 (for individual sites). The range of square footage permitted in the MUC is:

Table LU-KT-4: MUC Non-Residential Intensity

Number of Acres	Area Wide	Minimum Development %	Maximum Development %	Minimum Square Feet	Maximum Square Feet	Existing and Entitled as of	Remaining as of 11/1/24
	FAR	·				11/1/24	
169	0.50	20%	80%	736,164	2,944,656	456,685	2,487,971

C. Industrial uses are not permitted within the MUC.

Strategy LU-KT 1.1.2 - Industrial Lands - Existing

- A. The City shall protect the existing industrial land uses and properties within this Neighborhood to provide the City and region with a diverse economic base.
- B. The City, through the Land Development Code and development review processes shall provide standards to mitigate the potential adverse impacts created by industrial uses through a variety of measures, including buffering, site planning and design, environmental controls, and performance standards.

Strategy LU-KT 1.1.3 - Industrial Lands - Future

The City shall identify additional lands (which may include Joint Planning Areas), suitable for the development of light industrial and similar uses allowing for the expansion of the City's economic and employment base strengthening Venice's employment opportunities.

Strategy LU-KT 1.1.4 - Non-Industrial Uses

The City shall discourage retail uses in Industrial land use designations and zoning districts as a principal use to maintain and protect viable industrial areas. This Strategy does not preclude providing supporting retail, office, open space and other non-industrial uses which are determined to be accessory and necessary to support the industrial use (i.e., child care).

Strategy LU-KT 1.1.5 – Housing

Due to the existing uses in the Neighborhood and the adjacent residential opportunities in both the Laurel Road and Northeast Neighborhoods, the City does not support the conversion of non-residential lands for residential uses.

Strategy LU-KT 1.1.6 – Mixed Use Residential (MUR)

The MUR within the Knights Trail Neighborhood comprises approximately 318 acres generally including residential areas east of I-75 and along Rustic Road and Ranch Road (see mixed use descriptions in the Future Land Use Element). The following shall apply for the MUR designation:

A. The minimum residential density is 1.0; the maximum residential density is 3.85 dwelling units (DUs) per gross acre. The range of dwelling units permitted in the MUR is:

Table LU-KT-5: MUR Residential Density

Number	DUs per	Minimum	Maximum	Minimum	Maximum	Existing and	Remaining as
of Acres	Acre	Development %	Development %	DUs	DUs	Entitled as of	of 11/1/24
	(Max)					11/1/24	
318	3.85	95%	100%	1,163	1,224	1,003	221

B. The maximum non-residential intensity for the overall area is calculated based on a FAR of 0.10 (designation-wide); 0.5 (for individual sites). The range of square footage permitted in the MUR is:

Table LU-KT-6: MUR Non-Residential Intensity

	Number of Acres	Area Wide	Minimum Development %	Maximum Development %	Minimum Square Feet	Maximum Square Feet	Existing and Entitled as of	Remaining as of 11/1/24
۱		FAR	·	·	·		11/1/24	
Ī	318	0.10	0%	5%	0	69,260	13,014	56,246

- C. Specific to Open Space, see LU 1.2.14.6.c.
- D. The maximum number of PM Peak Hour trips for the Mixed Use Residential within the Knights Trail Area shall not exceed 785 PM Peak Hour trips.

Strategy LU-KT 1.1.7 – Mixed Use Transitional (MUT)

The MUT within the Knights Trail Neighborhood comprises approximately 214 acres generally located west of Knights Trail Road and south of Rustic Road (see mixed use descriptions in the Future Land Use Element). The following shall apply for the MUT designation:

A. The minimum residential density is 5.1; the maximum residential density is 9.0 dwelling units (DUs) per gross acre. The range of dwelling units permitted in the MUT is:

Table LU-KT-7: MUT Residential Density

	Number of Acres	DUs per Acre (Max)	Minimum Development %	Maximum Development %	Minimum DUs	Maximum DUs	Existing and Entitled as of 11/1/24	Remaining as of 11/1/24
Ī	214	9.0	10%	70%	193	1,348	1	1,347

B. The maximum non-residential intensity for the overall area is calculated based on a FAR of 0.10 (designation-wide); 0.5 (for individual sites). The range of square footage permitted in the MUR is:

Table LU-KT-8: MUT Non-Residential Intensity

Number	Area	Minimum	Maximum	Minimum	Maximum	Existing and	Remaining as
of Acres	Wide	Development %	Development %	Square Feet	Square Feet	Entitled as of	of 11/1/24
	FAR					11/1/24	
214	0.50	30%	90%	1,398,276	4,194,828	0	4,194,828

TRANSPORTATION:

Strategy TR-KT 1.1.1 - Complete Street Elements

Multimodal transportation improvements shall be designed in a context sensitive manner and incorporate appropriate complete street principles based upon the location of the improvement

within the neighborhood. Specific complete streets elements to be included on a particular street segment shall be subject to evaluation and approval on a segment by segment basis. Potential candidates for complete streets principles include but are not limited to Items identified by "X":

Table TR-KT-1: Knights Trail Neighborhood Complete Street Elements and Roadway Segments

Element	Knights Trail Road
Bike Lanes / Sharrows	X
Sidewalks	X
Multi-Use Trail	X
Crosswalks	
Pedestrian Safety Treatments	
Curb Extensions / Bulb Outs	
Median Islands	X
Shade Trees & Landscaping	X
Linear Park / Greenway	
On-street Parking	
Road Diet	
Lighting	X

Strategy TR-KT 1.1.2 - Transportation - Connectivity

The City shall require, through the Land Development Code and review processes, access to industrial designated lands via Knights Trail Road and other industrial lands; access shall not be supported through lower intensity lands including agricultural or residential.

Strategy TR-KT 1.1.3 - Transportation - Knights Trail Road

The City shall support the extension of Knights Trail Road north by Sarasota County to provide a secondary through access to this Neighborhood and the industrial lands.

Strategy TR-KT 1.1.4 - Transit

The City supports the expansion of Sarasota County's transit system to serve the Knights Trail Neighborhood as a means of providing accessibility options to employees and to encourage the development of attainable housing areas within this Neighborhood.

AREAS FOR FUTURE CONSIDERATION:

The following topics have been identified but are not included within this planning horizon. However, changing conditions may require their consideration:

A. The City may consider discussing possible limited expansion of the potential annexation areas as provided by the JPA/ILSBA.

Figure LU-KT-2: Aerial

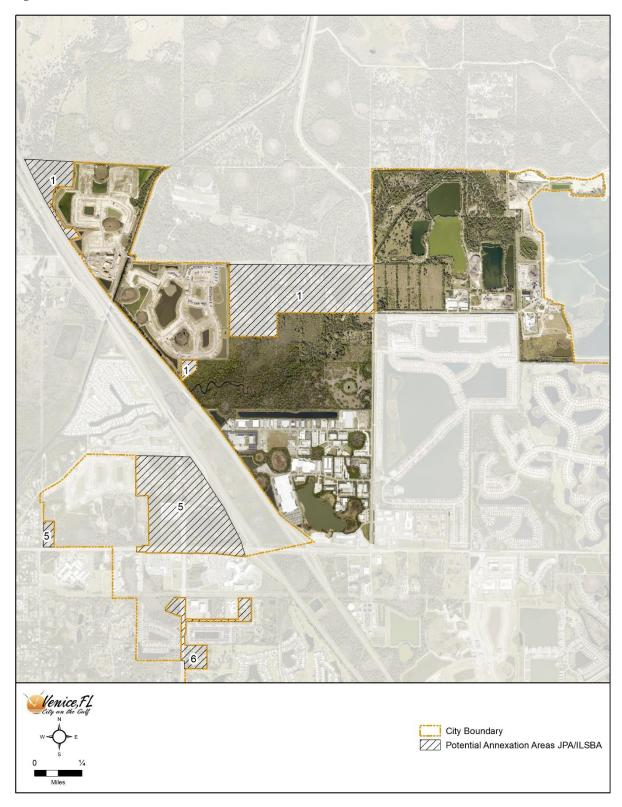


Figure LU-KT-3: Future Land Use

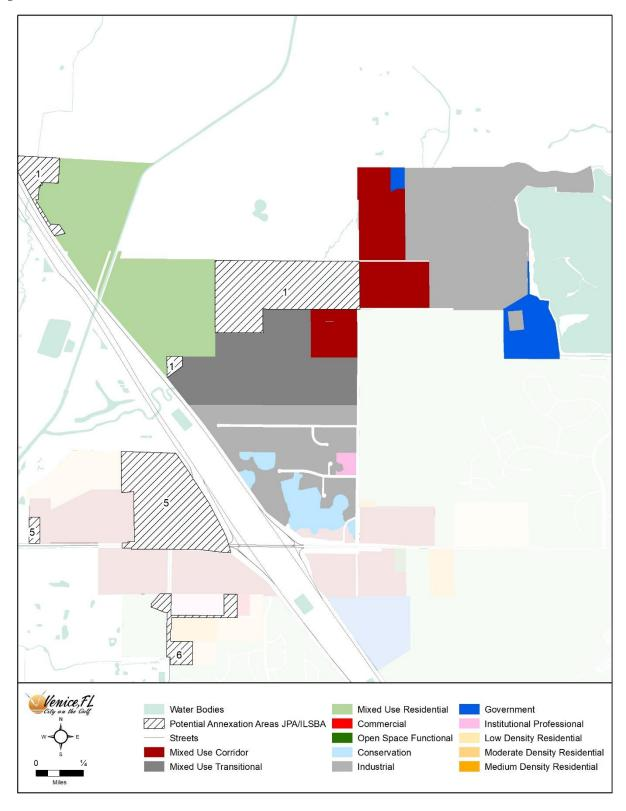
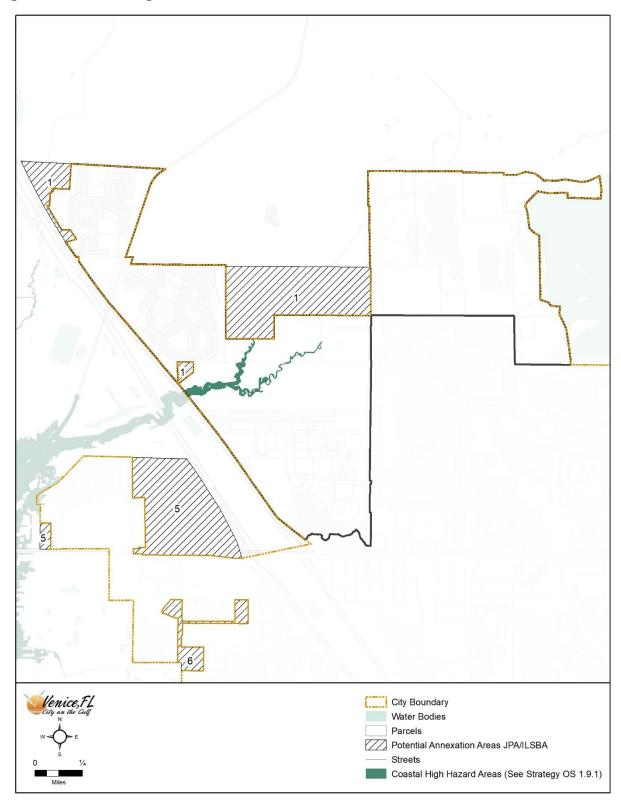
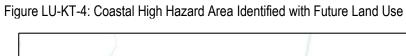
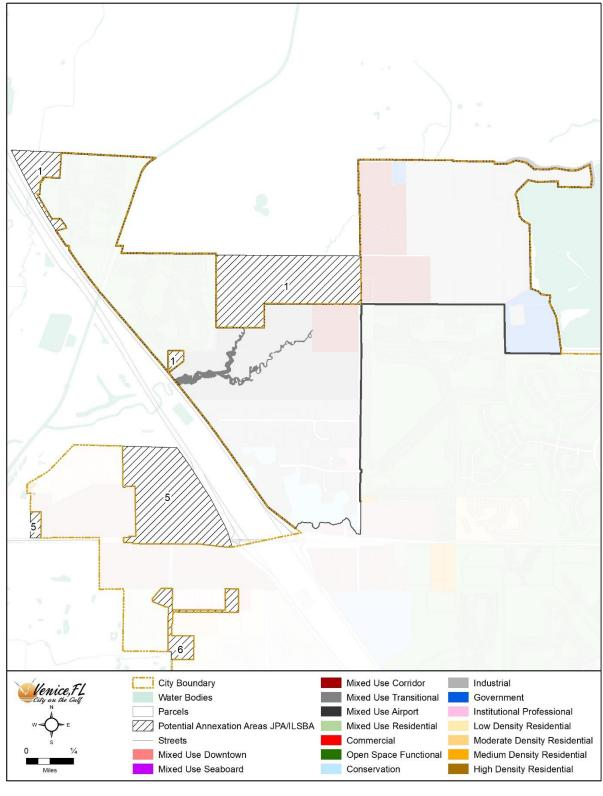


Figure LU-KT-3: Coastal High Hazard Area







Section V - APPENDICES

Acronyms and Definitions

Consistent with the information presented in the "Introduction", the use of certain terms, phrases and where appropriate acronyms, may be used to describe specific items. The following listing identifies commonly used Acronyms and Definitions found within the Comprehensive Plan and its supporting documentation.

In addition, the following shall be applied specific to the interpretation of terms:

- A. Interpretation of Conflicts Conflicts shall be judged under the following guidelines:
 - 1. In the event of any difference of meaning or implication between the text of the Plan and any caption, illustration, graphic, summary table, or illustrative table, the text shall control.
 - 2. In the event of an apparent conflict between the Future Land Use Map and any other map or figure in the adopted Comprehensive Plan, the Future Land Use Map shall control.
- B. Interpretation of Undefined Terms Terms not otherwise defined in the Comprehensive Plan shall be interpreted first by reference to the relevant provisions of the Community Planning Act Part II, Chapter 163 F.S., or other relevant and appropriate State Statutes if specifically defined therein; secondly, by reference to terminology adopted by City Ordinance; thirdly, by reference to terminology generally accepted by Federal or State agencies; fourthly, by reference to terminology generally accepted by the planning profession; and otherwise according to the latest edition of Webster's New Collegiate Dictionary.

Acronyms

ADA Americans with Disabilities Act
CIS Capital Improvement Schedule
CIP Capital Improvement Plan
CHHA Coastal High Hazard Area
CPA Coastal Planning Area
DU/AC Dwelling Unit per Acre
FAC Florida Administrative Code

FAR Floor Area Ratio

FDOT Florida Department of Transportation
FGBC Florida Green Building Coalition

FLU Future Land Use F.S. Florida Statutes

ILSBA Interlocal Service Boundary Agreement

JPA Joint Planning Area

LEED Leadership in Energy and Environmental Design

LOS Level of Service

LRTP Long Range Transportation Plan
MPO Metropolitan Planning Organization

PUD Planned Unit Development

ROW Right-of-Way

SHIP State Housing Initiatives Partnership Program
SWFWMD Southwest Florida Water Management District

TIP Transportation Improvement Program

TOD Transit-Oriented Development

Definitions

Abutting: Having common borders or edges.

Accessory Use or Structure: A use or structure of a nature customarily incidental and subordinate to the principal use or structure and, unless otherwise provided, on the same premises. On the same premises, with respect to accessory uses and structures, shall be construed as meaning on the same lot or on a contiguous lot in the same ownership.

Adaptive Use/Adaptive Reuse: The process of converting a building to a use other than which it was originally designed, e.g., changing a factory into commercial, retail use or residential use. Such conversions are accomplished with varying alterations to the building.

Adjacent: To have property lines or portions thereof in common or facing each other across a right-of-way, street or alley.

Advanced Wastewater Treatment: As defined in Chapter 403.086, FS, treatment that will provide a reclaimed water product that contains not more, on a permitted annual average basis, than the following concentrations: 5 mg/l biochemical oxygen demand, 5 mg/l suspended solids, 3 mg/l total nitrogen, 1 mg/l total phosphorous.

Adverse Impact (upon a natural resource): Direct contamination, alteration or destruction, or that contributes to the contamination, alteration or destruction of a natural resource, or portion thereof, to the degree that its present and future environmental benefits are, or will be, eliminated, reduced, or impaired.

Affordable Housing: May also be identified as Attainable Housing; Housing for which monthly rents or monthly mortgage payments, including taxes, insurance, and utilities, do not exceed 30 percent of that amount which represents the percentage of the median adjusted gross annual income for the households or persons indicated in Sec. 420.0004, F.S.

Age-Friendly (housing): housing that is socially and economically sustainable for the resident's lifetime, and the lifespan of the community.

Airport: Any area of land or water designed and set aside for the landing and take-off of aircraft, including all necessary facilities for the housing, fueling, and maintenance of aircraft; specifically the Venice Municipal Airport.

Amenity: A building, object, area or landscape feature that provides value, pleasure, or convenience.

American with Disabilities Act (ADA): Public Law 101-336, prohibits discrimination against people with disabilities. The ADA focuses on removing barriers that deny individuals an equal opportunity to have access to jobs, public accommodations, government services, public transportation, and telecommunications.

Annexation: Adding real property to the boundaries of an incorporated municipality, with such addition making such real property in every way a part of the municipality.

Aquifer Recharge: The replenishment of groundwater in an aquifer occurring primarily as result of infiltration of rainfall, and secondarily by the movement of water from adjacent aquifers or surface water bodies.

Arterial Road (Arterial): A classification of roadway; see Roadways.

Attenuation: To limit stormwater flow to reduce downstream impacts.

Backlogged Facilities: Roads in the City of Venice operating at a level of service below LOS D or LOS E, not programmed for construction in the Capital Improvement Plan or Capital Improvement Schedule.

Beach: The zone of unconsolidated material that extends landward from the mean low water line to the place where there is marked change in material or physiographic form, or to the line of permanent vegetation, usually the effective limit of storm waves.

Bicycle Lane: A portion of a roadway which has been designated by striping, signing, and pavement markings for the exclusive use of bicyclists.

Bikeway: Any road, trail, or right-of-way which is open to bicycle travel, regardless of whether such a facility is designated for the exclusive use of bicycles or is to be shared with other transportation modes.

Block: Land or a group of lots existing within well-defined and fixed boundaries.

Building: Any structure having a solid roof intended for shelter or enclosing of persons, animals, chattels, property, equipment or a process of any kind or nature, excluding freestanding tents, freestanding awnings, and cabanas and screened enclosures, unless a solid roof is present.

Capacity Analysis: A determination of infrastructure capability, including but not limited to transportation resources, parks, water, wastewater, stormwater, etc.

Capacity (traffic): The maximum number of vehicles that can pass over a roadway in a given time period under the prevailing roadway, traffic, and control conditions.

Capital Budget: The portion of each local government's budget which reflects capital improvements scheduled for a fiscal year.

Capital Improvement: Physical assets constructed or purchased to provide, improve or replace a public facility and which are large scale and high in cost. The cost of a capital improvement is generally non-recurring and may require multi-year financing.

Capital Improvements Program (CIP): A plan for capital expenditures to be incurred each year over a period of years to meet anticipated capital needs. It identifies each planned capital project and estimated resources need to finance the project.

Capital Improvements Schedule (CIS): The City's specific plan for implementation of the CIP.

Character: An attribute, quality, or property of a place, space or object; its distinguishing features.

Class I Waters (including wells): Potable water supplies as classified and specified in Chapter 62-3, FAC.

Class II Waters (including wells): Waters deemed suitable for shellfish propagation or harvesting as classified and specified in Chapter 62-3, FAC.

Class III Waters (including wells): Waters deemed suitable for recreation, propagation and protection of fish and wildlife as classified and specified in Chapter 62-3, FAC.

Clustering: The practice of grouping permitted types of residential and/or non-residential uses close together rather than distributing them evenly throughout a site while remaining at/or below the appropriate gross density ceiling in order to encourage creative site planning and/or protect natural resources.

Coastal High Hazard Area (CHHA): The area below the elevation of the category 1 storm surge line as established by a Sea, Lake, and Overland Surges from Hurricanes (SLOSH) computerized storm surge model.

Coastal or Shore Protection Structures: Shore hardening structures, such as seawalls, bulkheads, revetments, rubble mound structures, groins, breakwaters, and aggregates of materials other than natural beach sand used for beach or shore protection and other structures which are intended to prevent erosion or protect other structures from wave and hydrodynamic forces including beach and dune restoration.

Coastal Planning Area (CPA): The area covering the 5 evacuation zones, which fall under the 5-hurricane categories (include offshore areas too, so all of the water, wetlands, and marine resources are included).

Coastal Zone: The coastal waters (containing a measurable percentage of sea water) and the adjacent shore lands, strongly influenced by each other.

Collector Road (Collector): A classification of roadway; see Roadway.

Commercial Uses: Activities within land areas which are predominantly connected with the sale, rental and distribution of products, or performance of services, including retail sales, business services, professional services, personal services, recreational services, entertainment services, resort services, and related accessory uses.

Compatibility: The characteristics of different uses or activities or design which allow them to be located near or adjacent to each other. Some elements affecting compatibility include the following: height, scale, mass and bulk of structures, pedestrian or vehicular traffic, circulation, access and parking impacts, landscaping, lighting, noise, odor and architecture. Compatibility does not mean "the same as." Rather, it refers to the sensitivity of development proposals in maintaining the character of existing development.

Comprehensive Plan: An official document in ordinance form adopted by the local government setting forth its goals, objectives, and policies (or visions, intents, and strategies as is the case for Venice) regarding the long-term development of the area within its jurisdiction pursuant to Chapter 163.3161, et seq, Florida Statutes, as amended.

Concurrency: The legal requirement that specified public facilities (recreation and open space, potable water, sanitary sewer, solid waste, stormwater management, transportation) to be provided for, by an entity to an adopted level of service.

Concurrency Management System: Concurrency standards implemented by the City's Land Development Code as the principal mechanism for ensuring that growth is managed in a manner consistent with the provisions of this Plan. The Concurrency Management System serves as a key monitoring device for measuring the effectiveness of the Plan and the programming of capital improvements.

Conservation Areas: Environmentally sensitive areas which include the following: Natural shorelines (other than those included in preservation areas); Class III Waters; Freshwater marshes and wet prairies; Sand-pine scrub; Hardwood swamps; Cypress swamps; Significant wildlife habitat.

Conservation Uses: Activities or conditions within land areas designated for the purpose of conserving or protecting natural resources or environmental quality including areas designated for such purposes as flood control, protection of quality or quantity of groundwater or surface water, floodplain management, commercially or recreationally valuable fish and shellfish, or protection of vegetative communities or significant wildlife habitats.

Conservation (in relation to historic preservation): (1) The protection or preservation of material remains of an historic property using scientific techniques; (2) continued use of a site or building with treatment based primarily on its

present value; (3) in archaeology, limiting excavations to a minimum consistent with research objectives and with preserving archaeological sites for future scientific endeavor.

Consistency: The regulatory requirement that local Comprehensive Plans not conflict with State or regional plans, and that the local plan furthers the goals and policies of the State and regional plans.

Constrained Roadway: Roads that the City has determined will not be expanded by the addition of two or more through-lanes because of physical, environmental or policy constraints. Physical constraints primarily occur when intensive land use development is immediately adjacent to roads, thus making expansion costs prohibitive. Environmental and policy constraints primarily occur when decisions are made not to expand a road based on environmental, historical, archaeological, aesthetic or social impact considerations. Constrained Roadways operating efficiencies may be improved on by including turning, passing or other auxiliary lanes. Bikeways, sidewalks, landscaping, resurfacing and drainage improvements may also be included.

Context Sensitive Design or Context Sensitive Solutions: providing a transportation facility that fits its setting. It is an approach that leads to preserving and enhancing scenic, aesthetic, historic, community, and environmental resources, while improving or maintaining safety, mobility, and infrastructure conditions.

Density: A measure of the intensity of development expressed as the average number of dwelling units per unit of area (acre, square mile, etc.). Can also be expressed in terms of population density (i.e., people per acre). Used as a measurement of dwelling units per gross acre of land DU/AC.

Deterioration: The process by which structures and their components wear, age and decay in the absence of regular repairs and/or replacement or components which are worn or obsolete.

Development: The construction, reconstruction, conversion, structural alteration, relocation, or enlargement of any structure; the making of any material change in the use or appearance of any structure or land, or the dividing of land into three or more parcels; any mining, excavation, landfill, or land disturbance; and any nonagricultural use or extension of the use of land. It includes redevelopment.

Disability: The term "disability" means, with respect to an individual: A) a physical or mental impairment that substantially limits one or more major life activities of such individual; B) a record of such an impairment; or C) being regarded as having such an impairment. Examples of "Major Life Activities" include caring for oneself, performing manual tasks, seeing, hearing, learning, and working.

Dredge and Fill: The process of excavation or deposition of ground materials by any means, in local, state or regional jurisdictional waters (including wetlands), or the excavation or deposition of ground materials to create an artificial waterway that is to be connected to jurisdictional waters or wetlands (excluding stormwater treatment facilities).

Dwelling: A building that contains one or more dwelling units used, intended, or designed to be used, rented, leased, let, or hired out to be occupied for living purposes.

Dwelling unit: A single unit providing complete, independent living facilities for one or more persons, including permanent provision for living, sleeping, eating, cooking, and sanitation.

Easement: The land or right-of-way required for the natural or artificial drainage of land, public or private utilities, drainage, sanitation, ingress and egress, or other specified uses having limitations, the title to which shall remain in the name of the property owner, subject to the right of use designated in the recorded easement.

Enclave: Any unincorporated improved or developed area that is enclosed within and bounded on all sides by a single municipality; or any unincorporated, improved, or developed area that is enclosed within and bounded by a single municipality and a natural or manmade obstacle that allows the passage of vehicular traffic to that unincorporated area only through the municipality.

Endangered and Threatened (Listed) Species: Flora and fauna as identified by the U. S. Fish and Wildlife Service's "List of Endangered and Threatened Wildlife and Plants" in 50 CFR 17.11-12. Fauna identified by the Florida Fish and Wildlife Conservation Commission (FWC) in Section 9-27.03-05, FAC, and flora identified by the Department of Agriculture and Consumer Services "Preservation of Native Flora Act," Section 581.185-187, Florida Statutes.

Environmentally Sensitive Areas: Lands that, by virtue of some qualifying environmental characteristic (e.g., wildlife habitat), are regulated by either the Florida Department of Environmental Protection, the Southwest Florida Water Management District, or any other governmental agency empowered by law for such regulation.

Essential Wildlife Habitat: Land or water bodies that, through the provision of breeding or feeding habitat, are necessary to the survival of endangered or threatened species, or species of special concern, as determined by the Florida Fish and Wildlife Conservation Commission or the U. S. Fish and Wildlife Service.

Estuary: A body of water formed where freshwater from rivers and streams flow into the ocean, mixing with seawater. Estuaries and the lands surrounding them are places of transition from land to sea, and from freshwater to saltwater.

Estuarine: Of, relating to, or formed in an Estuary.

Expressway: A classification of roadway; See Roadway.

Facility (in relation to transportation): Transportation infrastructure, such as: roads, mass transit lines and/or terminals, bikeways, sidewalks, rail lines, ports, and airports.

Floating Solar Facilities: A solar facility as defined in s. 163.3205(2), which is located on wastewater treatment ponds, abandoned limerock mine areas, stormwater treatment ponds, reclaimed water ponds, or other water storage reservoirs.

Floodplain: Area inundated during a 100-year, or other specified, flood event or identified by the National Flood Insurance Program (NFIP) as an AE Zone or V Zone on the Flood Insurance Rate Maps (FIRM) or other map adopted by the City for regulation of development within the floodplain.

Floor Area Ratio (FAR): The ratio of the total floor area of all non-residential buildings or structures on a site to the total area of the property or parcel on which they are located, excluding any bonus or transferred floor area.

Form: In urban design, the perceived, three-dimensional shape of topography, buildings, or landscaping.

Form-Based Codes: A method of regulating development to achieve a specific urban form. Form-Based Codes create a predictable public realm by controlling physical form primarily, with lesser focus on land use, through city or county regulations.

Fracturing, Hydraulic: A well stimulation technique in which rock is fractured by a pressurized liquid in order to extract natural gas, petroleum, and brine. Also known as or referred to as, but not limited to, fraccing, frac'ing, hydraulic fracking, hydrofracturing, or hydrofracking.

Functionally Classified: The assignment of roads into categories according to the character of service they provide in relation to the total road network. Basic functional categories include limited access facilities, arterial roads, and collector roads, which may be subcategorized into principal, major or minor levels. Those levels may be further grouped into urban and rural categories.

Future Land Use Map: The graphic aid intended to depict the spatial distribution of various uses of the land in the City by land use category, subject to the Goal, Objectives, and Policies (or Visions, Intents, and Strategies as is the case for Venice) and the exceptions and provisions of the Future Land Use Element text and applicable development regulations.

Geographic Information System: A computer hardware/software system capable of storing and analyzing geographic information as well as sophisticated image processing.

Greenways: A strip or corridor of open space set aside for recreational use or environmental protection that can include an improved trail or walking/bicycle facility that often connects natural, recreational, or other resources.

Group Home: A facility which provides a living environment for unrelated residents who operate as the functional equivalent of a family, including such supervision and care as may be necessary to meet the physical, emotional, and social needs of the residents. Adult Congregate Living Facilities comparable in size to group homes are included in this definition. It shall not include rooming or boarding homes, clubs, fraternities, sororities, monasteries or convents, hotels, residential treatment facilities, nursing homes, or emergency shelters.

Growth Management: A method to guide development in order to minimize adverse environmental and fiscal impacts and maximize the health, safety, and welfare benefits to the residents of the community.

Harbor: A place on the coast where vessels may find shelter, especially one protected from rough water by piers, jetties, and other artificial structures.

Hazardous Materials: Any substance or material in a quantity or form that may pose an unreasonable risk to health and safety or to property when stored, transported, or used in commerce.

Hazardous Waste: A material identified by the Florida Department of Environmental Protection as a hazardous waste. This may include but is not limited to a substance defined by the Environmental Protection Agency based on the 1976 Resource Conservation and Recovery Act, as amended, as:

- Being ignitable, corrosive, toxic, or reactive;
- Fatal to humans in low doses or dangerous to animals based on studies in the absence of human data;
- Listed in Appendix 8 of the Resource Conservation and Recovery Act as being toxic and potentially hazardous to the environment.

Historic Preservation: The act of conservation or recreating the remnants of past cultural systems and activities that is consistent with original or historical character. Such treatment may range from a pure "restoration" to adaptive use of the site but its historic significance is preserved. It may include initial stabilization work, where necessary, as well as ongoing maintenance of the historic building materials.

Historic Resources: A building, structure, district, area, site, object, or document that is of significance in American, State, or local history, architecture, archaeology, or culture and is listed or eligible for listing on the Florida Master Site File, the National Register of Historic Places or designated by local ordinance.

HOME: The HOME Investment Partnerships Program which is authorized by Title II of the National Affordable Housing Act. In general, under the HOME Investment Partnerships Program, HUD (Housing and Urban Development) allocates funds by formula among eligible state and local governments to strengthen public- private partnerships to provide more affordable housing. Generally, HOME funds must be matched by nonfederal resources.

Household: A household includes all the persons who occupy a group of rooms or a single room which constitutes a dwelling unit.

Housing Stock: The aggregate of individual housing units within the city. Also referred to as housing inventory.

Housing Supply: The amount of standard housing available for occupancy at a given price and a given point in time.

Impact Fee: A fee levied by a local government on new development so that the new development pays its proportionate share of the cost of new or expanded facilities required to service that development.

Impervious Surface: Surface that has been compacted or covered with a layer of material so that it is highly resistant to infiltration by water, including surfaces such as compacted sand, limerock, shell, or clay, as well as most conventionally surfaced streets, roofs, sidewalks, parking lots, and other similar structures.

Income: All income earned by each adult member of the family, including gross wages, social security, Workman's Compensation, child support, and public assistance (exclusive of any amount designated for shelter and utilities).

Industrial Uses: The activities predominantly connected with manufacturing, assembly, processing, or storage of products. An industrial product is an item primarily acquired for businesses or industry-related purposes, rather than direct consumer use.

Infill: Development which occurs on scattered vacant lots in a developed area. Development is not considered infill if it occurs on parcels exceeding one half acre or more.

Informal Agreements: Simple non-binding arrangements of cooperation to provide services or facilities among different entities. Informal agreements are not always binding, and they may represent acts of goodwill between communities or other entities.

Infrastructure: Those man-made structures which serve the common needs of the population, such as: sewage disposal systems; potable water systems; potable water wells serving a system; solid waste disposal sites or retention areas; stormwater systems; utilities; piers; docks; wharves breakwaters; bulkheads; seawalls; bulwarks; revetments; causeways; marinas; navigation channels; bridges; and roadways.

Inlet: A structure which allows stormwater to flow into a conveyance system.

Intent: A specific, measurable, intermediate end that is achievable and parks progress toward a Vision.

Intensity: A measure of land use activity based on density, use, mass, size, and impact. May be used synonymously with or measured by FAR.

Intergovernmental Coordination: The process in which different levels of government (federal, state, regional, local) act together in a concerted way to either avoid and/or mitigate adverse impacts that one may impose on the other or to share the responsibilities and benefits of a common service or facility.

Intermodal: Between or including more than one means or mode of transportation.

JPA/ILSBA: Joint Planning Area/Interlocal Service Boundary Agreement. An agreement between Sarasota County and the City of Venice that guides land use and development within certain areas of and adjacent to Venice.

Land Development Regulations: Ordinances enacted by governing bodies for the regulation of any aspect of development and includes any local government zoning, rezoning, subdivision, building construction or sign regulations or any other regulations controlling the development of land. May also be referred to and or include Land Development Code, Zoning Code, Zoning Regulations, or similar.

Level of Service (LOS): An indicator of the extent or degree of service provided by, or proposed to be provided by a facility based on and related to the operational characteristics of the facility. Level of Service shall indicate the capacity per unit of demand for each public facility.

Limited Access Facility: A roadway especially designed for through traffic, and over, from, or to which owners or occupants of abutting land or other persons have no greater than a limited right or easement of access.

Local Planning Agency (LPA): Chapter 75-390 and Chapter 78-523, Laws of Florida, designate The Planning Commission as the Local Planning Agency (LPA) for the City of Venice and give it the responsibility of preparing the Comprehensive Plans for those jurisdictions.

Local Road: A classification of roadway; see Roadway.

Maintenance, Historic Resources: 1) Protective care of an object or building from the climate, chemical and biological agents, normal use, and intentional abuse; 2) Ordinary maintenance, as work done to prevent deterioration of a building or structure or any part thereof by restoring the building or structure as nearly as practicable to its condition prior to such deterioration, decay, or damage.

Manufactured Housing: Manufactured housing means a mobile home fabricated on or after June 15, 1976, in an offsite manufacturing facility for installation or assembly at the building site, with each section bearing a seal certifying that it is built in compliance with the federal Manufactured Home Construction and Safety Standard Act.

Marina: An establishment with a waterfront location for the dockage of watercraft with more than two wet slips, and/or for the refueling of watercraft used primarily for recreation and providing minor repair services for such craft. A marina may include onshore accessory service uses, including food service establishment, laundry or sanitary facilities, sundries store, and other customary accessory facilities such as boat livery.

Marine Habitat: Areas where living marine resources naturally occur, such as mangroves, seagrass beds, algal beds, salt marshes, transitional wetlands, marine wetlands, rocky shore communities, hard bottom communities, oyster beds or flats, mud flats, coral reefs, worm reefs, artificial reefs, offshore flats, offshore springs, near shore mineral deposits and offshore sand deposits.

Mass Transit: Passenger services provided by public, private or non-profit entities such as the following surface transit modes: commuter rail, rail rapid transit, light rail transit, light guideway transit, express bus, and local fixed route bus.

Mitigate: To offset or avoid negative impacts through avoiding the impact altogether; minimizing the impact by limiting the degree or magnitude of the action or its implementation; rectifying the impact by repairing, rehabilitating, or restoring the affected environment; reducing the impact over time by preservation or maintenance over the life of the action; or compensating for the impact by replacing or providing substitute resources.

Mixed Use Development: A type of development that combines a mix of uses that may include residential, commercial and/or office uses within one building or multiple buildings with direct pedestrian access between uses.

Mobile Home: Mobile home means a structure, transportable in one or more sections, which, in the traveling mode, is eight body feet or more in width, and which is built on a metal frame and designed to be used as a dwelling with or without a permanent foundation when connected to the required utilities, and includes the plumbing, heating, air conditioning and electrical systems contained therein. If fabricated after June 15, 1976, each section bears a U. S. Department of Housing and Urban Development label certifying that is built in compliance with the federal Manufactured Home Construction and Safety Standards.

Mode: The specific method chosen to make a trip, such as walk or rail transit. Typical modes are walk, bicycle, motorcycle, automobile, van, taxi, bus, and a variety of rail transit technologies.

Multifamily Dwelling Units: Three or more dwelling units sharing common walls, often with separate units by floor. Multifamily structures are vertically and/or horizontally arranged.

Multimodal Transportation System: A comprehensive transportation system including, but not limited to, the following options of mode-choice: fixed-guideway transit, bus, auto, truck, motorcycle, bicycle, and pedestrian allowing the user opportunities to transfer between modes.

Multi-Use Trail: A facility physically separated from the road right-of-way for use by non-motorized travelers for transportation or recreation.

National Historic Landmark: Districts, sites, buildings, structures, and objects found to possess national significance in illustrating or representing the history and prehistory of the United States. These landmarks are designated by the Secretary of the Interior. NHLs number less than four percent of the properties listed in the National Register (from National Park Service publication).

Native Species: Flora and fauna that naturally occur in the city. Not to mean naturalized or indigenous species that originate from outside Sarasota County.

Natural Aguifer Recharge: The replenishment of groundwater in an aguifer.

Natural Plant Communities: Naturally occurring stands of native plant associations exhibiting minimal signs of anthropogenic disturbance. Specific community types can be identified by characteristic dominant plant species composition. Community types found in Venice include pine flatwoods, dry prairie, sand pine scrub, sandhill, xeric hammock, mesic hammock, hardwood swamp, cypress swamp, freshwater marsh, wet prairie, coastal marsh, mangrove swamp, coastal strand and marine seagrass beds. Descriptions of these community types are provided in the Inventory and Analysis section of the Conservation and Aquifer Recharge Element.

Natural Shorelines: (other than those included in preservation areas), Class III Waters, Freshwater marshes and wet prairies, Sand pine scrub, Hardwood swamps, Cypress swamps, and Significant wildlife habitat.

Neighborhood: An integrated area related to the City of Venice and used to identify portions of the community and it may consist of residential districts, a school or schools, shopping facilities, religious buildings, and open spaces.

Office: A structure for conducting business, professional, or governmental activities in which the showing or delivery from the premises of retail or wholesale goods to a customer is not the typical or principal activity.

Open Space(s): Property which is unoccupied or predominantly unoccupied by buildings or other impervious surfaces and which is used for parks, recreation, conservation, preservation of native habitat and other natural resources, or historic or scenic purposes. It is intended that this space be park-like in use.

Outfall: Location where stormwater flows out of a given system. The ultimate outfall of a system is usually a-receiving water.

Park: May also be included as Functional Open Space (Note: Functional Open Space is defined in Strategy OS 1.1.1); Dedicated land which is open to the public, and publicly accessible via boardwalk or roadway, and contiguous usable upland property.

Peak Hour: Based on the hourly volume during the peak hour divided by the peak fifteen-minute rate of flow within that hour.

Peak Hour Peak Direction Level of Service: The level of service determined by the proportion of traffic during the peak hour traveling in the predominant direction.

Pedestrian: An individual traveling on foot.

Pervious: Land surfaces which allow the penetration of water.

Planned District: Land that is under unified control and planned and developed as a whole in a single development operation or a programmed series of development operations. A planned development includes principal and accessory structures and uses substantially related to the character and purposes of the planned development. A planned development is constructed according to comprehensive and detailed plans which include not only streets, lots or building sites and similar, but also plans for all buildings. A Planned District includes a program for full provision of maintenance and

operation of such areas, improvements, facilities, and services as will be for common use by some or all of the occupants of the planned district, but will not be provided, operated, or maintained at public expense.

Planned Unit Development (PUD): A form of development recognized within the City's Land Development Code as a specific implementing zoning district. Development that is designed as a unit, and which may include only one or a mixture of land uses, and which generally avoids a gridiron pattern of streets, and usually provides common open space, recreation areas or other amenities.

Playground: A recreation area with play apparatus.

Plaza: An open square in an urban area used as a marketplace, park, or for public assembly.

Pollution: The presence in the outdoor atmosphere, ground, or water, of any substances, contaminants, noise or manmade or man-induced alteration of the chemical, physical, biological, or radiological integrity of air or water, in quantities or at levels which are or may be potentially harmful or injurious to human health or welfare, animal or plant life, or property, or which does or may unreasonably interfere with the enjoyment of life or property.

Potable Water Wellfield: The site of one or more water wells which supply potable water for human consumption to a water system which serves at least 15 service connections used by year-round residents or regularly serves at least 25 year-round residents.

Preservation Areas: Environmentally sensitive areas which may include the following:

- Aquatic preserves;
- Essential wildlife habitat;
- Class I and II Waters;
- Marine grass-beds;
- Coastal strand;
- Coastal marshes:
- Mangrove swamps; and
- State wilderness areas.

Preserve: An area set aside specifically for the protection and safekeeping of certain values within the area, such as game, wildlife, forest, etc. Preserves may or may not be outdoor recreation areas, depending on the use allowed therein.

Public Access: The ability of the public to physically reach, enter or use recreation sites including beaches and shores.

Public Buildings and Grounds: Structures or lands that are owned, leased, or operated by a government entity, such as civic and community centers, hospitals, libraries, police stations, fire stations, and government administration buildings.

Public Facilities: Major capital improvements, including transportation, public schools, sanitary sewer, solid waste, drainage, potable water, parks and recreational facilities, and services.

Recreation: The pursuit of leisure time activities occurring in an indoor or outdoor setting.

Recreation Facility: A component of a recreation site used by the public such as a trail, court, athletic field, or swimming pool.

Recreational Uses: Activities within areas where recreation occurs.

Redevelopment: The reuse, demolition and reconstruction or substantial renovation of existing buildings or infrastructure within urban infill areas, existing urban service areas, or community redevelopment areas.

Rehabilitation (Historic Resources): The act or process of returning a property to a state of utility through repair or alteration to an efficient contemporary use while preserving those portions or features of the property which are significant to its historical, architectural, and cultural values (Secretary of the Interior's Standards).

Relocation Housing: Dwellings which are made available to families displaced by public programs, provided that such dwellings are decent, safe and sanitary and within the financial means of the families or individuals displaced.

Renovation: Modernization of an old or historic building that may produce inappropriate alterations or elimination of important features and details. When proposed renovation, activities fall within the definition of "rehabilitation" for historic structures, they are considered to be appropriate treatments.

Residence: Single-family dwellings, duplexes, triplexes, garage apartments, and all other living units. Each living unit of a duplex or triplex and each garage apartment shall be deemed a separate residence.

Resident Population: Inhabitants counted in the same manner utilized by the United States Bureau of the Census, in the category of total population. Resident population does not include seasonal population.

Restoration: The act of accurately recovering the form and details of a property and its setting as it appeared at a particular period of time by means of the removal of later work or the replacement of missing earlier work (Secretary of the Interior's Standards).

Retention Basin: A stormwater facility which has no structural outfall and the discharge from which is limited to percolation, evaporation, and evapotranspiration.

Reuse: A use for an existing building or parcel of land other than that for which it was originally intended.

Right-of-Way (ROW): Public or private land dedicated, deeded, used, or to be used for street, alley, walkway, boulevard, drainage facility, access for ingress and egress (except for residential ingress/egress easements for a single-family lot), or other purpose by the public, certain designated individuals, or governing bodies.

Roadway/Roadway Functional Classification: The assignment of roads into categories according to the character of service they provide in relation to the total road network. Basic functional categories include limited access facilities, arterial roads, and collector roads, which may be subcategorized into principal, major or minor levels.

Roadway Segment or Link: A portion of a road usually defined at its ends by an intersection, a change in lane or facility type, or a natural boundary.

Saffir/Simpson Hurricane Scale: Describes the degree of hazard and damage potential generally associated with the full range of hurricane intensities. The following describes the five categories of storms accepted for the Gulf and Atlantic coasts.

- Category 1 Winds of 74 to 95 miles per hour. Damage primarily to shrubbery, trees, foliage, and unanchored
 mobile homes. No real damage to other structures. Some damage to poorly constructed signs. Storm surge 6
 to 8 feet above normal. Low-lying coastal roads inundated, minor pier damage, some small craft in exposed
 anchorage torn from moorings.
- Category 2 Winds of 96 to 100 miles per hour. Considerable wind damage to shrubbery and tree foliage, some trees blown down. Major damage to exposed mobile homes. Extensive damage to poorly constructed signs. Some damage to roofing materials of buildings; some window and door damage. No major damage to inland buildings. Considerable damage to piers, marinas, and small craft in unprotected anchorage. Storm surge 9 to 11 feet above normal, damage and flooding as described in Category 1.
- Category 3 Winds of 111 to 130 miles per hour. Foliage torn from trees, large trees blown down. Practically
 all poorly constructed signs blown down. Some damage to roofing material of buildings; some window and
 door damage. Some structural damage to small buildings. Mobile homes destroyed. Storm surge 12 to 18

- feet above normal. Serious flooding along the coast, with larger structures being damaged and small structures destroyed by waves and floating debris.
- Category 4 Winds of 131 to 155 miles per hour. Shrubs and trees blown down. All signs blown down.
 Extensive damage to roofing materials, windows, and doors. Complete failure of roofs on many small residences. Complete destruction of mobile homes. Storm surge 18 to 22 feet above normal. Major damage to lower floors of structures near the coast due to flooding, waves, and floating debris.
- Category 5 Winds greater than 155 miles per hour. Shrubs and trees blown down, considerable damage to
 roofs of buildings; all signs down. Very severe and extensive damage to windows and doors. Some complete
 building failures. Small buildings overturned or blown away. Complete destruction of mobile homes. Storm
 surge greater than 22 feet above normal. Major damage to lower floors of all structures less than 15 feet
 above sea level within 500 yards of shore.

Setback: Physical distance that serves to minimize the effects of development activity on an adjacent property, structure, or natural resource, and within which it may be necessary to restrict activities for the area. Also, a required horizontal distance from the subject land or water area designed to reduce the impact on adjacent land of land uses or cover types located on the subject land or water area.

Sharrow: Shared lane markings, usually in the form of two inverted V-shapes above a bicycle, indicating which part of a road should be used by cyclists when the roadway is shared with motor vehicles.

Shoreline: Interface of land and water in oceanic and estuarine conditions which follows the general configuration of the mean high water line (tidal water) and the ordinary high water mark (fresh water).

Significant Wildlife Habitat: Contiguous stands of natural plant communities which have the potential to support healthy and diverse populations of wildlife and which have been identified on the Florida Fish and Wildlife Conservation Commission's strategic habitat conservation area map, biodiversity hot spot map or Sarasota County significant wildlife habitat map.

Single Family Attached Dwellings: A dwelling unit that is physically attached to one or more units, with each unit on its own lot. Parking, open space, recreation features, and the like may or may not be part of a larger tract under common ownership by the landowners of the individual lots.

Single Family Detached Dwellings: A building containing only one dwelling unit, on a single lot, to be occupied by one family. For regulatory purposes, the term is not to be construed as including mobile homes, recreational vehicles, travel trailers, housing mounted on motor vehicles, tents, houseboats, or other forms of temporary or portable housing.

Site: Any tract, lot or parcel of land or combination of tracts, lots or parcels of land which are in one ownership, or are contiguous and in diverse ownership where development is to be performed as part of a unit, subdivision, or project.

Solid Waste: Garbage, refuse, yard-trash, construction and demolition debris, white goods, special waste, ashes, sludge, or other discarded material including solid, liquid, semi-solid, or contained gaseous material resulting from domestic, industrial, commercial, mining, agricultural, or governmental operations. The term does not include nuclear source or by-product materials regulated under Chapter 404, Florida Statutes, or under the Federal Atomic Energy Act of 1954, as amended; suspended or dissolved materials in domestic sewage effluent or irrigation return flows, or other regulated point source discharges; regulated air emissions; and fluids or wastes associated with natural gas or crude oil exploration or production. The term includes the specific terms garbage, garden trash, rubbish, and industrial wastes, but excludes hazardous waste as herein defined.

State Housing Initiatives Partnership Program (SHIP): The State Housing Initiatives Partnership Program is created for the purpose of providing funds to local governments as an incentive for the creation of partnerships to produce and preserve affordable housing.

Stormwater: Flow of water which results from and which occurs immediately after a rainfall event.

Stormwater Management Facility: A feature which collects, conveys, channels, holds, inhibits, or diverts the movement of stormwater.

Stormwater Retention: To store stormwater to provide treatment before discharge into receiving waters or to provide a storage facility for stormwater where no outfall is available.

Stormwater Runoff: That portion of precipitation that flows off the land surface during, and for a short duration following, a rainfall event.

Stormwater Treatment Facility: A structural Best Management Practice (BMP) designed to reduce pollutant loading to a receiving water by either reducing the volume of flow, providing for the biological uptake of pollutants, or allowing pollutants to settle out of stormwater flow.

Strategy: The way in which programs and activities are conducted to achieve an identified Intent. In other comprehensive plans this is referred to as a Policy.

Streetscape: The term streetscape refers to that general aggregation of all street-side elements of the urban environment perceived by the pedestrian or motorist. This street-side environment includes such things as streets, alleys, parks, sidewalks, and parking lots. Streetscape elements include lighting, paving, traffic safety and control, signage, shelters, recreation and play equipment, street furniture, and other miscellaneous items.

Structure: Anything constructed or erected, exceeding six inches in height, the use of which requires more or less a permanent location on land, or an addition to something having a permanent attachment to land, including, but not limited to: buildings, towers, smoke stacks, utility poles, earth formations, power generation equipment, and overhead transmission lines.

Subdivisions: The process of laying out a parcel of land into lots, parcels, tracts, or other divisions of land as defined in applicable State statues and local land development regulations.

Suburban: Generally refers to development on the periphery of urban areas, predominantly residential in nature with many urban services available. Intensity of development is usually lower than in urban areas.

Support Documents: Any surveys, studies, inventory maps, data, inventories, listings, or analyses used as bases for or in developing the local Comprehensive Plan.

Transfer of Development Rights: The transfer of a property's legal development rights either within a property owner's parcel, such as in wetlands density transfers, or offsite.

Transit-Oriented Development (TOD): Moderate and high-density housing concentrated in mixed use developments located along transit routes. The location, design, and mix of uses in a TOD emphasize pedestrian oriented environments and encourage the use of public transportation.

Transportation Demand Management: Strategies and techniques that can be used to increase the efficiency of the transportation system. Demand management focuses on ways of influencing the amount and demand for transportation by encouraging alternatives to the single-occupant automobile and by altering local peak hour travel demand. These strategies and techniques may, among others, include ridesharing programs, flexible work hours, telecommuting, shuttle services, and parking management.

Transportation Disadvantaged: Those individuals who because of physical or mental disability, income, status, or age are unable to utilize regular public or private transportation services and are therefore, dependent upon others to obtain access to health care, employment, education, shopping, social activities, or other life sustaining activities.

Transportation Facility: Infrastructure, such as roads, mass transit lines and/or terminals, bikeways, sidewalks, rail lines, ports, and airports.

Transportation Improvement Program (TIP): Short-term (five-year) transportation plan which includes all projects to receive federal, state and local funds.

Transportation System: This is the sum of all forms or modes of transportation which, taken together, provide for the movement of people and goods in the City of Venice. The system includes all forms of air, water, and ground transportation.

Trip Demand: The magnitude of travel occurring between two locations or across a corridor.

Trip Generators and Attractors: These are types of land use which either generate or attract vehicular traffic. As an example, residential neighborhoods generate traffic, and Downtown Central Business Districts attract traffic.

Urban: Generally refers to an area having the characteristics of a city, with intense development and a full or extensive range of public facilities and services.

Vision: The long-term end toward which programs or activities are ultimately directed. In other comprehensive plans, this is referred to as a Goal.

Wastewater: The spent water of the community comprising the liquid and water-carried wastes from residences, commercial buildings, industries, and institutions, together with minor quantities of ground and surface waters that are not admitted intentionally.

Wastewater Facility: Any wastewater treatment plant, pipeline, structure, pumping station, or other facility used to collect, transmit, or treat wastewater.

Wastewater Treatment Plant: A plant designed to treat and dispose wastewater for the purpose re-use or safe discharge into the environment.

Wellhead Protection Area: An area designated by local government to provide land use protection for the groundwater source for a potable water wellfield, including the surface and subsurface area surrounding the wellfield. Differing levels of protection may be established within the wellhead protection area commensurate with the capacity of the well and an evaluation of the risk to human health and the environment. Wellhead protection areas shall be delineated using professionally accepted methodologies based on the best available data and considering any zones of contribution described in existing data.

Wetlands: Lands that are transitional between terrestrial (upland) and aquatic (open water) systems where the water table is usually at or near the surface, or where the land is covered by shallow water, such lands predominantly characterized by hydrophytic vegetation. The presence of hydric soils as determined by the U. S. Soil Conservation Service, and other indicators of regular or periodic inundation, shall be used as presumptive evidence of the presence of a wetland area. The existence and extent of these shall be determined by the jurisdictional limits defined by Chapter 624, FAC. and implemented by the Florida Department of Environmental Protection, or as defined within Chapter 40D-4 FAC. and implemented by the Southwest Florida Water Management District, or as defined within the EPC Wetlands Rule, Ch. 1-11.

Wildlife: Any member of the plant and animal kingdoms, with the exception of man, including but not limited to any mammal, fish, bird, amphibian, reptile, mollusk, crustacean, arthropod, or other invertebrate and excluding domestic animals.

Wildlife Corridors: Contiguous stands of wildlife habitat that facilitate the natural migratory patterns, as well as other habitat requirements (e.g., breeding, feeding), of wildlife.

Zoning: In general, the demarcation of an area by ordinance (text and map) into zones and the establishment of regulations to govern the uses within those zones (commercial, industrial, residential, type of residential) and the location, bulk, height, shape, and coverage of structures within each zone.

Intergovernmental Coordination Matrix

Most Elements within the City's Comprehensive Plan contain Strategies related to Intergovernmental Coordination specific to accomplishing the Vision and Intents within that Element. Table A-1 is intended to summarize the Intergovernmental Coordination from each element for quick reference.

Table A-1: Intergovernmental Coordination Summary

Agency	Existing Coordination Mechanism	Subject	Nature of Relationship
Sarasota County	Joint Planning and Interlocal Service Boundary Agreement	Growth Planning	Coordination infrastructure and public utility services
Sarasota County	Interlocal Agreement	Caspersen Beach Utilities	City of Venice provides utility service to this County owned and Maintained Park
Sarasota County	Interlocal Agreement	Curry Creek Improvement District Sewer Billing	City of Venice will bill and collect sewer charges and capacity fees on behalf of the County within a portion of the District
Sarasota County	Interlocal Agreement	Wastewater	Construction and Maintenance of certain wastewater facilities
Sarasota County	Interlocal Agreement	Potable Water	Construction and Maintenance of certain potable water facilities
Sarasota County, Southwest Florida Regional Planning Council, Southwest Florida Water Management District, and Sarasota County School Board	Technical Review Committee	Site and development plan reviews	Coordinate Site and Development Plan review
Sarasota County	Informal Planning Relationship	Infrastructure/Public Service needs	Development, expansion, maintenance, and financial feasibility of public services and infrastructure systems needs
Sarasota County (Cities of North Port, Sarasota, Venice, and Town of Longboat Key)	Informal Planning Relationship	City Council Coordination	Coordination between local planning authorities within Sarasota County
Sarasota County, Southwest Florida Regional Planning Council, Southwest Florida Water Management District, Sarasota-Manatee Metropolitan Planning Organization, Sarasota County School Board, and State of Florida	Informal Planning Relationship	Long Range Planning	Coordinate future long large planning efforts
Sarasota County	Informal Planning Relationship	Park and Recreational Services	Coordinate Maintenance, Operation, and Development, of Park and Recreational Services

Agency	Existing Coordination Mechanism	Subject	Nature of Relationship
Sarasota County, Florida Department of Environmental Protection, and United States Environmental Protection Agency	Informal Planning Relationship	Habitat and Natural Resource Protection	Protection and conservation of sensitive natural habitats, ecosystems, natural resources, and protected species.
Sarasota County, Florida Department of Environmental Protection, United States Environmental Protection Agency, and West Coast Inland Navigation District	Informal Planning Relationship	Estuarine Environmental Protection	Estuarine environment, water quality, and marine habitats
Sarasota County, Southwest Florida Water Management, and Peace River/Manasota Water Supply Authority	Informal Planning Relationship	Regional Water Supply System	Interconnected potable water supply system, regional water planning, and coordination of supply system lines
Southwest Florida Water Management District, Peace River/Manasota Water Supply Authority	Informal Planning Relationship	Groundwater Resource Coordination	Protection of artesian aquifers and natural groundwater recharge areas.
Florida Department of Environmental Protection, and Southwest Florida Water Management District	Informal Planning Relationship	Stormwater Management Coordination	Stormwater drainage permits, regulations, and restrictions
Sarasota County	Informal Planning Relationship	Solid Waste Coordination	Disposal of solid waste
Sarasota County, Sarasota County School Board, YMCA, Gulf Coast Community Foundation of Venice, and Boys and Girls Club	Informal Planning Relationship	Shared Facilities	Multi-use facilities with other and public partner entities
Sarasota County, State of Florida, FEMA, Army Corps of Engineers, Red Cross	Informal Planning Relationship	Emergency Management Coordination	Emergency management preparedness, mitigation, and response
Sarasota County	Informal Planning Relationship	Library Services	Providing library services
Sarasota County School Board	Informal Planning Relationship	School Facilities and Educational Services	Educational services and development of school facilities
Sarasota County	Informal Planning Relationship	Regional Linear Trail System	Urban trails, bikeways, footpaths, blueways, and sidewalks
Sarasota County	Informal Planning Relationship	Transit Access	Bus service, public facilities, and properties
Venice Historical Commission, Venice Area Historical Society, Venice MainStreet, Sarasota, County, State Office of Cultural and Historical	Informal Planning Relationship	Historic Preservation Coordination	Historic preservation resources

Agency	Existing Coordination Mechanism	Subject	Nature of Relationship
Programs, National Trust, and United States Department of Interior			
Sarasota County, State of Florida, and United States Department of Housing and Urban Development	Informal Planning Relationship	Coordinated Housing Solutions	Inventory, monitor, and maintain the quality and quantity of the region's community housing supply
Sarasota County, SWFRPC, SWFWMD, Florida Department of Community Affairs	Informal Planning Relationship	Planning and Development Coordination	Planning and development of land, transportation, public facilities, and infrastructure systems
SWFRPC	Informal Planning Relationship	Intergovernmental Conflict Coordination	Informal mediator
SWFWMD	Informal Planning Relationship	10-Year Water Supply Plan	Evaluation of impacts from developments and plan amendments
West Coast Inland Navigation District	Informal Planning Relationship	Coordination with WCIND	Preservation and conservation of the Intracoastal Waterway
Sarasota County	Joint Planning and Interlocal Service Boundary Agreement	Future Land Use Map Series	Future annexations and planning activities
Sarasota County	Joint Planning and Interlocal Service Boundary Agreement	Planning Areas	Implementation process
Sarasota County	Joint Planning and Interlocal Service Boundary Agreement	Extrajurisdictional Impact Areas	Efficient provision of public facilities and services and compatibility of land uses
Sarasota County	Joint Planning and Interlocal Service Boundary Agreement	Development of Extrajurisdictional Impact Review	Comprehensive Plan Amendments, Rezoning or Special Exceptions

Joint Planning and Interlocal Service Boundary Agreement

The purpose of the Joint Planning and Interlocal Service Boundary Agreement (JPA/ILSBA) is to coordinate planning, development practices, land use, infrastructure, public services, and facility planning in the JPA/ILSBA areas. This section is divided into general requirements within all JPA/ILSBA areas, as well as more specific requirements for each JPA/ILSBA area.

General Requirements within JPA/ILSBA Areas

Future annexations and planning activities within the JPA/ILSBA areas provide for the regulation of future land uses and land use coordination as set forth in the JPA/ILSBA between the City of Venice and Sarasota County. The City shall coordinate with Sarasota County on an as-needed basis to evaluate and identify needed amendments to the JPA/ILSBA.

Specific Requirements within each JPA/ILSBA Area

Specific requirements and standards will guide the growth and development of the City's future annexations as established through the adopted JPA/ILSBA between the City of Venice and Sarasota County. This is achieved by establishing planning concepts that address the area's specific needs and conditions. The City's JPA/ILSBA areas include:

- 1. Rustic Road (JPA/ILSBA Area No. 1)
- 2a. Auburn Road to I-75 (JPA/ISLBA Area No. 2a)
- 2b. I-75 / Jacaranda Boulevard (JPA/ILSBA Area No. 2b)
- 3. Border Road to Myakka River (JPA/ILSBA Area No. 3)
- 4. South Venice Avenue (JPA/ILSBA Area No. 4)
- 5. Laurel Road Mixed Use (JPA/ILSBA Area No. 5)
- 6. Pinebrook Road (JPA/ILSBA Area No. 6)
- 7. Auburn Road (JPA/ILSBA Area No. 7)
- 8. Gulf Coast Boulevard (JPA/ILSBA Area No. 8)

Figure A-1: JPA/ILSBA Areas Overall

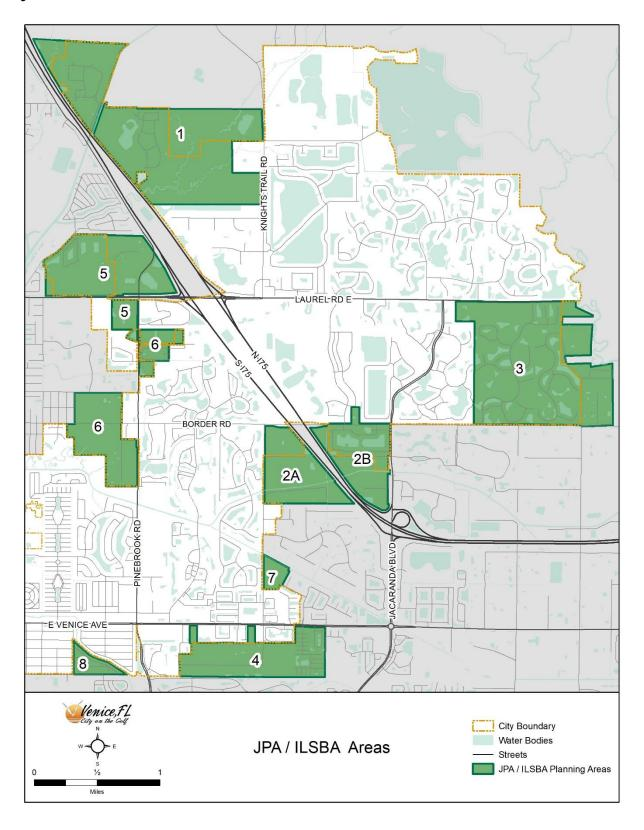


Figure A-2: JPA/ILSBA Area 1

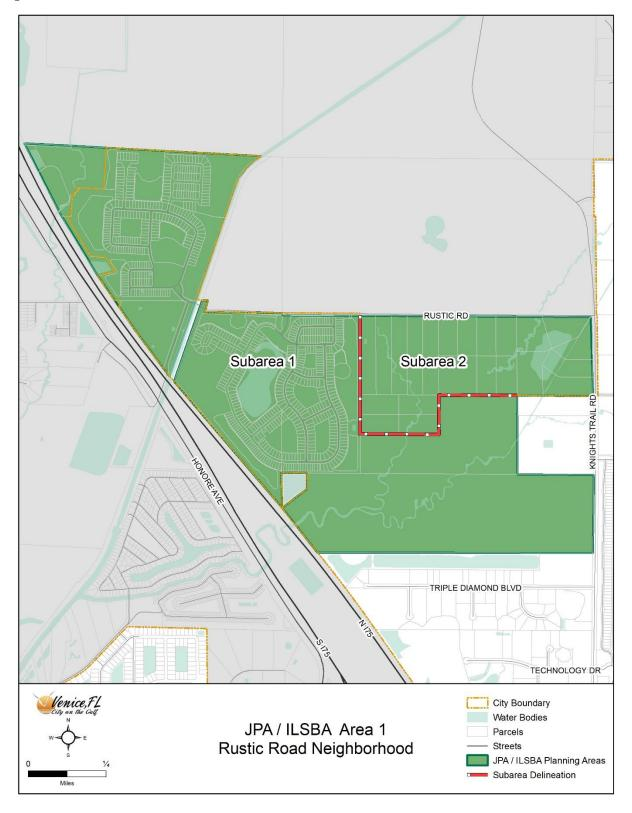


Figure A-3: JPA/ILSBA Areas 2a and 2b



Figure A-4: JPA/ILSBA Area 3

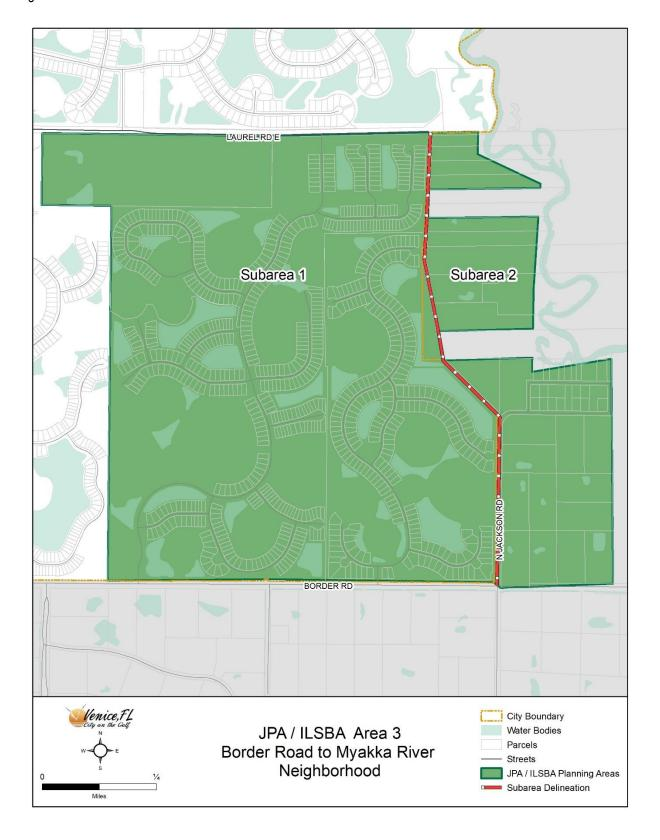


Figure A-5: JPA/ILSBA Area 4

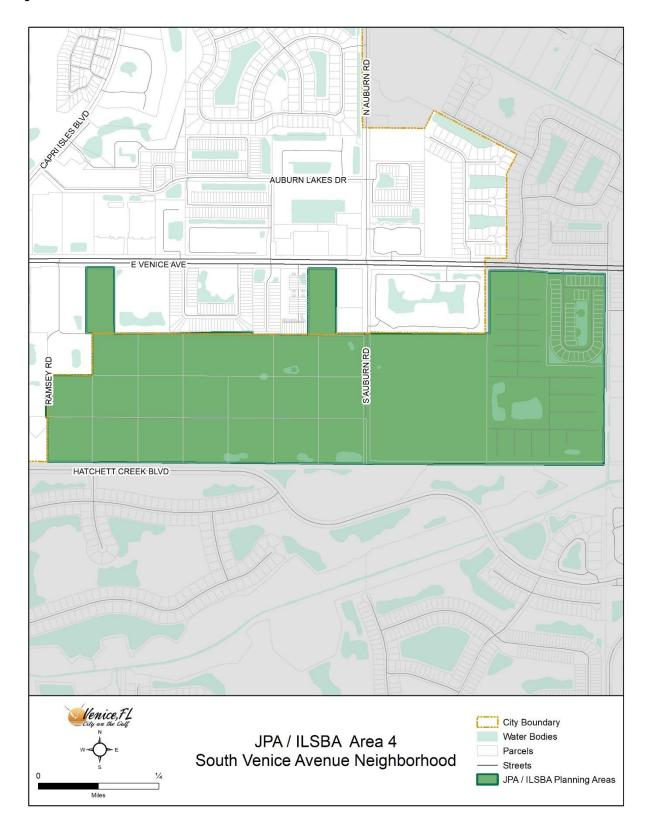


Figure A-6: JPA/ILSBA Area 5

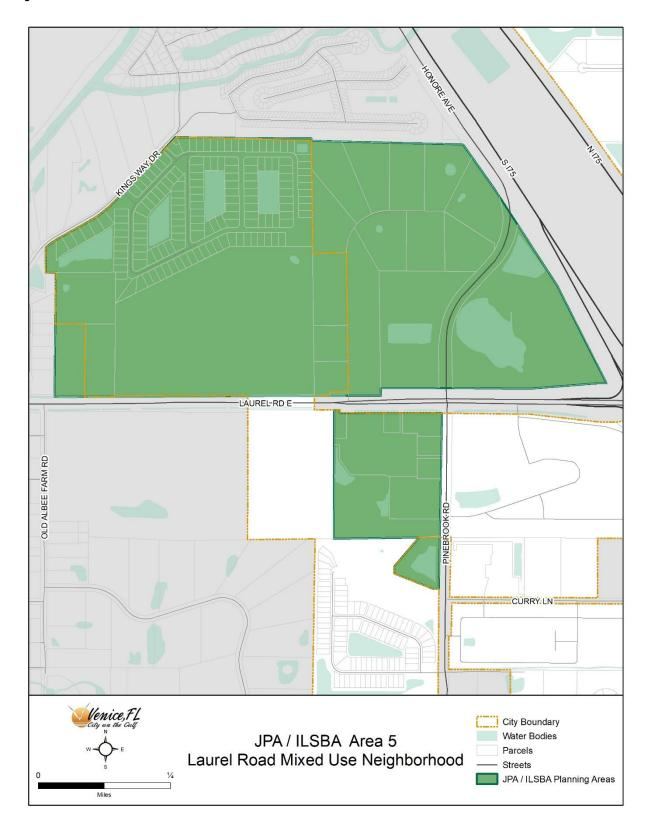


Figure A-7: JPA/ILSBA Area 6

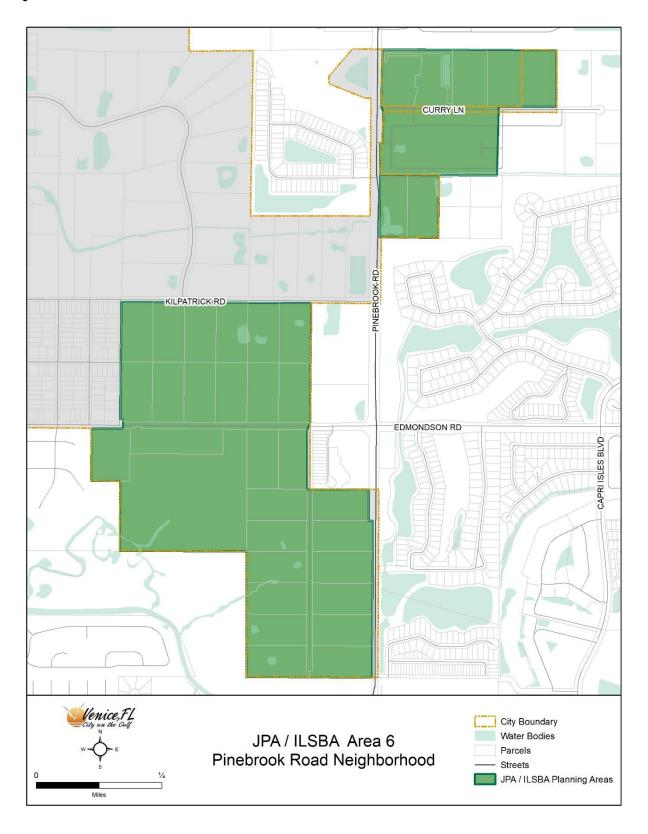


Figure A-8: JPA/ILSBA Area 7

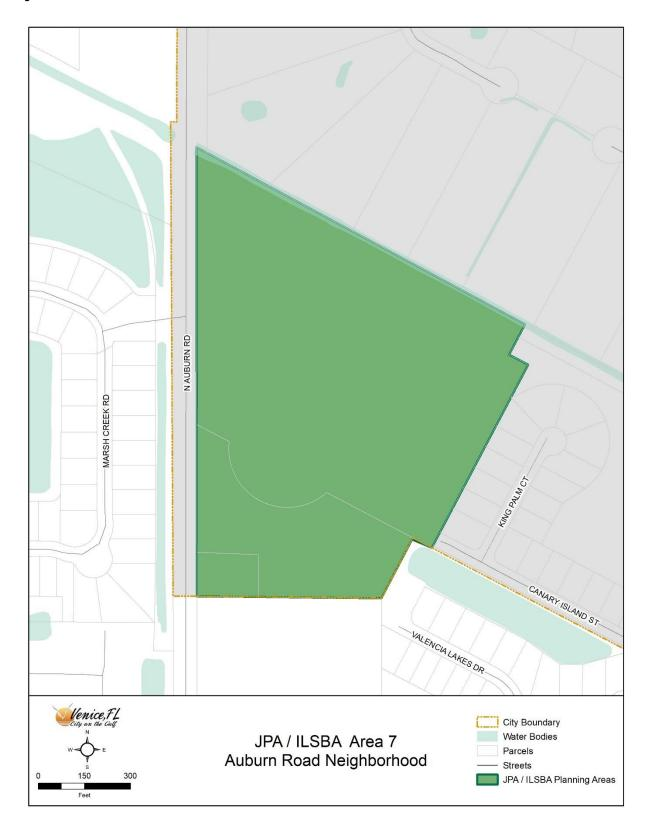


Figure A-9: JPA/ILSBA Area 8



AMENDED AND RESTATED JOINT PLANNING AND INTERLOCAL SERVICE BOUNDARY AGREEMENT BETWEEN CITY OF VENICE AND SARASOTA COUNTY

AMENDED AND RESTATED

JOINT PLANNING AND

INTERLOCAL SERVICE BOUNDARY AGREEMENT

BETWEEN

THE CITY OF VENICE AND

SARASOTA COUNTY

This Amended and Restated Joint Planning and Interlocal Service Boundary Agreement (the "Agreement") is made and entered into this Zhi day of Cohoc, 2010, by and between the City of Venice, a municipal corporation organized and existing under the laws of the State of Florida (the "City") and Sarasota County, a charter county and political subdivision of the State of Florida (the "County").

WHEREAS, in January 2007, the City and the County entered into a Joint Planning and Interlocal Service Boundary Agreement; and

WHEREAS, in December 2008, the Joint Planning and Interlocal Service Boundary

Agreement was amended by the City and the County; and

WHEREAS, the City and the County desire to amend and restate the Joint Planning and Interlocal Service Boundary Agreement to eliminate certain Potential Annexation Areas, update the maximum densities in the Potential Annexation Areas in a manner consistent with the City's EARbased amendments to its comprehensive plan, limit the City's ability to annex in a manner that creates enclaves, and to require that annexed areas be compact; and

WHEREAS, the City possesses Municipal Home Rule Powers pursuant to Article VIII, Section 2(b), Florida Constitution. and Section 166.021, Florida Statutes; and

WHEREAS, the County possesses Home Rule powers as a Charter County pursuant to Article

VIII, Section 1(g), Florida Constitution and Section 125.01, Florida Statutes; and

WHEREAS, the Florida Interlocal Cooperation Act of 1969, Section 163.01, Florida Statutes, encourages and empowers local government to cooperate with one another on matters of mutual interest and advantage, and provides for interlocal agreements between local governments on matters such as annexation and joint planning; and

WHEREAS, the Municipal Annexation Or Contraction Act, Chapter 171, Part I, Florida

Statutes, and the Interlocal Service Boundary Agreement Act, Chapter 171, Part II, Florida

Statutes, recognizes the use of interlocal service boundary agreements and joint planning

agreements as a means to coordinate future land use, public facilities and services, and protection

of natural resources in advance of annexation; and

WHEREAS, the Local Government Comprehensive Planning and Land Development

Regulation Act, Chapter 163, Part II, Florida Statutes, requires that counties and cities include in
their respective planning efforts intergovernmental coordination and particularly, mechanisms for
identifying and implementing joint, planning areas, especially for the purpose of annexation; and

WHEREAS, the State Comprehensive Plan requires local governments to direct development to those areas which have in place the land and water resources, fiscal abilities and service capacities to accommodate growth in an environmentally acceptable manner; and

WHEREAS, the State Comprehensive Plan requires local governments to protect the substantial investment in public facilities that already exist and to plan for and finance new facilities in a timely, orderly, and efficient manner; and

WHEREAS, the City and the County wish to identify lands that are logical candidates for future annexations, the appropriate land uses and infrastructure needs and provider for such lands, ensure protection of natural resources and to agree on certain procedures for the timely

review and processing of development proposals within those areas; and

WHEREAS, the City and the County wish to identify lands within the existing City limits which will be subject to certain procedures and substantive standards during the development review process undertaken by the City; and

WHEREAS, the City and the County wish to identify lands within the unincorporated area of the County which will be subject to certain procedures and substantive standards during the development review process undertaken by the County; and

WHEREAS, the extension of City and County facilities and services can only be provided in prioritized phases if the process and timing of annexation and development review processes for certain designated areas of the City and County are clearly identified and jointly agreed upon in advance of the City and County capital planning, commitment, and expenditure; and

WHEREAS, Subsection 163.3171(3), Florida Statutes, provides for the adoption of joint planning agreements to allow counties and municipalities to exercise jointly the powers granted under the Act; and

WHEREAS, the agreement of the County to waive its rights to contest future annexations within a defined geographic area, pursuant to the conditions provided herein, and refrain from proposing or promoting any Charter amendment that negates the terms and conditions of this Agreement is a material inducement to the City to enter into this Agreement; and

WHEREAS, the agreement of the City to undertake annexation and joint planning efforts in a manner that is coordinated with the County is a material inducement to the County to enter into this Agreement; and

WHEREAS, the City Council of the City, after consultation with its staff, has determined

that the lands included in the Joint Planning Area described herein may be necessary to reasonably accommodate urban growth projected in the City during the term of this Agreement; and

WHEREAS, the City and the County find that the benefits of intergovernmental communications and coordination will accrue to both Parties, as evidenced by numerous existing Interlocal Agreements; and

WHEREAS, the elected officials of the City and the County have met and negotiated in good faith to resolve issues relating to annexation and joint planning and wish to memorialize their understanding in this Agreement; and

WHEREAS, this Agreement is entered into pursuant to the authority of Article VIII of the Florida Constitution, the Sarasota County Home Rule Charter, the City of Venice Charter, and Chapters, 125, 163, 166 and 171, Florida Statutes (2009).

NOW, THEREFORE, in consideration of the mutual covenants set forth in this Agreement, the receipt and sufficiency of which are hereby acknowledged, the City and the County agree as follows:

- Incorporation of Preamble. The Preamble above is true and correct and incorporated into
 this Agreement as if fully set forth herein.
- Establishment of Joint Planning Area. To establish the means and process by which future annexations and planning activities will be accomplished, the City and the County (the "Parties") hereby establish a Joint Planning Area (JPA), depicted in Exhibit "A," attached hereto and incorporated herein by this reference. All areas specifically delineated, mapped and referenced in the legend on Exhibit A are within the JPA.
- Limitation on Future Annexations by the City.

- A. The City will not annex any lands other than those designated as Potential

 Annexation Areas on Exhibit A hereto during the term of this Agreement.

 Potential Annexation Areas consist of land likely to be developed for urban purposes under the term of this Agreement and which are therefore appropriate for annexation by the City. Notwithstanding this provision, the County agrees that the City may annex enclaves, as defined in Chapter 171, Florida Statutes, in existence on the date of this Agreement.
- B. The City and County agree that the City shall provide notice to the County within twenty (20) days of receipt of any petition to annex properties within the JPA and include a report confirming consistency of the City's planned service delivery with the terms of this Agreement.
- 4. County Consent to Annexations by the City. If the annexation ordinances of the City are adopted under the conditions set forth in this Agreement, the County will not challenge, administratively, judicially, or otherwise, any annexations by the City that annex lands within the Potential Annexation Areas unless the annexed property is not contiguous, as defined in Chapter 171, Florida Statutes, to a City boundary, not compact, or cannot be adequately and reasonably served by police and fire services, or is inconsistent with this Agreement.
- 5. Annexation of Lands Within the JPA: The City may annex lands within the JPA set forth in Exhibit A in accordance with this Agreement upon adoption of the comprehensive plan amendments required to implement this Agreement and upon the City's receipt of a petition for annexation from the persons who own the property proposed to be annexed and the property is contiguous, as defined in Chapter 171, Florida Statutes, to the

municipal boundaries of the city and the area to be annexed is compact. In addition, the

City agrees that it will not create new or expanded enclaves within Potential Annexation

Areas.

- Land Use, Infrastructure and Environmental Agreements for Potential Annexation Areas.
 - A. Process for Incorporating Potential Annexation Areas into City Comprehensive Plan. Future land uses are identified herein and agreed to by the City and County

for each of the areas within the Potential Annexation Areas set forth on Exhibit A. These future land uses were examined during the City's comprehensive plan update pursuant to the Evaluation and Appraisal Report. During the process to update the comprehensive plan, the City and County agreed on future land use categories for the specific lands in each of the joint planning areas identified below as Potential Annexation Areas. The City adopted the future land uses as an overlay to its comprehensive plan. Specific policies addressing allocations of acreage, density, and intensity of development have been included for each future land use category set forth in Exhibit B. Once in effect, the overlay will serve to govern any future land use map amendments occurring after annexation. Prior to annexation, the County will not revise its future land uses to redesignate any Potential Annexation Area parcels to a use incompatible with the designations set forth in this Agreement or the overlay. The County is under no obligation to change the land use designations for any parcel designated as a Potential Annexation Area and in the event of a change in the land use will apply the land use category which most closely meets the requirements set forth in Paragraph B, below.

- B. Agreements on parcels. The matrix set forth as Exhibit B and the following provisions are applicable to the land uses, water and sewer provider, timing of likely infrastructure availability, transportation improvements and environmental considerations of the areas within the JPA whether they are annexed by the City or are developed within the unincorporated area of the County:
 - Comprehensive Plan for Subarea 1 (area abutting I-75 and extending approximately 0.73 mile northward and approximately 0.60 mile eastward of the intersection of I-75 and Cow Pen Slough) is 5 to 9 units per acre, calculated on a gross area basis. The land use adopted for Subarea 2 (area abutting Knights Trail Road and extending approximately 0.75 mile westward of Knights Trail Road) is up to 5 units per acre. Up to 50% of the acreage in Area 1 will be allowable for nonresidential (retail, office space, industrial and manufacturing) uses. The total square footage of nonresidential uses allowed in this are shall not exceed a floor area ratio (FAR) of 2.0. Development shall be served by City water and sewer. The Party with jurisdiction over the development application will require transportation improvements to the intersection of Knight's Trail and Rustic Lane to meet County standards and to be provided by the developer.
 - (2) Area 2A: Auburn Road to 1-75 Neighborhood: The land use adopted in the Venice Comprehensive Plan for this area is a maximum of 3 units per acre, calculated on a gross acreage basis. Up to 10% of the acreage in Area 2 will be allowable for accessory nonresidential (retail, office, and commercial) uses.

- The square footage of the accessory nonresidential uses allowed in this Area shall not exceed a 0.25 FAR. Development shall be served by City water and sewer.
- (3) Area 2B- 1-75 to Jacaranda Boulevard: The land use adopted in the Venice Comprehensive Plan for Subarea 1 (north of Ewing Drive) is a maximum of 9 units per acre, calculated on a gross acreage basis. The land use adopted for Subarea 2 (south of Ewing Drive and north of Curry Creek) is 13 units per acre, calculated on a gross acreage basis. The land use adopted for Subarea 3 (south of Curry Creek) is 18 units per acre, calculated on a gross acreage basis. Up to 50% of the acreage in this sector will be allowable for nonresidential (retail, office space, industrial and manufacturing) uses. The total square footage of nonresidential uses allowed in this Area shall not exceed a 2.0 FAR. Development shall be served by City water and County sewer. The Party with jurisdiction over the development application shall require that right of way be dedicated by the developer for improvements to Jacaranda Boulevard and be completed with appropriate contributions from the developer consistent with the standards in the County's land development regulations.
- (4) Area 3 Border Road to Myakka River Neighborhood: The land use adopted in the Venice Comprehensive Plan for Subarea 1 (west of North Jackson Road) is a maximum of 5 units per acre, calculated on a gross area basis. The land use adopted for Subarea 2 (east of North Jackson Road) is a maximum of 3 units per acre, calculated on a gross area basis. Development shall be served by City

Α-8

water and County sewer. The Party with jurisdiction over the development application shall require that transportation improvements including the extension of Jackson Road from Border Road to Laurel Road as a two-lane facility will be required to be provided by the developer consistent with the standards in the County's land development regulations. The City will support the acquisition of conservation interests in properties along the Myakka River, or where they are not acquired, require a Conservation Easement for annexed properties along the Myakka River.

- (5) Area 4 South Venice Avenue Neighborhood: The land use adopted in the Venice Comprehensive Plan for this Area is a maximum of 7 units per acre, calculated on a gross acreage basis. Up to 33% of the acreage will be allowable for nonresidential (retail, office and commercial) uses. The square footage of nonresidential uses allowed in this Area shall not exceed a 1.5 FAR. Development shall be served by City water and sewer. Interconnections between City and County water and sewer facilities shall be evaluated. The Party with jurisdiction over the development application shall require necessary transportation improvements including a neighborhood roadway interconnection to Hatchett Creek Boulevard to be provided by the developer.
- (6) Area 5 Laurel Road Mixed Use Neighborhood: The land use adopted in the Venice Comprehensive Plan for this Area is a maximum of 8 units per acre, calculated on a gross acreage basis. For Subarea 1 (north of the proposed connection between Laurel Road and the proposed Honore Avenue extension).

up to 33% nonresidential acreage shall be allowed. For Subarea 2 (south of the proposed connection between Laurel Road and the proposed Honore Avenue extension), up to 50% nonresidential acreage shall be allowed. For Subarea 3 (south of Laurel Road), up to 100% nonresidential acreage is allowed. The square footage of nonresidential uses allowed for each subarea shall not exceed a 2.0 FAR. Development shall be served by County water and sewer. The Party with jurisdiction over the development application shall require that transportation improvements shall be consistent with the proposed Pinebrook/ Honore Road Extension alignment as depicted on the County thoroughfare plan and be constructed with appropriate contributions from the developer consistent with the County's land development regulations.

- (7) Area 6—Pinebrook Road Neighborhood: The land use adopted in the Venice Comprehensive Plan for this Area is a maximum of 3 units per acre, calculated on a gross acreage basis. Nonresidential uses shall not be permitted in this Area. Development shall be served by City water and sewer. The Party with jurisdiction over the development application shall require dedication of right of way for future four-laning of Pinebrook Road if the City and County agree that such an improvement is necessary. The improvement shall be constructed, with appropriate contributions from the developer, consistent with the standards in the County land development regulations.
- (8) <u>Area 7 Auburn Road Neighborhood:</u> The land use adopted in the Venice Comprehensive Plan for this Area is a maximum of 5 units per acre.

- Nonresidential uses shall not be permitted in this Area. Development shall be served by City water and sewer.
- (9) Area 8 Gulf Coast Boulevard Neighborhood: The maximum residential density adopted in the Venice Comprehensive Plan for this Area shall not exceed 3.5 units per acre, calculated on a gross acreage basis. Development shall be served by City water and sewer.

Intergovernmental Review and Coordination.

- A. <u>Coordination of Developments of Extrajurisdictional Impacts.</u> The City and County agree that the impacts of certain development, herein referred to as Developments of Extrajurisdictional Impacts, in close proximity to the municipal boundaries of the City, whether within the City limits or in the unincorporated area of the County, require close coordination between the Parties in order to assure the orderly and efficient provision of public facilities and services and compatibility of land uses.
- B. <u>Developments of Extrajurisdictional Impact</u>, defined. "Development of Extrajurisdictional Impact" shall have the following meaning: any development within the Joint Planning Area set forth on Exhibit A hereto that either results in the creation of more than-twenty-five (25) dwelling units or 25,000 square feet of non-residential building area or the consumption of five percent (5%) of the remaining, available capacity of an affected roadway.
- C. <u>Coordination of County Planning Activity.</u> The County will give the City Planning Director, or designee, written notice of the following matters or applications that relate to Developments of Extrajurisdictional Impacts, as defined above, located

within the unincorporated area of the County depicted on Exhibit A hereto:

- Comprehensive Plan Amendments;
- (2) Rezonings; or
- Special exceptions.
- D. <u>Development Proposals within the City's Jurisdiction.</u> The City will give the County Planning Director, or designee, written notice of the following matters or applications that relate to Developments of Extrajurisdictional Impacts, as defined above, located within the municipal boundaries of the City depicted on Exhibit A hereto:
 - Comprehensive Plan Amendments;
 - (2) Rezonings; or
 - Special exceptions.
- E. <u>Process for Coordination of Developments of Extrajurisdictional Impacts.</u> The Parties will adhere to the following process in order to facilitate intergovernmental coordination regarding Developments of Extrajurisdictional Impact:
 - (I) Not later than thirty (30) days after receiving the application, and in no event less than, thirty (30) days prior to any public hearing on a proposed Development of Extrajurisdictional Impact, the Party with approval authority (the "Approving Party") will transmit the application packet for the proposed development, including all back-up material, to the other Party (the "Reviewing Party").
 - The Approving Party will transmit any substantive changes to the application packet made during the review process to the Reviewing

- Party within five (5) business days of its receipt by the Approving Party.
- b. The Reviewing Party will transmit comments within twenty (20) working days of receipt of the item(s) listed in subparagraphs C. 1, 2, and 3, and D.1, 2, and 3, above. If the Reviewing Party does not respond in writing within twenty (20) working days; then it is deemed to have no recommended conditions for inclusion in the comprehensive plan amendment, rezoning, or special exception.
- The Parties agree to take reasonable steps to facilitate the review process set forth herein.
- (2) Agreement to Incorporate Conditions.
 - a. The City's recommendation to the City Planning Commission and.
 City Council to approve, approve with conditions, or deny a
 proposed Development of Extrajurisdictional Impact will set forth all
 County-proposed stipulations that are based on adopted County
 standards, neighborhood and community plans, industry standards, or
 common agreement between the City and County.
 - b. The County's recommendation to the County Planning Commission and County Commission to approve, approve with conditions, or deny a proposed Development of Extrajurisdictional Impact will set forth all City-proposed stipulations that are based on adopted City standards, neighborhood and community plans, industry standards, or common agreement between the City and

County.

- F. Approval of Reviewing Party Not Required.
 - Notwithstanding the provisions set forth in Section 7. E. (2) hereof, unless otherwise specified herein in Paragraphs 6 and 1³0, the Parties will not construe any provision of this Agreement to require:
 - City approval of the County's planning activities or of Developments of Extrajurisdictional Impact within the unincorporated area of the County; or
 - (2) County approval of the City's planning activities, or of Developments of Extrajurisdictional Impact within municipal boundaries of the City.
- 8. Areas of Infrastructure Coordination: Within the JPA as designated on Exhibit A hereto, the Parties agree to coordinate and cooperate with each other to ensure the efficient provision of infrastructure within these areas and will endeavor to achieve parity in the location of public facilities and services. The Parties will investigate possible system interconnections, co-location of facilities and joint financing and construction of regional infrastructure.
- Alternative Dispute Resolution.
 - A. The Parties agree to resolve any dispute related to the interpretation or performance of this Agreement in the manner described in this Section. Either Party may initiate the dispute resolution process by providing written notice to the other Party. Initiation of the dispute resolution process shall operate as a stay of the action which is the subject of the dispute.
 - B. Notwithstanding the foregoing, in the event that either Party determines in its sole discretion and good faith that it is necessary to file a lawsuit or other formal challenge in order to meet, a jurisdictional time deadline, to obtain a temporary

injunction, or otherwise to preserve a legal or equitable right, such lawsuit or challenge may be filed, but upon the filing and any other act necessary to preserve the legal or equitable right or to obtain the temporary injunction, the Parties shall thereafter promptly file a joint motion with the reviewing court or administrative law judge requesting that the case be abated in order to afford the Parties an opportunity to pursue the dispute resolution procedures set forth herein. If the abatement is granted, the Parties shall revert to and pursue the dispute resolution procedures set forth herein.

- C. After transmittal and receipt of a notice specifying the areas of disagreement, the Parties agree to meet at reasonable times and places, as mutually agreed upon, to discuss the issues.
- D. If discussions between the Parties fail to resolve the dispute within sixty (60) days of the notice describe in subparagraph A, above, the Parties shall appoint a mutually acceptable neutral third Party to act as a mediator. If the Parties are unable to agree upon a mediator, the City Shall request appointment of a mediator by the Chief Judge of the Circuit Court in and for Sarasota County, Florida. The mediation contemplated by this Section is intended to be an informal and non-adversarial process with the objective of helping the Parties reach a mutually acceptable and voluntary agreement. The decision-making shall rest solely with the Parties. The mediator shall assist the Parties in identifying issues, fostering joint problem-solving, and exploring settlement alternatives.
- E. If the Parties are unable, to reach, a mediated settlement within ninety (90) days of the mediator's appointment, either Party may terminate the settlement discussions

- by written notice to the other Party.
- F. Either Party must initiate litigation or move to end the abatement specified in Paragraph B, above, within thirty (30) days of the notice terminating the settlement discussions or such action is barred. Resolution by failure to initiate litigation shall not be considered to be acceptance of the interpretation, position or performance of the other Party in any future dispute.
- G. The Parties agree that this dispute resolution procedure satisfies the requirements of Chapter 164, Florida Statutes.

Agreement on Additional Substantive Standards and Issues:

In addition to the matters set forth above, the Parties agree to the following additional substantive standards and issues:

- A. Each party agrees that as a part of its review of development applications within the Joint Planning Areas set forth in Exhibit A it will apply its own comprehensive plan policies, land development regulations and methodologies to assess the impacts on the public facilities for which it is financially responsible. In addition, the application will be provided to the other party which will conduct a concurrency review based on its comprehensive plan policies, land development regulations and methodologies to address impacts to public facilities which are its financial responsibility. Any concurrency approval will incorporate the results of both reviews.
- B. Right of way for roadways that are designated as future thoroughfares shall be dedicated to the City or the County or their respective designees, as applicable, and construction and maintenance responsibilities for the roadways will be assigned to development interests unless otherwise mutually agreed by the Parties.

- C. Any development authorized by the County within an enclave shall be conditioned upon a requirement that development shall connect to City utilities as they become available.
- The Parties will evaluate regional water supply sources, interconnections and joint storage facility locations.
- E. The Parties will support protection of the Myakka River corridor through the implementation of the Myakka Wild and Scenic River Management Plan and will prohibit new or increased access of motorized watercraft to the River within the Joint Planning Areas set forth in Exhibit A. Buffers for new developments with the Myakka River Protection Zone shall be a minimum of two hundred twenty (220) feet.
- F. The City commits to continue to participate in development and implementation of the Habitat Conservation Plan with the County.
- G. The Parties agree that the County's Manatee Protection Plan requirements shall apply to the areas of the Myakka River located within the Joint Planning Areas set forth in Exhibit A.
- H. The City agrees to enforce any lawful conditions imposed by the County in conjunction with the issuance of land use and development permits within an annexation area unless and until such conditions are modified, changed and/or deleted through the City's comprehensive plan and land development regulations. The County will serve a consultative role to provide assistance in enforcement action if requested by the City.
- The City agrees to use the County land use compatibility principles during the review of each zoning petition for any parcel located within the Joint Planning

Areas set forth on Exhibit A and on properties within the City adjoining such areas. Within the Coordination and Cooperation Areas set forth on Exhibit A, the County agrees not to revise its future land uses prior to confirmation of compatibility by the City. The land use compatibility reviews referenced above shall include an evaluation of land use density, intensity, character or type of use proposed, and an evaluation of site and architectural mitigation design techniques. Potential incompatibility shall be mitigated through techniques including, but not limited to: (i) providing open space, perimeter buffers, landscaping and berms; (ii) screening of sources of light, noise, mechanical equipment, refuse areas, delivery areas and storage areas; (iii) locating road access to minimize adverse impacts, increased building setbacks, step-down in building heights; and (iv) increasing lot sizes and lower density or intensity of land use.

- J. The Parties agree to undertake a review and evaluation of operational and maintenance responsibilities of transportation facilities located within City limits.
- K. The Parties agree to cooperate on the preparation and implementation of any neighborhood or community plans within the areas subject to this Agreement.
- L. The Parties agree to establish and maintain wildlife corridors and coordinate with the state and federal wildlife agencies when reviewing development proposals within the Joint Planning Areas set forth in Exhibit A.
- M. In the event that any modifications to permits of the Southwest Florida Water Management District are necessary to reflect changes in the entity responsible for managing surface water under such permits as a result of annexation, the Parties agree to jointly pursue such amendment within thirty (30) days of the annexation.

N. For purposes of this Agreement, "Conservation" includes, but is not limited to, wetland and upland habitat protection and management, establishing and maintaining habitat and wildlife corridors, establishing and maintaining environmental buffers, and providing for limited improvements to facilitate passive recreation. Conservation areas shall be designated on master, preliminary and final plans (or their equivalent), and site development plans, and shall be protected in perpetuity.

Other Rights and Agreements.

- A. Other Rights. Nothing in this Agreement precludes either the City or the County from exercising its rights pursuant to Chapters 380, Florida Statutes, to challenge any regional impact development order.
- B. Other Contemporaneous Agreements. The Parties do not intend for this Agreement to amend, modify, supersede, or terminate any other agreement between the City and County in effect as of January 9, 2007.

Notice to Parties.

All notices, consents, approvals, waivers, and elections that any Party requests or gives under this Agreement will be in writing and shall be given only by hand delivery for which a receipt is obtained, or certified mail, prepaid with confirmation of delivery requested. Notices will be delivered or mailed to the addresses set forth below or as either Party may otherwise designate in writing.

If to the County:

Sarasota County Attn: County Administrator 1660 Ringling Blvd. Sarasota, FL 34236

If to the City:

City of Venice Attn: City Manager 401 West Venice Avenue Venice, FL 34285

Notices, consents, approvals, waivers, and elections will be deemed given when received by the Party for whom intended.

Discharge.

This Agreement is solely for the benefit of the City and the County, and no right or cause of action shall accrue upon or by reason hereof, to or for the benefit of any third party. Nothing in this Agreement, either expressed or implied, is intended or shall be construed to confer upon or give any person, corporation or governmental entity other than the Parties any right, remedy or claim under or by reason of this Agreement or any provisions or conditions hereof, and all of the provisions, representations, covenants, and conditions herein contained shall inure to the sole benefit of and shall be binding upon the Parties and their respective representatives, successors and assigns.

Validity of Agreement.

The City and the County each represent and warrant to the other its respective authority to enter into this Agreement, acknowledge the validity and enforceability of this Agreement, and waive any future right or defense based on a claim of illegality, invalidity, or unenforceability of any nature. The City hereby represents, warrants and covenants to and with the County that this Agreement has been validly approved by the Venice City Council at a public hearing of the Venice City Council held pursuant to the provisions of Section 163.3171(3), Florida Statutes, and Chapter 171, Part II, Florida Statutes, that it has been fully executed and delivered by the City, that it constitutes a legal, valid and binding

contract enforceable by the Parties in accordance with its terms, and that the enforceability hereof is not subject to any impairment by the applicability of any public policy or police powers. The County hereby represents, warrants and covenants to and with the City that this Agreement has been validly approved by the Sarasota County Board of County Commissioners at a public hearing of the Board held pursuant to the provisions of Section 163.3171(3), Florida Statutes, that it has been duly executed and delivered by the County, that it constitutes a legal, valid and binding contract enforceable by the Parties in accordance with its terms, and that the enforceability hereof is not subject to any impairment by the applicability of any public policy or police powers.

Enforcement.

This Agreement shall be enforceable by the Parties hereto by whatever remedies are available in law or equity, including but not limited to injunctive relief and specific performance.

Covenant to Enforce.

If this Agreement or any portion hereof is challenged by any judicial, administrative, or appellate proceeding (each Party hereby covenanting with the other Party not to initiate or acquiesce to such challenge or not to appeal any decision invalidating any portion of this Agreement), the Parties collectively and individually agree, at their individual sole cost and expense, to defend in good faith its validity through to a final judicial determination, unless both Parties mutually agree in writing not to defend such challenge or not to appeal any decision invalidating any portion of this Agreement.

Term and Review.

A. <u>Original Term.</u> This Agreement shall take effect upon its filing with the Clerk of the Circuit Court of Sarasota County and, unless amended or extended in accordance with

- its terms, shall expire on June 30, 2032.
- B. Extension: This Agreement shall be automatically extended past the original term for one additional ten (10) year term unless either the City or the County, as the case may be, delivers a notice of non-renewal to the other Party at least one hundred eighty (180) days prior to the expiration of the original term of this Agreement. If it is extended for an additional ten (10) year term, this Agreement shall be automatically extended for one additional five (5) year term unless either the City of the County, as the case may be, delivers a notice of non-renewal to the other Party at least one hundred eighty (180) days prior to the expiration of the ten (10) year extension. A Party delivering such a notice of non-renewal as aforesaid may, in such Party's sole discretion, revoke such notice of non-renewal at any time prior to the expiration date of the original term or any extended term of this Agreement.
- C. <u>Review.</u> During the comprehensive plan Evaluation and Appraisal Report review process required by Chapter 163, Florida Statutes, each Party will review the terms of this Agreement and consider amendments, as necessary.
- D. If the law does not allow this Agreement to have the term set forth above, then the term shall be twenty (20) years or the maximum term of years allowed by law, whichever is greater, and at least eighteen (18) months before the expiration of the twenty (20) year term the Parties agree to commence negotiations for another interlocal agreement to govern the matters addressed in this Agreement.
- 18. 19 <u>Amendment.</u> Amendments may be proffered by either Party at any time. Proposed amendments shall be in writing and must be approved by a majority of the boards of both Parties or shall be considered not adopted.

- 19. Future Charter Amendments: The Parties agree that in the event the Sarasota County

 Charter is amended to require a joint planning agreement or similar agreement as a

 condition for future annexations or to otherwise provide restrictions or conditions on

 planning, design or regulatory functions and prerogatives currently within the authority of

 municipalities located in Sarasota County, that this Agreement shall constitute full

 compliance with such a requirement. The County agrees to provide the City with notice and
 an opportunity to provide charter amendment language sufficient to accomplish this purpose.

 During the term of this Agreement, Sarasota County shall not propose or adopt any charter
 amendment that negates the terms and conditions of this Agreement.
- 20. <u>Subsequent Legislative Enactments.</u> The Parties agree and covenant, having given and received valuable consideration for the promises and commitments made herein, it is their desire, intent and firm agreement to be bound by and observe the terms of this Agreement wherever such terms are more stringent than those subsequently enacted by the Legislature.

Miscellaneous.

- A. <u>Entire Agreement.</u> Except as otherwise set forth herein, this Agreement embodies and constitutes the entire understanding of the Parties with respect to the subject matters addressed herein, and all prior agreements, understandings, representations and statements, oral or written, are superseded by this Agreement.
- B. Governing Law and Venue. The laws of the State of Florida shall govern this Agreement, and venue for any action to enforce the provisions of this Agreement shall be in the Circuit Court of the Twelfth Judicial Circuit of Florida, in and for Sarasota County, Florida.

- C. Compliance with Chapter 171, Part H, Florida Statutes. The Parties agree that this Agreement also meets the requirements of Chapter 171, Part II, Florida Statutes. The Parties agree that pursuant to Section 171.204, Florida Statutes, the restrictions on the character of land that may be annexed pursuant to Chapter 171, Part I, Florida Statutes, shall not be restrictions on land that may be annexed in accordance with this Agreement provided that such land is contiguous, urban in character, and compact and otherwise meets the terms and conditions of this Agreement.
- 21. Severability. Any term or provision of this Agreement that is invalid or unenforceable in any situation in any jurisdiction shall not affect the validity or enforceability of the remaining terms and provision hereof or the validity or enforceability of the offending term or provision in any other situation or in any other jurisdiction.

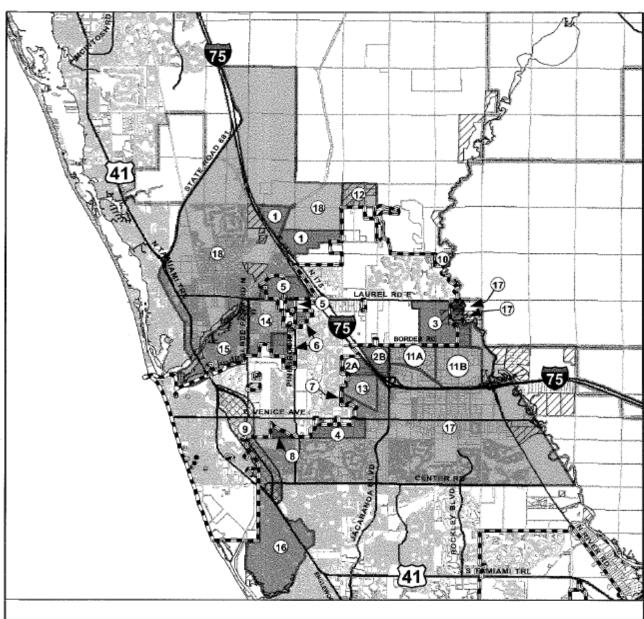
IN WITNESS WHEREOF, the CITY OF VENICE, FLORIDA has caused this

Agreement to be executed by its Mayor and affixed its official seal, attested by its Clerk pursuant
to the Authorization of the Venice City Council, and SARASOTA COUNTY, FLORIDA has
caused this Agreement to be executed by its Chair and affixed its official seal, attested by its

Clerk, pursuant to the authorization of the Board of County Commissioners, on the day and year
indicated below.

	City Council
	City of Venice, Florida
	/.
	61
	70110
	By:
	Ed Martin, Mayor
	,,
ATTEST:	
(XAS. 15 TILLAL	
Jul Lucy	
Lori Stelzer, City Clerk	
Approved as to form and Execution:	
Approved as to form and Execution:	
By: Robert C. Anderson, Attorney for	
the City of Venice, Florida	

	Board of County Commissioners Sarasota County, Florida
ATTEST: Seputy Clerk	By: Joseph A. Barbetta, Chair
Approved as to form and Execution:	
By: HIL Styl Silen-	
*	



JOINT PLANNING AREA

Legend



POTENTIAL ANNEXATION AREAS



POTENTIAL COORDINATION/COOPERATION AREA (NO ANNEXATION)



EXISTING JOINT PLANNING STUDY



ESLPP PROTECTION PRIORITY SITE

NOTE: Area 6 clarification arrow added 5/20/08; additional clarifications made October 2010: four areas (former areas 4, 9A, 9B and 10 deleted from Potential Annexation Area (Green Areas) and added to Potential Coordination/ Cooperation (Blue Areas as areas 10, 11A, 11B and 12 [all other areas renumbered accordingly].

Total P. 200 Indiana Pangerant SCR and Association (SCR) (Scripture Scripture Scriptur





		Joint Portential Annex	Joint Planning Agreement Matrix PUTENTIAL ANNA XATEM STREET STREET STREET AND			
Location Appear.	Existing County Future Land	Maximum Allowable Density per City of Venter Comprehensive Plan (Apapror) 2010)	Transportation	Water and Sewer	Environmental	Tireing of infrastructure Availability (Years)
91 (Rustic Road) 489	County Semi-Rural	Subarea 1: 5 to 9 d.u/ac. Subarea 2: 5 d.u./ac.	Intersection Improvements on Kolght's Trail	City Water and Sewer	No Issues Identified	6-15
#2A (Auburn Road to F75) 176	County Moderate Density Residential	3 d.u./ac.	No issues identified	West of L75, City Water and Sewer	No issues identified	1-10
#28 (F75 to Jacaranda 275 Boulevand)	County Semi-Rural, Commercial	Subarea 1: 9 d.u/ar. Subarea 2: 13 d.u./ar. Subarea 3: 18 d.u./ar.	Require ROW Dedication for Jacananda Blvd.	East of 1-75, City Water and County Sewer	No Issues Identified	1-10
83 (Bonder Road to Myska 629	County Semi-Rural	Subarea 2: 5 d.u./ac. Subarea 2: 3 d.u./ac.	Extend Jackson Road from Border Road to Laurel Road as two-lane facility	City Water and County Sawer	City will support purchase or require conservation easement along filver	989
64 (South Venice Avenue) 239	Commercial, Medium Density Residential	7 du/ac.	Potential Neighborhood Roadway Interconnection to Hatchett Creek Road	Olty Water and Sewer, Evaluate Interconnections	No Issues identified	1.10
#S [Laurel Road Mixed Use] 296	County Moderate Density Rusidential, Medium Density Rusidential, Mixed Use	8 du/ac.	Maintain Consistency with Pinebrook / Henore Road Extension	County Water and Sewer	No Issues Identified	1.15

#6 (Pinchronic Road) 222 County Moderate Dentity 3 d.u./ec. ROW for Loure tour-bening of City Where and For bases identified 1-15 sheet control for the fact and rouning rend further south Rowers. For the fact and rouning rend further south Rowers. For the fact and rouning rend further south Rowers. For the fact and rouning rend further south Rowers. For the fact and rouning rend further south Rowers. For the fact and rouning rend further south Rowers. For the fact and rouning rend further south Rowers. For the fact and rouning rend further south Rowers. For the fact and rouning rend further south Rowers. For the fact and rouning rend further south Rowers. For the fact and rouning rend further south Rowers. For the fact and rouning rend further south Rowers. For the fact and rouning rend further south Rowers. For the fact and rouning rend further south Rowers. For the fact and rouning rend further south Rowers. For the fact and rouning rend for the fa	25 County Moderate Density 3 d.u./ac. 25 County Moderate Density S.d.u./ac. 83 County Moderate Density 3.5 d.u./ac. Residential 3.5 d.u./ac. 84 County Moderate Density 3.5 d.u./ac.		No Issues identified No Issues identified No Issues identified	1 - 15 N/A (existing)
25 County Moderate Density Assistant Seidential Sewer Sewer No Issues Identified Sewer Sewer Sewer Sewer Sewer Sewer Sewer No Issues Identified Sewer No Issues	25 County Moderate Density Residential County Moderate Density Residential		No Issues Identified No Issues Identified	1 - 5 N/A (excisting)
233 County Moderate Density 3.5 d.u./sc. No issues identified City Water and No issues identified Sever Statistic County Future Land Maximum Allowable Density per City of Transportation Water and Sever Environmental Arrange Las Arrange Arrange Arrange Las N/A (1 Bypass widening Water and Sever Water and Sever M/A (1 Bypass widening Water and Sever Landschon respective jurisdiction respective jurisdiction	33 County Moderate Denaity Residential		No issues identified	N/A (existing)
EXISTING JONY PLANTING STUDY (Red Hatched Areas an Exhibit A) Aleganda, Existing County Future Land Management Allawable Density per City of Arrange Lise Comprehensive Plan Maldothed Thansportation Water and Sewer Land County In/A within this JPA 41 Bypass widening Water and Sewer within each respective Jurisdiction	_			
Agreede. Existing County Future Land Venice Comprehensive Plan (Adopted Transportation Water and Sewer Environmental County Future Lase 2000) 732 NJ/A R/A City and County support US City and County M/A within this JPA 41 Bypass widening Water and Sewer within each respective (unsoletion		Dir A)		
732 N/A City and County support US City and County H/A within this JPA. 41 Bypass widening Water and Sewer within each respective purisitive and the contract of the contract	Approx. Existing County Future land Venice Comprehensive Plan (Adopted Acreage Language)		Environmental	Timing of infrastructu Availability (Years)
	732 N/A N/A		N/A within this JPA	N/A within this JPA

County Najor Employment County Najor Employment Control Najor Employment County Major Employment County Najor Employment Employment County Najor Employment Employment County Najor Employment Employment County Najor Employment Employment Employment Employment Employment	Accessed Bills	Account	Existing County Future Land	POTENTIAL COORDINATION / COOPERATION AREA INO ANNIXATION - Blue Areas on contest Al-	Transmentation	Water and Sewer	Caultonmental	Timing of infrastructure
County Najor Employment County Major Employment Center, Rural Rural County Water and County Water and No Issues Identified Center, Rural Rural Rural County Water and No Issues Identified County Water and Chy will support Low Density Residential, Low Density Residential, Low Density Residential, Low Density Residential, Moderate Moderate Density Residential, Moderate Density Residential, Low Density Residential, Moderate Density Residential, Commercial Moderate Density Residential, Modera	200	Acresign	Use	Cand Uses	undersodeue.	III MARK DUP JAIR W	CONTROLLEGISSI	Availability (Years)
County Major Employment County Major Employment Center, Bural Rural Ru		Cš	County Rural	Rural	No Issues	County Water and Sewer	Otty will support conservation easement along River	un J
Rural Rural Rural Phientain Phientain County Water and Grid Metwork; Include Sewer Sewer County Water and Grid Metwork; Include Sewer Se	1	307	County Major Employment Center, Rural	County Major Employment Center, Rural	Maintain Intercornections with Grid Network	County Water and Sewer	No issues identified	10 - 25
County Parish County Parish Low Density Residential, Moderate Density Residential, Low Density Residential, Moderate Density Residential, Low Density Residential, Moderate Density Residential, Moderate Density Residential, Low Density Residential, Moderate Density Res		551	Rural	Rural	Meintain Interconnections with Grid Network; Include the extension of Jackson Road	County Water and Sewer	No lesues identified	10-25
Low Density Residential, Low Density Residential, Moderate Density Residential, Density Residential, Moderate Density Residential, Moderate Density Residential, Moderate Density Residential, Density Residential, Moderate Density Residential, Moderate Density Residential, Moderate Density Residential, Commercial Low Density Residential, Density Residential, Moderate Density Residential, Commercial Moderate Density Residential, Moderate Density Residential, Moderate Density Residential, Commercial Moderate Density Residential, Density Residential, Density Residential, Moderate Density Residential, Density Residential, Moderate Density Residential, Density Residential, Moderate Density Residential, Moderate Density Residential, Density Residential, Moderate Density Residential, Moderate Density Residential, Moderate Density Residential, Density Residential, Density Residential, Moderate Density Residential, Density Residential, Moderate Density Residential, Moderate Density Residential, Moderate Density Residential, Moderate Density Residential, Density Residential, Moderate Density Residential, Density Residen	1	250	County Rural	Burel	No Issues identified	County Water and Sewer	City will support	6-15
Low Density Residential, Density Residential, Moderate Density Residential, Density Residential, Density Residential, Commercial Low Density Residential, Low Density Residential, Moderate Density Residential, Commercial Moderate Density Residential, Commercial Commercial Moderate Density Residential, Commercial Moderate Density Residential, Commercial Commercial Low Density Residential, Commercial Moderate Density Residential, Commercial Moderate Density Residential, Commercial Low Density Residential, Commercial Moderate Density Residential, Commercial Moderate Density Residential, Commercial Moderate Density Residential, Commercial Low Density Residential, Commercial Moderate Density Residential, Commercial Low Density Residential, Commercial Low Density Residential, Commercial Low Density Residential, Moderate Government Lae Low Density Residential, Moderate Government Lae Low Density Residential, Moderate Residential, Commercial Moderate Density Residential, Residential, Commercial Moderate Density Residential, Residential, Commercial Moderate Density Residential, Residential, Commercial Low Density Residential, Moderate Density Residential, Residential, Commercial Moderate Density Residential Mod	1	274	Low Density Residential, Medium Density Residential	Low Density Residential, Medium Density Residential	No Issues Identified	County Water and Sewer	No issues identified	6-10
Low Density Residential, Density Residential, Density Residential, Moderate Density Residential, Commercial Moderate Density Residential, Commercial Commercial Moderate Density Residential, Density Residential, Commercial Moderate Density Residential, Moderate Density Residential, Commercial Moderate Density Residential, Density Residential, Commercial Moderate Density Residential, Density Residential, Commercial Low Density Residential, Commercial Moderate Density Residential, Commercial Moderate Density Residential, Density Residential, Commercial Residential, Commercial Moderate Density Residential, Density Residential, Commercial Residential Re	1	468	Low Density Residential, Moderate Density Residential	Low Density Residential, Moderate Density Residential	No Issues reentified	County Water and Sewer	No issues identified	1 - 10 water, 10 - 20 sewer
Moderate Density Residential, Commercial Moderate Density Residential, Density Residential, Density Residential, Commercial, Major Employment Center, Office - Multi-Family, Government Use Government Use Government Use Commercial Moderate Density Residential, Density Residential, Commercial Moderate Density Residential, Density Residential, Density Residential, Commercial Moderate Density Residential, Density Residential, Density Residential, Commercial Re	1	808	Low Density Residential, Moderate Density Residential, Medium Density Residential, Commercial	Low Density Residential, Medium Density Sensity Residential, Medium Density Residential, Commercial	No Issues identified	County Water and Sewer	No Issues Identified	1 - 10 water, 10 - 20 sewer
Low Density Residential, Low Dansity Residential, Medium Density Medium Density Residential, Dersity Residential, Medium Density Medium Density Residential, Commercial, Major Context, Office - Multi-Family, Government Use Government Use Low Density Residential, Low Density Residential, Low Density Residential, Moderate Moderate Density Residential, Medium Density Residential, Residential, Commercial Commercial			Moderate Density Residential, Commercial	Moderate Density Residential, Commercial	No issues identified	County Water and Sower	Alligator Creek is an impaired water body requiling a basin management action plan.	1-10
Low Density Residential, Low Density Residential, Medium Density Residential, Density Residential, Density Residential, Commercial Commercial			Low Density Residential, Moderate Density Residential, Medium Density Residential, commercial, Major Employment Center, Office - Mulli-family, Government Use	Low Dansity Residential, Moderate Density Residential, Medium Density Residential, Commercial, Major Employment Center, Office - Multi- Family, Government Use	No Issues Identified	County Water and Sewer	No issues identified	unable to determine
		7518	Low Density Residential, Moderate Density Residential, Medium Density Residential, Commercial	Low Density Residential, Moderate Density Residential, Medium Density Residential, Commercial	No issues identified	County Water and Sewer	No issues identified	unable to determine

DEGETVED

MAR 1 4 2012

By

AN

CONTRACT NO. 2012 - 20 BCC APPROVED 03-13-20

MENDMENT NO. 1 TO THE AMENDED AND RESTATED
JOINT PLANNING AND INTERLOCAL SERVICE
BOUNDARY AGREEMENT BETWEEN THE CITY OF
VENICE AND SARASOTA COUNTY

This Amendment is made and entered into this 12th day of 14th, 2012, by and between the City of Venice, a municipal corporation organized and existing under the laws of the State of Florida (the "City") and Sarasota County, a charter county and political subdivision of the State of Florida (the "County").

WHEREAS, the City and County are the parties to a Joint Planning and Interlocal Service Boundary Agreement dated January 9, 2007, which was amended on November 12, 2008; and amended and restated on October 26, 2010 (the "JPA/ILSBA"); and

WHEREAS, the JPA/ILSBA identifies the Princeton Laurel Property (PID 0385-01-0001) as a Potential Annexation Area; and

WHEREAS, on February 22, 2011, the City annexed the Princeton Laurel Property (PID 0385-01-0001) into the corporate limits of the City of Venice, Florida by the adoption of Ordinance No. 2008-05; and

WHEREAS, in order to resolve a dispute regarding the property's eligibility for annexation, the parties wish to amend the JPA/ILSBA to provide that the provisions of Florida Statute 171.204 shall apply to annexation of the Princeton Laurel Property (PID 0385-01-0001); and

WHEREAS, the Princeton Laurel Property (PID 0385-01-0001) is compact and is "urban in character" as defined by 171.031(8) F.S. and its annexation by the City did not create an enclave as defined by 171.031(13) F.S. and is compliant with Chapter 171; and

WHEREAS, the parties wish to provide for annexation of the Princeton Laurel Property (PID 0385-01-0001) pursuant to the provisions of Florida Statute 171.204; and

WHEREAS, the parties also wish to amend the JPA/ILSBA to correct clerical errors in the numbering of certain paragraphs.

NOW, THEREFORE, in consideration of the mutual covenants contained within the JPA/ILSBA and this Amendment No. 1, the City and County agree as follows:

- 1. Paragraph 5 of the JPA/ILSBA is hereby amended to read as follows:
 - 5. Annexation of Lands Within the JPA. The City may annex lands within the JPA set forth in Exhibit A in accordance with this Agreement upon adoption of the comprehensive plan amendments required to implement this Agreement and upon the City's receipt of a petition for annexation from the persons who own the property proposed to be annexed and the property is contiguous, as defined in Chapter 171, Florida Statutes, to the municipal boundaries of the city.—and the area to be annexed is compact. In addition, the City agrees that it will not create new or expanded enclaves within potential annexation areas.
 - A. Annexation Pursuant to Part I of Chapter 171 F.S. The City may annex lands in Potential Annexation Areas pursuant to Part I of Chapter 171 F.S. provided that the area to be annexed is compact and that the annexation will not create new or expanded enclaves within Potential Annexation Areas.
 - B. Annexation Pursuant to Part II of Chapter 171 F.S. The Princeton Laurel

 Property (PID 0385-01-0001) was annexed by the City (Ordinance No. 2008-05)

 under Chapter 171, F.S., in accordance with this Agreement, the agreed upon stipulations and this amendment, and shall be deemed compliant with Part II of Chapter 171. F.S.

- Subparagraph 20.C. (which will be renumbered "21.C" in paragraph 5 of this amendment) of the JPA/ILSBA is hereby amended to read:
 - C. Compliance with Chapter 171, Part II, Florida Statutes. The Parcels Eligible for Annexation Pursuant to Part II of Chapter 171 F.S. The Parties agree that this Agreement also meets the requirements of Chapter 171, Part II, Florida Statutes. The Parties agree that pursuant to Section 171.204, Florida Statutes, the restrictions on the character of land that may be annexed pursuant to Chapter 171, Part I, Florida Statutes, shall not be restrictions on land that may be annexed in accordance with this Agreement provided that such land is contiguous, urban in character, and compact and otherwise meets the terms and conditions of this Agreement.
- 3. Paragraph "18. 19." (sic) at the bottom of page A-22 of the JPA/ILSBA shall be renumbered "18"; the second paragraph 20 on page A-23 of the JPA/ILSBA shall be renumbered "21; and paragraph 21 on page A-24 of the JPA/ILSBA shall be renumbered "22".
- Except as specifically amended by this Amendment No. 1, all other terms and conditions contained within the JPA/ILSBA shall remain in full force and effect.

IN WITNESS WHEREOF, the CITY OF VENICE, FLORIDA has caused this

Amendment No. 1 to the JPA/ILSBA to be executed by its Mayor and affixed its official seal,
attested by its Clerk, pursuant to the Authorization of the Venice City Council, and SARASOTA
COUNTY, FLORIDA has caused this Amendment to be executed by its Chair and affixed its
official seal, attested by its Clerk, pursuant to the authorization of the Board of County
Commissioners, on the day and year indicated above.

Board of County Commissioners Sarasota County, Florida By: Chair Christine Robinson Deputy Clerk Approved as to form and Execution **County Attorney City Council** City of Venice, Florida By: John Holic, Mayor Approved as to form and execution By: Robert C. Anderson, Attorney for the City of Venice

CONTRACT NO. 2012-435

BCC APPROVED 7-10-12



AMENDMENT NO. 2 TO THE AMENDED AND RESTATED
JOINT PLANNING AND INTERLOCAL SERVICE
BOUNDARY AGREEMENT BETWEEN THE CITY OF
VENICE AND SARASOTA COUNTY

WHEREAS, the City and County are the parties to a Joint Planning and Interlocal Service Boundary Agreement dated January 9, 2007 (the "Original JPA"), which was amended on November 12, 2008; amended and restated on October 26, 2010 and further amended on March 13, 2012 (collectively, the "JPA/ILSBA"); and

WHEREAS, paragraph 6.B.(12) of the Original JPA identified "Area 10-Venice Minerals Area" as being eligible for annexation by the City; and

WHEREAS, the Joint Planning Area map and Joint Planning Agreement Matrix, being, respectively, Exhibit A and Exhibit B-1 of the Original JPA, mislocated and misidentified Area 10, showing same to be located northerly of the intended location of Area 10; and

WHEREAS, on May 19, 2010, the owner of the property described on Exhibit "A" hereof (the "Ajax Property") hereof made an application to the City for annexation into the City of the Ajax Property; and

WHEREAS, the Ajax Property currently contains an asphalt plant and related production facilities; and

WHEREAS, the City had intended that the Ajax Property was to be included within Area 10 as the same should have been identified in the Original JPA; and

WHEREAS, the other properties originally intended to be included in Area 10 (collectively, the "Contiguous Properties") have previously been annexed into the City and they are contiguous to the east, south and west boundaries of the Ajax Property; and

WHEREAS, following the annexation by the City of the Contiguous Properties, the City's Comprehensive Plan was amended to create the Gene Green Sector allowing, *inter alia*, the use of properties for asphalt production, manufacturing, recycling and other components of asphalt production; and

WHEREAS, in order to allow for the consideration by the City of the annexation of the Ajax Property, the parties wish to amend the JPA/ILSBA to provide that the provisions of Florida Statute 171.204 shall apply to annexation of the Ajax Property.

Page 3 of 8, Res. No. 2012-09

NOW, THEREFORE, in consideration of the mutual covenants contained within the JPA/ILSBA and this Amendment No. 2, the City and County agree as follows:

- There shall be added to the JPA/ILSBA a sub-paragraph 6. B. (10) which shall read as follows:
 - (10) Area 19 -SJT-Venice Parcel. Production and manufacture of asphalt and related products; asphalt recycling and other components of asphalt production; temporary and permanent stockpiling of components of asphalt production; and stormwater management. The Future Land Use designation applied by the City shall be consistent with the allowable land uses for the Gene Green Planning Area (Area L) in the Venice Comprehensive Plan, to include: asphalt production, manufacturing, sorting, processing and loading, recycling and other components of asphalt production; temporary and permanent stockpiling; concrete/cement and products production and processing; water resource storage and production; stormwater management; native habitat preservation/mitigation; and accessory uses, including commercial office space not to exceed an FAR of 0.10. Development shall be served by City water and sewer.
- 2. Exhibit A of the JPA/ILSBA is hereby amended to add a new Area 19 (SJT-Venice Parcel) to the City of Venice Sarasota County Joint Planning Area.
- 3. Exhibit B of the JPA/ILSBA is hereby amended to add a new Area 19 (SJT-Venice Parcel) to the City of Venice Sarasota County Joint Planning Matrix .

IN WITNESS WHEREOF, the CITY OF VENICE, FLORIDA has caused this Amendment No. 2 to the JPA/ILSBA to be executed by its Mayor and affixed its official seal, attested by its Clerk, pursuant to the Authorization of the Venice City Council, and SARASOTA COUNTY, FLORIDA has caused this Amendment to be executed by its Chair and affixed its official seal, attested by its Clerk, pursuant to the authorization of the Board of County Commissioners, on the day and year indicated above.

Board of County Commissioners Sarasota County, Florida

By:

Approved as to form and Execution

County Attorney

Page 4 of 8, Res. No. 2012-09

* * *												10.
							Cit Cit By:	y Council y of Venic	ce, Florida	.46	c	
		Spri Stelzer,				-		May		yor John		
	Арр Ву:	Rober	H	erson, Atto	_	_						
0												
									Page 5 of 8	3, Res. No. 2	012-09	

EXHIBIT "A" DESCRIPTION OF SJT-VENICE PARCEL

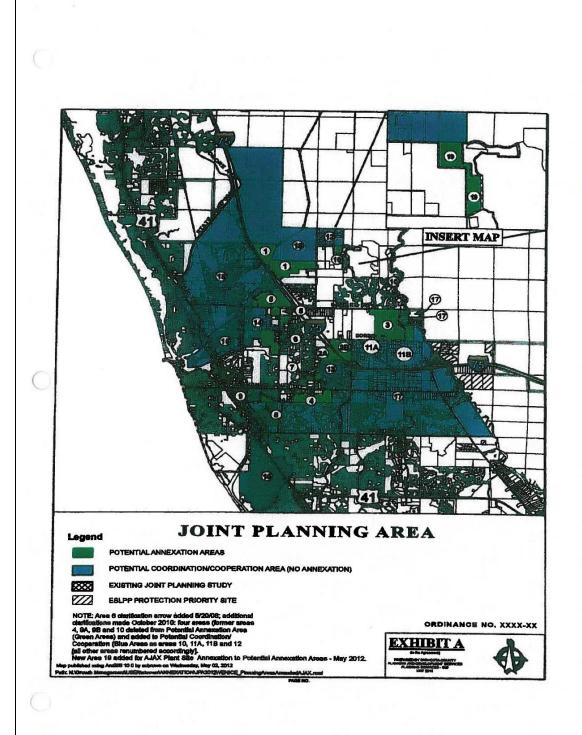
DESCRIPTION: OVERALL

A PARCEL OF LAND LYING IN SECTION 22, TOWNSHIP 38 SOUTH, RANGE 19 EAST SARASOTA COUNTY, FLORIDA, MORE PARTICULARITY DESCRIBED AS FOLLOWS:

POINT OF COMMENCEMENT, SOUTHWEST CORNER OF THE SOUTHEAST QUARTER OF THE SOUTHEAST QUARTER OF SECTION 22, TOWNSHIP 38 SOUTH, RANGE 19 EAST, THENCE N.01'04'13"W., ALONG THE WEST LINE OF THE SOUTHEAST QUARTER OF THE SOUTHEAST QUARTER OF SECTION 22 A DISTANCE OF 1398.48 FEET TO THE POINT OF BEGINNING; THENCE N.01'04'13"W., ALONG THE WEST LINE OF THE NORTHEAST QUARTER OF THE SOUTHEAST QUARTER OF SECTION 22 A DISTANCE OF 1278.44 FEET; THENCE N.01'04'13"W., ALONG THE WEST LINE OF THE SOUTHEAST QUARTER OF THE NORTHEAST QUARTER OF SECTION 22 A DISTANCE OF 1338.57 FEET; THENCE N. 89'24'53"W., ALONG THE SOUTH LINE OF THE NORTHWEST QUARTER OF THE NORTHEAST QUARTER OF SECTION 22 A DISTANCE OF 1327.78 FEET; THENCE N.00'44'08"W., ALONG THE WEST LINE OF THE NORTHWEST QUARTER OF THE NORTHEAST QUARTER OF SECTION 22 A DISTANCE OF 1309.28 FEET; THENCE S.89'22'29"E., A DISTANCE OF 1120.07 FEET; THENCE S.01'04'13"E., A DISTANCE OF 1108.61 FEET; THENCE S.89'24'53"E., A DISTANCE OF 400.17 FEET; THENCE S.01'04'13"E., A DISTANCE OF 650.27 FEET; THENCE S.89'24'53"E., A DISTANCE OF 500.21 FEET; THENCE S.01'04'13"E., A DISTANCE OF 1765.76 FEET; THENCE S.59'15'45"W., A DISTANCE OF 771.08 FEET, THENCE N.89'29'19W. A DISTANCE OF 30.01 FEET TO THE POINT OF BEGINNING.

PARCEL CONTAINS 3,023,111 SQUARE FEET OR 69.40 ACRES, MORE OR LESS.

Page 6 of 8, Res. No. 2012-09



Page 7 of 8, Res. No. 2012-09

N/A within this JPA City Weser and Sewer City Water and Sewer City Water and Sewer City Water and Sewer Mater and Somer No Issues identified City of Venice – Serasota County Joint Planning Agreement Matrix echibit B 3.5 d.u./ac. 5 d.u./ac. M Existing County Puture Lond Use A SECTION ASSESSMENT OF THE PERSON ASSESSMENT Approx. R N M (Aubum Road)

Page 8 of 8, Res. No. 2012-09

CONTRACT NO. 2019-016 AMENDMENT NO. 3 TO THE AMENDED AND REGARRAVED 101918 JOINT PLANNING AND INTERLOCAL SERVICE BOUNDARY AGREEMENT BETWEEN THE CITY OF VENICE AND SARASOTA COUNTY

between the City of Venice, a municipal corporation organized and existing under the laws of the State of Florida (the "City") and Sarasota County, a charter county and political subdivision of the State of Florida (the "County").

WHEREAS, the City and County are the parties to a Joint Planning and Interlocal Service Boundary Agreement dated January 9, 2007 (the "Original JPA"), which was amended on November 12, 2008, amended and restated on October 26, 2010 and further amended on March 13, 2012 and July 10, 2012 (collectively, the "JPA/ILSBA"); and

WHEREAS, paragraph 6.B.(1) of the JPA/ILSBA identifies "Area 1-Rustic Road Neighborhood" as being eligible for annexation by the City; and

WHEREAS, on April 20, 2018, the City received a request to amend the JPA/ILSBA to add Sarasota County Parcel ID Nos. 0364-10-0001 and 0377-02-0001, as described in Exhibit "C" hereof (the "Hurt properties"), to a Potential Annexation Area; and

WHEREAS, Sarasota County Parcel ID No. 0377-02-0002 owned by the Florida Department of Transportation (FDOT), as described in Exhibit "C" hereof (the "FDOT property"), would be the only remaining parcel of land in this area not within the boundaries of the City or within a Potential Annexation Area; and

WHEREAS, in order to allow for the consideration by the City of the annexation of the Hurt properties and the FDOT property, the parties wish to amend the JPA/ILSBA to add Sarasota County Parcel ID Nos. 0377-02-0002, 0364-10-0001, and 0377-02-0001, comprising approximately 218.42± acres of land, to the Potential Annexation Area identified as "Area 1-Rustic Road Neighborhood."

NOW, THEREFORE, in consideration of the mutual covenants contained within the JPA/ILSBA and this Amendment No. 3, the City and County agree as follows:

- 1. Subparagraph 6.B.(1) is hereby amended to read as follows:
 - (1) Area 1 Rustic Road Neighborhood: The land use adopted in the Venice Comprehensive Plan for Subarea 1 (area abutting I-75 and extending approximately 0.73 mile northward and approximately 0.60 mile eastward of the intersection of I-75 and Cow Pen Slough, and the 218.46+/- acres of property north of the Triple Diamond Commerce Park (comprised of Parcel Nos. 0377-02-0002, 0364-10-0001, and 0377-02-0001 is 5 to 9 units per acre, calculated on a gross area basis. The land use adopted for Subarea 2 (area abutting Knights Trail Road and extending approximately 0.75 mile westward of Knights

Trail Road) is up to 5 units per acre. Up to 50% of the acreage in Area 1 will be allowable for nonresidential (retail, office space, industrial and manufacturing) uses. The total square footage of non-residential uses allowed in this area shall not exceed a floor area ratio (FAR) of 2.0. Development shall be served by City water and sewer. Given environmental corridors along the creeks on properties 0364-10-0001 and 0377-02-0001, the parties agree to apply section 10.L. relating to establishing and maintaining wildlife corridors during processes outlined in this Joint Planning Agreement. An environmental/habitat assessment will be required at the time of rezone or development approval stage to identify appropriate habitat protection. The Party with jurisdiction over the development application will require transportation improvements to the intersection of Knights Trail and Rustic Lane to meet County standards and to be provided by the developer. For future expansion of Knights Trail Road, the Party with jurisdiction over the development application will require the reservation of necessary Right-of-Way (ROW) consistent with County roadway standards for a four-lane roadway.

- Exhibit A of the JPA/ILSBA ("Joint Planning Area") is hereby amended to add the Hurt properties and FDOT property to Area 1-Rustic Road Neighborhood, as depicted on the attached Exhibit "A." All other portions of Exhibit A remain unchanged.
- Exhibit B of the JPA/ILSBA ("Joint Planning Agreement Matrix") is hereby amended to revise Area 1-Rustic Road Neighborhood in relation to the addition of the Hurt Properties and FDOT property, as depicted on the attached Exhibit "B". All other sections of the Joint Planning Agreement Matrix remain unchanged.

IN WITNESS WHEREOF, the CITY OF VENICE, FLORIDA has cause this Amendment No. 3 to the JPA/ILSBA to be executed by its Mayor and affixed its official seal, attested by its Clerk, pursuant to the Authorization of the Venice City Council, and SARASOTA COUNTY, FLORIDA has caused this Amendment to be executed by its Chair and affixed its official seal, attested by its Clerk, pursuant to the authorization of the Board of County Commissioners, on the day and year indicated above.

Board of County Commissioners Sarasota

County, Florida

By:

Deputy Clerk

Approved as to Form and Execution

By: St. S. S. Sounty Attorney	City Council
ATTEST:	By: Mayor
Lori Stelzer, City Clerk Approved as to Form and Execution	
By: Kelly Fernandez, Attorney	

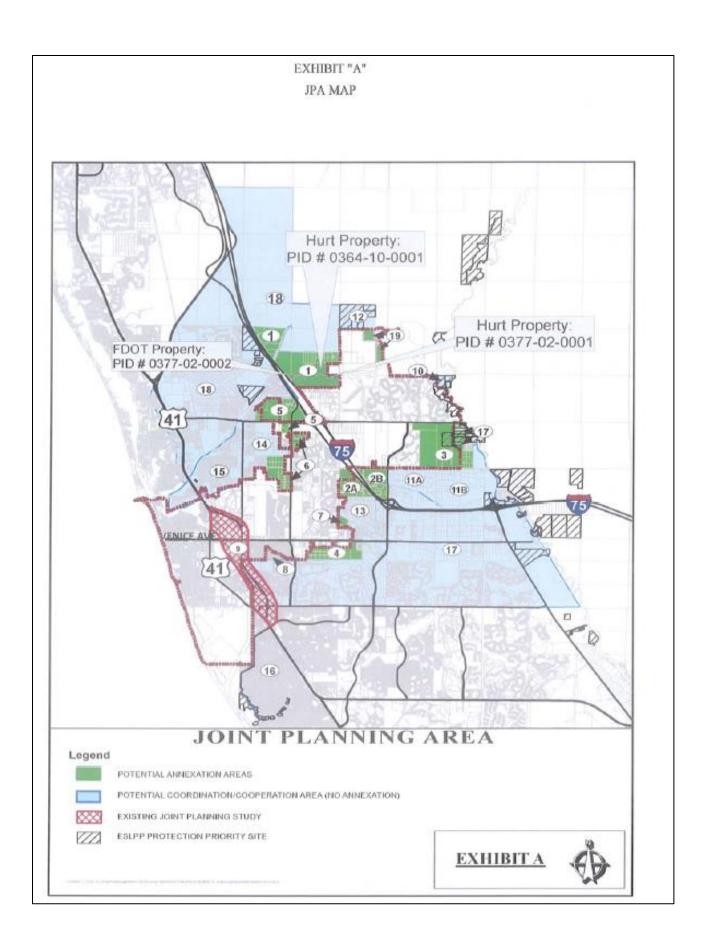


EXHIBIT "B" JPA MATRIX

Location	Acreage	Existing County Future Land Use	Land Uses to be Determined by the City of Venice	Transportation	Water/Sewer	Environmental	Timing of Infrastructure Availability (years)
#1(Rustic Road)	489 <u>708</u>	County Semi Rural <u>Rural</u>	Subarea 1: 5 to 9 du/ac. Subarea 2: 2 to 5 du/ac.	Intersection Improvements on Knights Trail_ Reserve ROW for future expansion of Knights Trail Road consistent with County standards for 4- lane roadways.	City Water & Sewer	No Issues Identified See Section 6.8.(1)	6 <u>1</u> -15

EXHIBIT "C"

DESCRIPTION OF HURT PROPERTIES DESCRIPTION OF FDOT PROPERTY

DESCRIPTION - HURT PROPERTIES:

DESCRIPTION (O.R.I. 2001181531):

- (A) The SW 1/4 of the SE 1/4 of Section 21, Township 38 South, Range 19 Fast;
- (B) The S 1/2 of the SE 1/4 of the SW 1/4 of Section 21, Township 38 South, Range 19 East,

TOGETHER WITH a perpetual non-exclusive access easement for ingress and egress and for drainage and utilities over the East 30 feet of the N 3/4 of the E 1/2 of the SW 1/4 and over the South 30 feet of the E 1/2 of the NW 1/4 and over the South 30 feet of the NE 1/4 of said Section 21, Township 38 South, Range 19 East. ALSO TOGETHER WITH a non-exclusive perpetual easement for public access, drainage and utilities over and across those certain easements described in Official Records Book 1317, Pages 931 and 932, of said Records.

(C) The NW 1/4 of the NE 1/4 and the N 1/2 of the NW 1/4 of Section 28, Township 38 South, Range 19 East, Less I-75 right-of-way described as.

BEGIN on the West line of said Section 28, at a point South 0%%d09'22" East 598.21 feet from the NW corner thereof, thence run South 39%%d47'50" East 607.25 feet, to the beginning of a curve concave to the South-westerly, having a radius of 23,036.31 feet, thence run Southeasterly along said curve 358.40 feet, through a central angle of 0%%d53'29" to the end of said curve, thence North 89%%d45'25" West 617.96 feet to the West line of said Section 28, thence North 0%%d09'22" East 741.04 feet along said West line to the POINT OF BEGINNING.

(D) The NE 1/4 of the NE 1/4 of Section 28, Township 38 South, Range 19 East, LESS the South 60 feet (except for the East 30 feet of said South 60 feet)thereof LESS portion thereof taken by Sarasota County in Eminent Domain (Case No. 88-5219-CA-01, Parcel 04-HR) described as: (Fee Simple)

Commence at the Northeast corner of Section 28, Township 38 South, Range 19 East, Sarasota County, Florida, which is certified to the Florida Department of Natural Resources by Corner Record Document No. 18855; thence run S 89%%d45'40" W along the North line of said Section 28 for a distance of 30 feet to the POINT OF BEGINNING; thence run S 0%%d03'02" W along a line 40.00 feet West of and parallel with the East line of said Section 28 for a distance of 1323.66 feet; thence run N 89%%d20'04" E along the South line of the properties described in O.R.B. 1872, Page 2609 of the Public Records of Sarasota County, Florida, for a distance of 10.00 feet; thence run N 00%%d03'02" E for a distance of 1323.58 feet to the POINT OF BEGINNING, containing 13,236.15 square feet, more or less.

(Perpetual Drainage Fasement)

That part of O.R.B. 1350, page 1589 of the Public Records of Sarasota County, Florida, described as follows: Commence at the Northeast corner of Section 28, Township 38 South, Range 19 East, Sarasota County, Florida, which is certified to the Florida Department of Natural Resources by Corner Record Document No. 18855; thence run South 00%%d03'02" West along the East line of said Section 28 for a distance of 475.41 feet; thence run North 89%%d56'58" West for a distance of 40.00 feet to the POINT OF BEGINNING; thence continue North 89%%d56'58" West for a distance of 95.00 feet; thence to South 00%%d03'02" West for a distance of 193.00 feet; thence run South 89%%d56'58" East for a distance of 95.00 feet; thence run North 00%%d03'02" East along a line 40.00 feet West of and parallel with said Section line for a distance of 193.00 feet to the POINT OF BEGINNING, containing 18,335.00 square feet, more or less

(E) Begin at the Northeast corner of S 1/2 of N 1/2 of Section 28, Township 38 South, Range 19 East, for Point of Beginning. Thence North 89%%d31'23" W along N line of said tract, 4731.59' to Easterly right-of- way of I-75; thence southeasterly along said right-of-way, 24.79'; thence S 89%%d45'49" E, 720.04'; thence S 89%%d45'59", E, 1327.01' to the Point of Beginning, being 1.06 acres, subject to road right-of-way along Easterly side.
DESCRIPTION - FDOT PROPERTY:
That portion of the northwest 1/4 of Section 28, Township South, Range 19 East, Sarasota County, Florida.
Being described as follows:
BEGIN at the northwest corner of said Section 28; thence along the north line of said Section 28, South 89°35'24" East a distance of 435.46 feet; thence South 00°21'45" West a distance of 268.79 feet; thence South 52°35'21" West a distance of 533.67 feet to the west line of said Section 28; thence along said west line North 00°56'50" West a distance of 596.20 feet to the POINT OF BEGINNING.
Containing 4.281 acres.

CONTRACT NO. 2020-489

BCC APPROVED 8/26/2020

AMENDMENT NO. 4 TO THE AMENDED AND RESTATED JOINT PLANNING AND INTERLOCAL SERVICE BOUNDARY AGREEMENT BETWEEN THE CITY OF VENICE AND SARASOTA COUNTY

This Amendment is made and entered into this day of August, 2020, by and between the City of Venice, a municipal corporation organized and existing under the laws of the State of Florida (the "City") and Sarasota County, a charter county and political subdivision of the State of Florida (the "County").

WHEREAS, the City and County are the parties to a Joint Planning and Interlocal Service Boundary Agreement dated January 9, 2007 (the "Original JPA"), which was amended on November 12, 2008, amended and restated on October 26, 2010 and further amended on March 13, 2012, July 10, 2012, and May 22, 2018 (collectively, the "JPA/ILSBA"); and

WHEREAS, the City received a request to amend the JPA/ILSBA to allow professional, and institutional uses on certain parcels within Area 6; and

WHEREAS, the development of a hospital adjacent to Area 6 is changing the development patterns within the entire portion of Area 6 east of Pinebrook Road; and

WHEREAS, allowing certain non-residential uses and an increased density east of Pinebrook Road in Area 6 will promote a more logical and efficient growth of the area.

NOW, THEREFORE, in consideration of the mutual covenants contained within the JPA/ILSBA and this Amendment No. 4, the City and County agree as follows:

1. Subparagraph 6.B. (7) is hereby amended to read as follows:

Area 6 – Pinebrook Road Neighborhood: The land use adopted in the Venice Comprehensive Plan-for this Area is a maximum of 3 units per acre for all properties West of Pinebrook Road and 13 units per acre for all properties East of Pinebrook Road, calculated on a gross acreage basis. Nonresidential uses shall not be permitted in this Area, except Institutional-Professional uses are permitted for all properties East of Pinebrook Road. The square footage of any such Institutional-Professional uses shall not exceed a FAR of 0.5. Development shall be served by City water and sewer. The Party having jurisdiction over the development application shall require dedication of right of way for the future four-laning of Pinebrook Road if the City and County agree that such an improvement is necessary. The improvement shall be constructed, with appropriate contributions from the developer, consistent with the standards in the County land development regulations.

Page 3 of 5, Res. No. 2020-15

Exhibit B of the JPA/ILSBA ("City of Venice - Sarasota County Joint Planning Agreement Matrix") is hereby amended to read as follows:

		POTENT	TIAL ANNEXATION ARE	AS (GREEN AREAS ON I	XHIBIT A)		
Location	Acreage	Existing County Future Land Use	Maximum Allowable Density per City of Venice Comprehensive Plan	Transportation	Water and Sewer	Environmental	Timing of Infrastructure Availability (Years)
6 (Pinebrook Road Area)	232	County Moderate Density Residential	3 DU/Acre West of Pinebrook Road, Properties East of Pinebrook Road: 13 DU/Acre or Institutional- Professional Land Uses are permitted at a maximum of 0.50 FAR.	ROW for future four- laning of Pinebrook. Note: FCT environmental and funding issues with going in after-the-fact and running road further south. However, there is not a need for improvement given current traffic volumes.	City Water and Sewer	No Issues Identified	1-15

IN WITNESS WHEREOF, the CITY OF VENICE, FLORIDA has caused this Amendment No. 4 to the JPA/ILSBA to be executed by its Mayor and affixed its official seal, attested by its Clerk, pursuant to the Authorization of the Venice City Council, and SARASOTA COUNTY, FLORIDA has caused this Amendment to be executed by its Chair and affixed its official seal, attested by its Clerk, pursuant to the authorization of the Board of County Commissioners, on the day and year indicated above.

> Board of County Commissioners Sarasota County, Florida,

Deputy Clerk

Approved as to Form and Execution

City Council City of Venice, Florida Ву: ATTEST: Approved as to Form and Execution Kelly Fernandez, Attorney

CONTRACT NO. 2020-490

BCC APPROVED 8/26/2020

AMENDMENT NO. 5 TO THE AMENDED AND RESTATED JOINT PLANNING AND INTERLOCAL SERVICE BOUNDARY AGREEMENT BETWEEN THE CITY OF VENICE AND SARASOTA COUNTY

This Amendment is made and entered into this 18th day of 1000 m 2020, by and between the City of Venice, a municipal corporation organized and existing under the laws of the State of Florida (the "City") and Sarasota County, a charter county and political subdivision of the State of Florida (the "County").

WHEREAS, the City and County are the parties to a Joint Planning and Interlocal Service Boundary Agreement dated January 9, 2007 (the "Original JPA"), which was amended on November 12, 2008, amended and restated on October 26, 2010 and further amended on March 13, 2012, July 10, 2012, and May 22, 2018 (collectively, the "JPA/ILSBA"); and

WHEREAS, the City and County have agreed to amend the JPA/ILSBA to remove the three Sub-Areas and the percentages of residential and non-residential development that could be permitted in each Sub-Area, and to remove the Connector Road that has been identified within Area 5; and

WHEREAS, the development of a hospital adjacent to Area 5 is changing the development patterns within the entire portion of Area 5 on Laurel Road; and

WHEREAS, allowing certain non-residential uses and an increased density in Area 5 will promote a more logical and efficient growth of the area.

NOW, THEREFORE, in consideration of the mutual covenants contained within the JPA/ILSBA and this Amendment No. 5, the City and County agree as follows:

Subparagraph 6.B. (6) is hereby amended to read as follows:

Area 5 – Laurel Road Mixed Use Neighborhood: As a gateway into central and southern Sarasota County, this area shall be a transitional zone consisting of a mix of land uses that are supportive of medical and professional-related uses, and residential uses that are well linked internally. Non-residential development in this Area shall consist of Office/Professional and Institutional uses, and commercial uses. The square footage of non-residential uses allowed shall not exceed a 2.0 FAR. Residential land uses for this area shall not exceed a maximum of 13 units per acre calculated on a gross acreage basis. The land use adopted in the Venice Comprehensive Plan for this area is a maximum of 8 units per acre, calculated on a gross acreage basis. For Subarea 1 (north of the proposed connection between Laurel Road and the proposed Honore Avenue extension), up to 33% nonresidential acreage shall be allowed. For Subarea 2 (south of the proposed connection between Laurel Road and the proposed Honore Avenue extension), up to 50% nonresidential acreage shall be allowed. Dor Subarea 3 (south of Laurel Road), up to 100% nonresidential acreage is allowed. The square footage of nonresidential uses allowed for each subarea shall not exceed a 2.0 FAR. Development shall be served by County water and sewer.

For properties located north of Laurel Road, in order to minimize impacts to adjacent residential development to the north and west, the following landscape buffers and minimum building setbacks shall be provided. Along the north boundary, a 15-foot wide landscape buffer containing 2 large, 4 medium/small trees and 25 shrubs per 100 lineal feet of buffer. Along Kings Way Drive, a 10-foot wide landscape buffer containing 2 large and 2 medium/small trees per 100 lineal feet of buffer. Large trees shall be a minimum of 10-feet in height with a 4-foot spread and 2-inch caliper trunk at time of planting, and medium/small trees shall be a minimum of 8-feet in height with a 3-foot spread and 1.5 inch caliper trunk at time of planting. Shrubs shall be a minimum of 20-inches in height at time of planting and shall be a species that reaches a minimum height of 24-inches within 12 months. Buildings of more than 1-story shall be set back a minimum of 35-feet from the north boundary and Kings Way Drive. If a single-family subdivision is constructed without an adjoining frontage or access road, the Kings Way Drive buffer shall expand to 15-feet and include a subdivision wall constructed of masonry or other similar hard surface with a decorative finish such as stucco. The wall shall be a minimum of 5-feet and a maximum of 6-feet in height with an additional 18-inches permitted for architectural elements such as finials. The wall shall be set back from the street a minimum of 10-feet and all required landscaping located on the street side of the wall.

Internal capture, east/west connectivity within the Area, and the limitation of access points onto Laurel Road and Honore Avenue shall be the focus of transportation improvements, and will require close coordination between both parties, as well as with the Florida Department of Transportation.

 Exhibit B of the JPA/ILSBA ("City of Venice - Sarasota County Joint Planning Agreement Matrix") is hereby amended to read as follows:

Location	Approx. Acreage	Existing County Future Land Use	Maximum Allowable Density per City of Venice	Transportation	Water & Sewer	Environmental	Timing of Infrastruture Availability (Years)
#5 Laurel Road Mixed Use	296	County Moderate Density Residential, Medium Density Residential, and Office/Multi-Family Residential	8 <u>13</u> du /ac.	Maintain Consistency with Pinebrock/Honore Road extension. Ensure internal capture and interconnectivity between County and City approved developments. Limit road cuts onto Laurel Road and Honore Avenue per County and FDOT access standards.	County Water & Sewer	No issues Identified	1-15

 The Laurel Road Mixed Use Neighborhood Area Map is hereby amended to remove Subareas 1, 2, and 3 as follows:



In Witness Whereof, the County of Sarasota, Florida has caused this Amendment No. 5 to the JPA/ILSBA to be executed by its Commission Chair and affixed its official seal, attested by its Clerk, pursuant to Authorization of by the Sarasota Board of County Commissioners, and the City of Venice, Florida has caused this Amendment to be executed by its Mayor and affixed its official seal, attested by its Clerk, pursuant to authorization by the Venice City Council, on the day and year indicated above.

> City Council City of Venice, Florida

Mayor

Pori Stelser

Approved as to Form and Execution By: City Atterney ATTEST: Parada Wate	Board of County Commissioners Sarasota County, Florida, By Chair
Approved as to Form and Execution By: County Attorney	

Capital Improvement Schedule

The Capital Improvement Schedule (CIS) is the implementing portion of the City's Capital Improvements Plan. Below is the adopted CIS for the 2025-2029 planning period.

City of Venice Comprehensive Plan Five Year Capital Improvement Schedule (CIS) Fiscal Years 2025 – 2029

Introduction and Overview of the CIS:

The five-year schedule of capital improvements is required by F.S. 163.3177(3)(b) and contains those major capital projects identified to achieve or maintain adopted levels of service for those public facilities identified in Strategy IN 1.3.1 – Level of Service located in the Infrastructure Element of the Comprehensive Plan. Most of the projects contained within Tables 1-9 are City of Venice funded projects. All identified projects are ranked by the City of Venice (by facility type), to clarify the order/priority of identified projects. The Tables included in the CIS describe capital projects for specific public facilities:

Table 1 Potable Water/Sanitary Sewer: Water Production

Table 2 Potable Water/Sanitary Sewer: Water Distribution & Sewer Collection Systems

Table 3 Potable Water/Sanitary Sewer: Water Reclamation Facility & Lift Stations

Table 4: Functional Open Space (Parks)

Table 5: Solid Waste

Table 6: Stormwater

Table 7A: Transportation - Roadway Improvements

Table 7B: Transportation - Bicycle/Pedestrian/Transit Improvements

Table 8: Other Capital Projects

Table 9: Long Range Capital Projects FY 2030 – FY 2034 - This Table of the CIS is a long-range schedule of capital projects for the following public facilities: Transportation (Roads) and Potable Water. This schedule is intended to provide a long term (additional five years) guidance for the identification of longer-term projects that are identified as needed for the 10 year planning horizon (FY 2034).

In addition, the City of Venice also hereby incorporates by reference projects of outside agencies that directly or indirectly expand the capacity of infrastructure and facilities within the City. These agencies include, but are not limited to, Sarasota County, the Sarasota County School Board (school projects) and projects included in the Metropolitan Planning Organization's 5 year Transportation Improvement Plan (TIP) and the Long Range Transportation Plan (LRTP). Additionally, the City of Venice also incorporates by reference the City of Venice Joint Automated Capital Improvement Program (JACIP) for the identification and prioritization of aviation /airport projects.

COMPREHENSIVE PLAN: CAPITAL IMPROVEMENT SCHEDULE FISCAL YEARS 2025 - 2029 Potable Water/Sanitary Sewer Table 1: Water Production Fiscal Year Project Fiscal year Fiscal Year Fiscal Year Fiscal Year Five Year **Project Name Project Description Funding Source** 2025 Ranking 2026 2027 2028 2029 Total WTP 2nd Stage Addition of 2nd stage SRF, PCF, S and 1 \$4,500,000 \$4,500,000 Membrane membrane RO skid Operating Revenue Onsite Emergency Install emergency generators 2 Operating Revenue \$130,000 \$130,000 \$260,000 Generators at Wells at appropriate well locations Water Treatment Plant Moving water treatment Relocation (Master Plan **Operating Revenue** \$2,000,000 \$2,000,000 3 plant to new location Feasibility Study) **RO Membrane** Replace 4 membranes at the 4 Operating Revenue \$1,500,000 \$1,500,000 Replacement RO plant Replace components 5 WTP Improvements Operating Revenue \$500,000 \$500,000 \$500,000 \$500,000 \$500,000 \$2,500,000 throughout facility Potable Water Security Assess and improvement 6 Operating Revenue \$100,000 \$100,000 Improvements security to campus and wells Potable Water/Sanitary Sewer Table 1 Totals: \$6,730,000 \$630,000 \$2,500,000 \$500,000 \$500,000 \$10,860,000

Notes: SRF - State Revolving Fund; PCF - Plant Capacity Fees; S - State Grant

COMPREHENSIVE PLAN: CAPITAL IMPROVEMENT SCHEDULE FISCAL YEARS 2025 - 2029 Potable Water/Sanitary Sewer Table 2: Water Distribution & Sewer Collection Systems Project Fiscal year Fiscal Year Fiscal Year Fiscal Year Fiscal Year Five Year **Project Name Project Description Funding Source** Ranking 2025 2026 2027 2028 2029 Total Increase capacity by upsizing \$2,200,000 1 Knights Trail Force Main Operating Revenue \$2,200,000 existing wastewater pipes Water Main Relocate water mains and SRF, PCF, S and 2 \$2,000,000 \$2,000,000 \$2,000,000 \$6,000,000 Replacement Program associated appurtenances Operating Revenue **Bay Indies Utilities** PCF and Operating Relocate gravity collection 3 \$5,000,000 \$5,000,000 \$5,000,000 \$5,000,000 \$20,000,000 Relocation mains and water mains Revenue Replace components and Collection System 4 perform inflow and Operating Revenue \$750,000 \$750,000 \$750,000 \$750,000 \$750,000 \$3,750,000 Improvements infiltration improvements Water Service Line Replace old potable water Utility Reserves & 5 \$500,000 \$500,000 \$500,000 \$500,000 \$500,000 \$2,500,000 Operating Revenue Replacement service lines Replace potable and Distribution System 6 reclaimed water valves and \$500,000 \$500,000 \$500,000 Operating Revenue \$500,000 \$500,000 \$2,500,000 Improvements hydrants Nokomis Groves Force Increase capacity by upsizing 7 Operating Revenue \$1,800,000 \$1,800,000 Main (FY24 Funding) existing wastewater pipes Force Main Upsizing existing wastewater 8 Operating Revenue \$500,000 \$500,000 \$500,000 \$500,000 \$500,000 \$2,500,000 Improvements force mains Replace and refresh existing Meter Change Out 9 Operating Revenue \$150,000 \$150,000 \$150,000 \$150,000 \$150,000 \$750,000 Program water meter inventory East Gate Utilities Replace old water main and SRF and PCF 10 \$3,000,000 \$3,000,000 Relocation - Ph 3 collection system piping Technical Unit Construct a new wastewater 11 Equipment Operating Revenue \$25,000 \$25,000 \$25,000 \$25,000 \$25,000 \$125,000 force main across the ICW Improvements \$7,425,000 Potable Water/Sanitary Sewer Table 2 Totals: \$13,425,000 \$12,425,000 \$9,425,000 \$2,425,000 \$45,125,000

Notes: SRF - State Revolving Fund; PCF - Plant Capacity Fees; S - State Grant

COMPREHENSIVE PLAN: CAPITAL IMPROVEMENT SCHEDULE FISCAL YEARS 2025 - 2029 Potable Water/Sanitary Sewer Table 3: Water Reclamation Facility & Lift Stations **Fiscal Year** Project **Fiscal Year** Fiscal Year Fiscal Year Five Year Fiscal year **Project Name Project Description Funding Source** Ranking 2025 2026 2027 2028 2029 Total SRF, PCF, SC and Construction of an 1 **Equalization Tank** Operating Revenue \$6,000,000 \$6,000,000 equalization tank Funds Lift Station Rehab Rehabilitation, repair and 2 Operating Revenue \$500,000 \$500,000 \$500,000 \$500,000 \$2,000,000 Program updating of components Replace worn out and/or Lift Station Replacement 3 Operating Revenue \$100,000 \$100,000 \$100,000 \$100,000 \$100,000 \$500,000 Pumps defective pumps WRF Energy Construction of a floating Operating Revenue 4 Conservation and \$0 TBD photovoltaic system and SC Efficiency Reclaimed Water Dist. 5 System expansion Operating Revenue \$1,000,000 \$1,000,000 \$1,000,000 \$1,000,000 \$1,000,000 \$5,000,000 System Expansion Replace components SC and Operating 6 WRF Improvements \$500,000 \$500,000 \$500,000 \$500,000 \$500,000 \$2,500,000 throughout the facility Revenue Onsite Emergency Install emergency generators 7 Generators at Lift Operating Revenue \$50,000 \$50,000 at appropriate lift stations Stations Install liner in the reject Operating Revenue 8 Reject Pond Liner \$800,000 \$800,000 bnog and SC Nokomis Groves Lift Installation of additional lift 9 Operating Revenue \$2,100,000 \$2,100,000 Station (FY24 Funding) station Conversion of existing Reclaimed Water 10 potable ground storage tank Operating Revenue \$600,000 \$600,000 Storage Tank to reclaimed water Potable Water/Sanitary Sewer Table 3 Totals: \$11,150,000 \$2,100,000 \$2,100,000 \$2,100,000 \$2,100,000 \$19,550,000

Notes: SRF - State Revolving Fund; PCF - Plant Capacity Fees; SC - Sarasota County

COMPREHENSIVE PLAN: CAPITAL IMPROVEMENT SCHEDULE FISCAL YEARS 2025 - 2029 Potable Water/Sanitary Sewer Table 3: Water Reclamation Facility & Lift Stations Project Fiscal year Fiscal Year Fiscal Year **Fiscal Year** Fiscal Year Five Year **Project Name** Project Description **Funding Source** 2025 2027 2028 2029 Ranking 2026 Total SRF. PCF. SC and Construction of an 1 **Equalization Tank** Operating Revenue \$6,000,000 \$6,000,000 equalization tank Funds Rehabilitation, repair and Lift Station Rehab 2 Operating Revenue \$500,000 \$500,000 \$500,000 \$500,000 \$2,000,000 Program updating of components Lift Station Replacement Replace worn out and/or 3 Operating Revenue \$100,000 \$100,000 \$100,000 \$100,000 \$100,000 \$500,000 **Pumps** defective pumps WRF Energy Construction of a floating Operating Revenue 4 Conservation and TBD \$0 photovoltaic system and SC Efficiency Reclaimed Water Dist. 5 System expansion Operating Revenue \$1,000,000 \$1,000,000 \$1,000,000 \$1,000,000 \$1,000,000 \$5,000,000 System Expansion Replace components SC and Operating 6 WRF Improvements \$500,000 \$500,000 \$500,000 \$500,000 \$500,000 \$2,500,000 throughout the facility Revenue Onsite Emergency Install emergency generators 7 Generators at Lift Operating Revenue \$50,000 \$50,000 at appropriate lift stations Stations Install liner in the reject Operating Revenue 8 Reject Pond Liner \$800,000 \$800,000 and SC pond Nokomis Groves Lift Installation of additional lift 9 Operating Revenue \$2,100,000 \$2,100,000 Station (FY24 Funding) station Conversion of existing Reclaimed Water 10 potable ground storage tank \$600,000 \$600,000 Operating Revenue Storage Tank to reclaimed water Potable Water/Sanitary Sewer Table 3 Totals: \$11,150,000 \$2,100,000 \$2,100,000 \$2,100,000 \$2,100,000 \$19,550,000

Notes: SRF - State Revolving Fund; PCF - Plant Capacity Fees; SC - Sarasota County

			Table 6: Storr	nwater					
Project Ranking	Project Ranking	Project Description	Funding Source	Fiscal Year 2025	Fiscal year 2026	Fiscal Year 2027	Fiscal Year 2028	Fiscal Year 2029	Five Year Total
1	Tarpon Center Upgrades	Stormwater Water Quality Improvements for the larger project	Stormwater Fees	\$100,000					\$100,000
2	Deertown Gully Water Quality Improvements	Stormwater Upgrades and Water Quality Improvements	Stormwater Fees	\$200,000					\$200,000
3	Curry Creek WQ Upgrades and Channel Restoration	Stormwater Upgrades and Water Quality Improvements	Stormwater Fees	\$300,000					\$300,000
4	Ridgwood Ditch Upgrades	Stormwater Upgrades and Water Quality Improvements	Stormwater Fees	\$500,000					
5	Park Blvd. & Granada Ave. Water Quality Upgrades	Stormwater Upgrades and Water Quality Improvements	Stormwater Fees	\$150,000					\$150,000
6	Hatchett Creek WQ Upgrades and Channel Restoration	Stormwater Upgrades and Water Quality Improvements	Stormwater Fees		\$300,000				\$300,000
7	Osprey Ditch Water Quality and Stormwater Improvements	Stormwater Upgrades and Water Quality Improvements	Stormwater Fees	\$100,000	\$650,000				\$750,000
8	Seaboard Area - ICW Outfalls	Stormwater Upgrades and Water Quality Improvements	Stormwater Fees		\$200,000		\$300,000		\$500,000
9	Church St. Flood Improvements & Water Quality	Stormwater Upgrades and Water Quality Improvements	Stormwater Fees				\$150,000		\$150,000
10	Golf Dr. Stormwater Improvements	Stormwater Upgrades and Water Quality Improvements	Stormwater Fees		\$150,000	\$300,000			\$450,000
11	Nolen Green Water Quality Projects	Stormwater Upgrades and Water Quality Improvements	Stormwater Fees		\$30,000				\$30,000
12	Parkside & Parkdale Dr. WQ and Stormwater Improvements	Stormwater Upgrades and Water Quality Improvements	Stormwater Fees			\$50,000	\$300,000		\$350,000

	COMPREHENSIVE PLAN: CAPITAL IMPROVEMENT SCHEDULE FISCAL YEARS 2025 - 2029										
	Table 6: Stormwater, continued										
Project Ranking	Project Ranking	Project Description	Funding Source	Fiscal Year 2025	Fiscal year 2026	Fiscal Year 2027	Fiscal Year 2028	Fiscal Year 2029	Five Year Total		
13	Airport Ave. Drainage and Water Quality Upgrades	Stormwater Upgrades and Water Quality Improvements	Stormwater Fees			\$50,000	\$300,000		\$350,000		
14	North Nokomis (Bella Costa) Outfall WQ Project	Stormwater Upgrades and Water Quality Improvements	Stormwater Fees			\$200,000			\$200,000		
15	Circle Dr. Stormwater Improvements & Water Quality	Flood Protection, Stormwater Upgrades and Water Quality	Stormwater Fees					\$400,000	\$400,000		
		Storm	nwater Table 6 Totals:	\$1,350,000	\$1,330,000	\$600,000	\$1,050,000	\$400,000	\$4,230,000		

COMPREHENSIVE PLAN: CAPITAL IMPROVEMENT SCHEDULE FISCAL YEARS 2025 - 2029 Table 7A: Transportation - Roadway Improvements Project Fiscal Year Fiscal year Fiscal Year Fiscal Year Fiscal Year Five Year **Project Name Project Description Funding Source** 2025 2026 2027 2028 2029 Ranking Total Laurel Rd from Knights County Funds and Trail Rd to Jacaranda Blvd Widen to 4 lanes **Mobility Fees** \$0 1 (V/C 1.17) Collected in the City Intersection improvements at County Funds, Grant Pinebrook Rd and E. Venice Ave and Ridgewood Funds and Mobility \$0 2 Venice Ave (V/C 1.16) Ave intersections and Fees Collected in optimize signal timing the City Pinebrook Rd from Edmondson Rd to E. Traffic mitigation \$0 3 Venice Ave (V/C 1.14) Jacaranda Blvd from \$0 4 Laurel Rd to Border Rd Widen to 4 lanes (V/C 0.93) 1) Add 2nd SB LT lane and a shared EB THRU/RT lane; 2) Add 2nd WB LT lane and I-75 SB Ramps and Laurel 5 additional receiving SB Ś0 Rd intersection (V/C 2.86) lane(s); 3) Change cycle length from 110 to 120 seconds Laurel Rd From Pinebrook Widen to 6 lanes \$0 6 Rd to I-75 (V/C 1.3) County Funds and Lorraine Rd connection to Extension of Lorraine Rd to 7 **Mobility Fees** \$0 Knights Trail Rd connect with Knights Trail Rd Collected in the City

8	Knights Trail Rd and Laurel Rd (V/C 1.96)	1) Add a 3rd EB LT lane and add receiving NB lanes; 2) Convert existing EB RT lane to a thru/RT lane and remove cross striping on receiving lane(s); 3) Add 2nd SB LT lane and convert the SB thru lane to a shared thru/RT lane along with receiving lane(s); 4) Add a WB RT overlap; 5) Change side street phasing to protected + permitting LT; 6) Modify signal timing (cycle length 120 to 160 seconds)				\$0
9	Jacaranda Blvd and Border Rd (V/C 1.92)	1) Install traffic signal; 2) Restripe SB approach from shared LT/THRU lane and exclusive RT lane to exclusive LT and shared RT/THRU lane; 3) Construct an EB RT and LT lanes; 4) Construct a WB LT lane				\$0
10	Laurel Rd and Jacaranda Blvd (V/C 1.53)	1) Add EB RT lane and modify EB THRU/RT lane to THRU only; 2) Add WB LT lane and modify WB THRU/LT lane to THRU only; 3) Signalize				\$0
11	Laurel Rd from I-75 to Knights Trail Rd (V/C 1.38)	Widen to 6 lanes				\$0
12	Pinebrook Rd/Honore Ave and Laurel Rd intersection (V/C 1.4)	1) Add 5 section head to allow NB RT overlap phase; 2) Convert EB THRU/RT lane to THRU only and add EB RT lane; 3) Add 2nd NB LT, RT lanes; 4) Modify signal timing				\$0
13	I-75 NB Ramps and Laurel Rd (V/C 1.09)	1) Add a WB thru lane; 2) Modify signal timing				\$0
14	Knights Trail Rd from Laurel Rd to Rustic Rd (V/C 1.38)	Widen to 4 lanes				\$0

15	Pinebrook Rd and Edmondson Rd (V/C .99)	Optimize signal timing							\$0
16	Pinebrook Rd and Curry Ln (V/C .81)	Add WB LT lane and WB RT lane							\$0
17	Auburn Rd and E. Venice Ave (V/C .78)	Remove split phase for the NB/SB approaches							\$0
18	Edmondson Rd and Auburn Rd Intersection	Safety Study for alignment and capacity analysis for intersection turning movements; 1) Add stop signs to E and W approaches; 2) Add WB LT lane							\$0
19	Knights Trail Rd and Technology Dr	Signalize							\$0
20	Knights Trail Rd and Discovery Way	Signalize							\$0
21	US 41 Adaptive Traffic Signals-Upgrade signals	Increase capacity and reduce congestion of the intersection on Business and Bypass 41							\$0
22	Pinebrook Rd from E. Venice Ave to Center Rd	Widen to 4 lanes							\$0
23	Jacaranda Blvd from Border Rd to I-75	Associated intersection improvements							\$0
24	Knights Trail Rd and Gene Green Rd	1) Add a <u>NB RT lane;</u> 2) Signalization							\$0
25	Knights Trail Rd and Rustic Rd	Convert from 2-way stop control to all-way stop							\$0
	Tra	nsportation - Roadway Improvem	nents Table 7A Totals:	\$0	\$0	\$0	\$0	\$0	\$0

COMPREHENSIVE PLAN: CAPITAL IMPROVEMENT SCHEDULE FISCAL YEARS 2025 - 2029 Table 7B: Transportation - Bicycle/Pedestrian/Transit Improvements Project Fiscal Year Fiscal year Fiscal Year Fiscal Year Fiscal Year Five Year **Project Name Project Description Funding Source** Ranking 2025 2026 2027 2028 2029 Total ADA Improvements \$150,000 \$150,000 \$150,000 1 **ADA Improvements** One-Cent Sales Tax \$150,000 \$150,000 \$750,000 Sidewalks/Parks/Buildings Bike Facilities 2 **Bike Facilities Improvements** One-Cent Sales Tax \$25,000 \$25,000 \$25,000 \$25,000 \$25,000 \$125,000 Improvements Transportation, multimodal, 3 Tarpon Center Upgrades and sustainability Gas Tax, FDEP \$2,100,000 \$2,100,000 improvements Design, permit and Park Blvd South Pathway 4 Gas Tax \$450,000 \$450,000 construction Bayshore Sidewalk Design, permit and 5 \$450,000 \$450,000 Gas Tax Project construction Transportation - Bicycle/Pedestrian/Transit Improvements Table 7B Totals: \$3,175,000 \$175,000 \$175,000 \$175,000 \$175,000 \$3,875,000

COMPREHENSIVE PLAN: CAPITAL IMPROVEMENT SCHEDULE FISCAL YEARS 2025 - 2029 Table 8: Other Capital Projects Fiscal Year Project Fiscal Year Fiscal year Fiscal Year Fiscal Year Five Year **Project Name Project Description Funding Source** Ranking 2025 2026 2027 2028 2029 Total Beach Renourishment Flood and Storm Protection One-Cent Sales Tax \$250,000 \$300,000 \$300,000 \$300,000 \$300,000 \$1,450,000 1 2 Fire Station 2 Relocation Fire Station 2 Relocation \$22,250,000 \$1,470,256 \$1,470,256 \$1,470,256 \$1,470,256 \$28,131,024 One-Cent Sales Tax 3 Fire Station 2 Relocation Fire Station 2 Relocation Impact Fees \$750,000 4 City Hall Improvements Interior modifications One-Cent Sales Tax \$100,000 \$85,000 \$185,000 City Fleet Maintenance 5 Design and construction One-Cent Sales Tax \$525,000 \$4,550,000 \$272,142 \$272,142 \$272,142 \$5,891,426 Facility City Fleet Maintenance 6 Design and construction Impact Fees \$700,000 Facility Major replacements and 7 Fire Station 52 Upgrades One-Cent Sales Tax \$45,000 \$88,023 \$133,023 repairs Major replacements and 8 Fire Station 53 Upgrades One-Cent Sales Tax \$78,650 \$45,000 \$123,650 repairs Replacement of existing FS53 Generator 9 One-Cent Sales Tax \$200,000 \$200,000 Replacement generator Venice Community 10 Major replacement One-Cent Sales Tax \$90,000 \$113,868 \$340,000 \$543,868 Center \$24,010,000 \$7,300,797 \$2,512,398 \$2,242,398 \$2,042,398 \$36,657,991 Other Capital Projects Table 8 Totals:

	COMPREHENSIVE PLAN: CAPITAL IMPROVEMENT SCHEDULE FISCAL YEARS 2030 - 2034										
	Table 9: Long Range Capital Projects FY2030 - FY2034										
Project Ranking	Project Name	Project Description	Funding Source	Fiscal Year 2030	Fiscal year 2031	Fiscal Year 2032	Fiscal Year 2033	Fiscal Year 2034	Five Year Total		
	Transportation										
1	Venice Avenue Bridge (Reconstruction/ enhancement)	Study/evaluate options including expansion	N/A						\$0		
2	Edmondson/Border Roads - From Pinebrook Road to beginning of potential four lane section of Border Road (east of I-75)	Add two lanes	N/A						\$0		
			Potable Wat	er							
1	Construct Additional Supply Wells	Capacity Project	N/A						\$0		
		Long Range Capital P	rojects Table 9 Totals:	\$0	\$0	\$0	\$0	\$0	\$0		

Sarasota County Schools Five-Year Capital Improvement Plan Excerpt



Wellen Park HS—Under Construction

Chapter 4: Five-Year CIP Projects

Implementing the Goal

Introduction

An essential part of the District's incorporation of the CIP process is the involvement of all stakeholders – School Board members, superintendent, assistant superintendents, chiefs, executive directors, principals, instructional staff, support staff, students, parents, and community. Such a process empowers those responsible for the CIP implementation and establishes a shared understanding of project priorities.

The determination of which projects should be recommended for CIP funding is done by the Capital Projects Team, facilitated by the Planning Department and consisting of the Chief Operating Officer, Chiefs of Elementary, Middle and High Schools, Executive Directors, and Department Staff from Construction, Facilities, Finance, Information Technology, Safety & Security, Planning, and Materials Management.

Capital Planning Process

The Five-year CIP process seeks to establish planning priorities and budget for a five-year schedule — this year from the 2024/25 SY through the 2028/29 SY. Projects scheduled in the first year of the CIP (2024/25) are deemed the most important capital project priorities. Such projects are considered funded or programmed and generally these projects do not change. Projects in the second through fifth years are considered planned projects. As depicted below, years two though five are when project planning, scope development, construction design, and contractor hiring are being done in order to ensure projects are ready for groundbreaking in year one. Completing this capital planning process in years two through five ensures that changes to the project schedule occur during the program years in order to minimize the impact they have on the final adopted capital budget and maximize the effectiveness of the overall Five-Year Capital Program.

Project Underway

Hire Consultants

Principal Meetings (Minimally include Planning & Principal Meetings (Minimally include Planning & Principal Meetings (Minimally include Planning & Principal)

SAC (HOA)

Narrow Scope (Planning & Principal)

Narrow Scope (Planning & Principal)

Final Plans Seek Curriculum Input


Final Plans Seek Curriculum Input

Seek Curriculum Input

Seek Curriculum Input

Seek Curriculum Input

Figure 11: CIP Planning Process:



Sarasota County Schools 2024-25 Five-Year Capital Improvement Plan

2024/25 Five-Year Capital Program

The following 2024/25 Five-Year Capital Program is the result of this process. In order to help define the types of projects included with this five-year capital program, please note:

- Projects in the orange colored column are to be included in the 2024/25 fiscal year capital budget;
- This CIP budget is for planning purposes only, the final capital budget is adopted in the District's annual budget.

Table 5: 2024/25 Five-Year CIP Program

Revenues	2024-25 Tentative Budget	2025-26 Projected Budget	2026-27 Projected Budget	2027-28 Projected Budget	2028-29 Projected Budget
State and Local Revenues	\$228,848,205	\$222,058,225	\$231,808,589	\$241,973,730	\$252,623,591
Bond Proceeds	\$0	\$73,000,000	\$0	\$224,128,000	\$300,140,500
Beginning Fund Balance	\$80,671,705	\$72,000,205	\$61,401,123	\$109,661,583	\$152,742,443
Less Appropriations (Below)	\$237,519,705	\$305,657,308	\$183,548,129	\$423,020,870	\$587,701,661
Ending Fund Balance	\$72,000,205	\$61,401,123	\$109,661,583	\$152,742,443	\$117,804,873

Appropriations	5 year Forecast	2024-25 Tentative Budget	2025-26 Projected Budget	2026-27 Projected Budget	2027-28 Projected Budget	2028-29 Projected Budget
Capital Projects Existing	\$382,202,912	\$103,590,525	\$155,894,385	\$33,905,412	\$31,512,702	\$57,299,888
Charter School Capital Outlay 3279	\$112,352,016	\$10,518,138	\$18,310,894	\$18,710,394	\$31,512,702	\$33,299,888
Bay Haven Bldg #1 Renovations 4612	\$5,000,000	\$5,000,000	\$0	\$0	\$0	\$0
Glenallen Chillers 4503	\$1,500,000	\$1,500,000	\$0	\$0	\$0	\$0
Heron Creek Chillers 4502	\$3,000,000	\$3,000,000	\$0	\$0	\$0	\$0
Lakewood Ranch Elem K-5 4656	\$91,000,000	\$6,000,000	\$85,000,000	\$0	\$0	\$0
Land Purchases 5660	\$24,000,000	\$0	\$0	\$0	\$0	\$24,000,000
McIntosh Ag Building 3141	\$4,000,000	\$4,000,000	\$0	\$0	\$0	\$0
NPHS HVAC & Science Wing Refresh 4505	\$80,020,000	\$59,020,000	\$21,000,000	\$0	\$0	\$0
Oak Park Wing Renovations 3212	\$15,120,955	\$6,982,446	\$3,443,491	\$4,695,018	\$0	\$0
Sand Volleyball Courts 3229	\$2,120,000	\$800,000	\$1,320,000	\$0	\$0	\$0
Sarasota Middle Reroof 4535	\$21,389,841	\$1,389,841	\$15,000,000	\$5,000,000	\$0	\$0
STC - Phase 3 3393	\$16,000,000	\$0	\$10,500,000	\$5,500,000	\$0	\$0
TRIAD Building 29 Renovation 4624	\$400,000	\$400,000	\$0	\$0	\$0	\$0
Venice High Stadium Enhancements 3230	\$4,000,000	\$4,000,000	\$0	\$0	\$0	\$0
Weapons Detection System 4011	\$2,300,100	\$980,100	\$1,320,000	\$0	\$0	\$0
Capital Projects Future	\$594,217,247	\$0	\$0	\$2,120,000	\$235,003,333	\$357,093,914
Englewood Elementary Replace Bldg 4 & 5	\$20,620,000	\$0	\$0	\$2,120,000	\$9,500,000	\$9,000,000
Laurel Nokomis Roof	\$13,437,081	\$0	\$0	\$0	\$0	\$13,437,081
North Port Elementary School (Woodlands)	\$117,128,000	\$0	\$0	\$0	\$117,128,000	\$0
North Port High School (Woodlands)	\$300,140,500	\$0	\$0	\$0	\$0	\$300,140,500
Oak Park Reroof	\$11,750,666	\$0	\$0	\$0	\$1,375,333	\$10,375,333
Riverview High School Aquadome	\$14,641,000	\$0	\$0	\$0	\$0	\$14,641,000
STC/Polytech Campus Cafetorium w/2 Classrooms	\$9,500,000	\$0	\$0	\$0	\$0	\$9,500,000
Wellen Park K-8 School	\$107,000,000	\$0	\$0	\$0	\$107,000,000	\$0
Recurring Costs	\$280,139,616	\$46,045,326	\$60,797,385	\$59,211,042	\$60,298,402	\$53,787,462
Transfers To General Fund	\$207,564,821	\$39,845,945	\$41,929,719	\$41,929,719	\$41,929,719	\$41,929,719
Transfers to Debt Service	\$273,323,076	\$48,037,909	\$47,035,819	\$46,381,956	\$54,276,714	\$77,590,678
Grand Total	\$1,737,447,672	\$237,519,705	\$305,657,308	\$183,548,129	\$423,020,870	\$587,701,661

Sarasota County Schools

2024-25 Five-Year Capital Improvement Plan

Table 6: 2024 Planning Matrix

The Planning Matrix allows the District to objectively evaluate project priorities across all District owned properties

#	School	School Type	Signif Capacity Needs	Duration of Over- Capacity	Average Age of Relocatables	Projected 5- Year Core Status	Cost of Maint. Proj Pending	Utility Costs	Years' Capital Invest	Facility Condition Index	2024 Ranking
1	Garden ES	Elementary	5	5	5	0	25	6	8	20	74
2	Sarasota HS	High	3	0	2	0	25	4	0	20	54
3	Laurel Nokomis K-8	Other	2	3	5	0	20	4	6	12	52
4	Oak Park K-12	Special	1	0	4	0	25	4	2	16	52
5	Bay Haven ES	Elementary	2	0	0	0	25	4	0	20	51
6	Ashton ES	Elementary	5	5	4	9	10	8	6	0	47
7	Southside ES	Elementary	1	0	5	0	20	8	8	4	46
8	Gocio ES	Elementary	5	4	5	3	15	4	0	8	44
9	North Port HS	High	1	0	0	0	25	2	0	16	44
10	Tuttle ES	Elementary	1	2	5	0	20	4	8	4	44
11	Tatum Ridge ES	Elementary	3	0	5	9	10	4	8	4	43
12	Taylor Ranch ES	Elementary	5	4	2	6	10	6	6	4	43
13	Sarasota MS	Middle	1	0	5	0	20	4	8	4	42
14	Englewood ES	Elementary	1	0	0	0	25	4	2	8	40
15	Triad Alternative	Alternative	0	0	0	0	10	4	10	16	40
16	Lakeview ES	Elementary	4	4	2	6	5	10	8	0	39
17	Venice ES	Elementary	1	0	5	0	15	2	8	4	35
18	Heron Creek MS	Middle	1	0	5	0	15	2	6	4	33
19	Lamarque ES	Elementary	2	0	1	6	10	6	8	0	33
20	McIntosh MS	Middle	1	0	5	0	15	2	6	4	33
21	Suncoast Poly HS	High	1	0	5	6	10	2	8	0	32
22	Toledo Blade ES	Elementary	2	1	5	0	10	2	8	4	32
23	Venice HS	High	1	0	0	9	15	4	2	0	31
24	Woodland MS	Middle	0	0	0	0	15	0	8	8	31
25	Wilkinson ES	Elementary	0	0	0	0	10	6	8	4	28

Sarasota County Schools 2024-25 Five-Year Capital Improvement Plan

Table 6: 2024 Planning Matrix

#	School	School Type	Signif Capacity Needs	Duration of Over- Capacity	Average Age of Relocatables	Projected 5- Year Core Status	Cost of Maint. Proj Pending	Utility Costs	Past Five Years' Capital	Facility Condition Index	2024 Ranking
26	Brookside MS	Middle	0	0	0	0	15	2	8	0	25
27	Glenallen ES	Elementary	2	0	5	0	10	2	6	0	25
28	Alta Vista ES	Elementary	0	0	0	0	10	4	6	4	24
29	Cranberry ES	Elementary	2	0	0	3	5	6	8	0	24
30	Atwater ES	Elementary	0	0	0	0	10	0	8	4	22
31	Fruitville ES	Elementary	0	0	0	0	10	4	8	0	22
32	Emma E. Booker ES	Elementary	3	0	5	0	5	2	6	0	21
33	Phillippi Shores ES	Elementary	0	1	0	3	5	4	8	0	21
34	Venice MS	Middle	2	0	5	0	10	0	4	0	21
35	Booker HS	High	0	0	0	0	5	4	2	8	19
36	Booker MS	Middle	0	0	0	0	10	2	2	4	18
37	Brentwood ES	Elementary	0	0	0	0	10	6	0	0	16
38	Pine View 2-12	Other	0	0	0	0	5	6	0	4	15
39	STC-Main	STC	0	0	0	0	10	2	0	0	12
40	Gulf Gate ES	Elementary	0	0	0	0	5	0	6	0	11
41	Riverview HS	High	0	0	0	3	5	2	0	0	10
42	STC-North Port	STC	0	0	0	0	0	2	8	0	10
43	STC-Fire Academy	STC	0	0	0	0	0	0	0	0	0
	Weight		1	1	1	3	5	2	2	4	

Sarasota County Schools 2024-25 Five-Year Capital Improvement Plan

This Page Intentionally Left Blank